SINCE 1885 YOUR HOMETOWN PAPER

139th Year

Warren, Arkansas, Wednesday, November 22, 2023

No. 20



Official Press Release from the Warren Police Department:

On Monday, Nov. 13, the Warren Police Dept. arrested Baltazar Fabian, 42, of Warren, and charged him with aggravated assault, stemming from an incident that took place at Warren High School. Probable cause for the arrest was founded by Judge Laurie Bridewell, and Baltazar was processed and released on a \$25,000 bond with a court date pending.

AGFC, Bradley Co. build new boat ramp on Saline River

SPECIAL TO THE EAGLE

Anglers and boaters in south Arkansas now have convenient access to the Saline River just south of Warren thanks to the completion of an improved concrete boat ramp by Bradley County and the Arkansas Game and Fish Commission.

The project was approved by the Commission in June as one of many access upgrades for boaters using Marine Fuel Tax money. The project was estimated at \$250,000 and will allow access on the west side of the Saline River. Be-

fore its construction, boaters would have to drive to Ashely or Drew counties to access this portion of the river. The AGFC contracted a 14-foot wide concrete boat ramp to be poured and purchased riprap rock to stabilize the shoreline around the ramp. A Bradley County construction crew pushed the completed concrete slab ramp into the water and placed the riprap as part of their matching donation.

AGFC Fisheries Supervisor Tyler Thomsen said this stretch of the river provides excellent fishing for bream, bass and especially catfish in this portion of the state.

"The water can get pretty shallow in some stretches of the Saline in dry seasons, so adding this access gives anglers one more option to launch their boat in water that's difficult to reach during some parts of the year."

The ramp can be reached by heading east for 2.5 miles on Bradley County Road 339 from Arkansas State Highway 8 1.2 miles south of Sumpter.

Hermitage School Board reviews financials and enrollment

By JOANNA POOLE Eagle Correspondent

The Hermitage School Board met on November 13, 2023, for its regular monthly meeting and conducted a number of business items which included approval of the previous meeting's minutes and review of the school finances.

Superintendent LaDonna Spain updated the school board on the current financial report. A motion was made to approve and accept the report. The board then moved on to reports from Spain on topics of attendance, behavior, curriculum, state assessment data, and college career graduation readiness.

Elementary and high school principals Tara Gates and Misti McGhee then spoke to the board about attendance, behavior from students, and discipline incidents. Gates stated that the 2023/2024 school year for Hermitage Elementary started with an enrollment number of 188 students and is now at 191 students. The current enrollment number for Hermitage High School is 206 students.

Devin McDiarmid, director for Southeast Arkansas Community Based Education Center (SEACBEC) presented the school board with details about SEACBEC, including information about the five programs of study that are offered. Mc-Diarmid stated that students from Woodlawn, Hermitage, and Rison are now coming to the SEACBEC campus, and that the number of students enrolled from Hermitage has surpassed schools like Rison which has not happened in five or six years. SEACBEC also offers nine concurrent college credit

The school board heard reports on the America Rescue Plan Act, the Implementation of the School Safety Grant, and transportation updates.

The following items of business were acted upon by the board:

- Bid approval to replace twenty windows in the basketball gym
- Approval of the 2023-2025 Public Master Facilities Plan Resolution
- · Approval of new policies 3.28G and 8.22G which is the requirement for public schools to utilize the ADE's Technology Resources Policy
- · Approval of amended ASBA Policy 4.41 which is the Equal Education Opportunity.

The school board then went into an executive session.

The next meeting is set for 6 p.m., December 11, 2023, at the fire station.

SEARK CONCERT ASSOCIATION HOSTS SMALL VENUE CONCERT



Casey Penn and Pam Setzer perform "Thanksgiving Folk Music" for area students in preparation for the holidays. Students were delighted with the music, history, sing-along and fun instruments like the dulcimer, fiddle, spoons, and dancing doll instruments. Special thanks to Dale and Diane Newman for sponsoring all shows!

Warren Lumberjacks shaft the Bauxite Miners in playoff thriller

By Brandon Hogg **Eagle Correspondent**

Under the Friday night lights of Jim Hurley, Jr Stadium, fans witnessed a back and forth playoff grudge match as the Bauxite Miners clashed with the Warren Lumberjacks in a heart-stopping second-round matchup of the state playoffs on November 17, 2023. The game was a symphony of strategy, skill, and tenacity, leaving an indelible mark on the

season. The game began with anticipation as Warren's Allen Juarez showcased his powerful leg, delivering a touchback that set the Miners on their own 20-yard line. Despite an early promise, the Miners faced a challenging 3rd and long situation, leading to a punt with 10:55 left in the first

A game-changing moment un-

folded as the Lumberiacks capitalized on the botched punt. JD Tillman's 14-yard return turned into a touchdown, giving Warren an early 7-0 lead at the 10:44

Following another Juarez touchback, the Miners would take over on the 20. Warren's defense, which would prove to be the MVP of the night, held strong and forced another Miner punt with 9:58 left in the quarter.

Antonio Jordon would return the punt 30 yards, setting up great field position for the Jacks. On first and 10, Denton would hand the ball off to Trey Jackson for a quick 11 yard burst. On the very next play, Tremon Miller would take a reverse inside the Miner's 10 yard line, setting up what everyone thought would be another Lumberjack Score. Undeterred, the Miners front line held strong, forcing a fourth and

one situation from the two yard line. Antonio Jordan would line up in the Wild Jack formation and meet a host of Miner defenders at the two yard line, forcing a turnover on downs.

With 7:31 left in the quarter the Miners took over. Walk Duncan would scamper 11 yards for a quick first down, their first of the game. On the next play, Warren defensive standout Neo Harding would chase down the Miner QB for a sack, setting up a third and long situation. On third down, Harding would come up big again with the stop forcing another Bauxite punt with 5:25 remaining in the quarter.

After another impressive return by Jordan, the Jacks took over with great field position at the Miners' 37. On first and 10, Denton was blitzed by the Miners linebacker core for a nine yard loss. A Warren penalty would result in the Jacks facing third and 22. Denton would find a receiver for a 15 yard gain, but on fourth and seven, Denton's pass to Trey Jackson would find the Jacks just short of the line to gain, forcing a turnover on downs with 3:35 left in the quarter.

Bauxite quarterback, Wimberly would lead the Miners on their best drive of the game thus far with a quick first down on a quarterback keeper. The Lumberjack defense bowed up on the next few plays stuffing the Miners' run game and setting up another fourth down situation. The Miners would take a chance and go for it on fourth and short and make it, advancing the ball into Lumberjack territory. With less than a minute remaining in the quarter, Wimberly would connect on another fourth down situation that moved the Miners inside the Warren 30 as time expired in the



Photo courtesy of Robert Camp

Tremond Miller takes the second half kickoff to the house for a 73 yard touchdown.

first quarter with Warren leading

The second quarter saw a shift in momentum as Bauxite's QB Perry finished off an impressive drive, tying the game at 7-7 with a gritty three yard run. Both teams displayed resilience and determination in an evenly matched

See **JACKS** Page 2

Warren Bank and Trust Company

provides fast, easy, reliable service with loans to fit your needs.

Let Warren Bank make your dreams come true and see a loan officer today.









Passin' the Faith **Along**

By REV. JIM BALES Pastor - First Assembly of God Sponsored by Merchants & Planters Agency

FIGURING THE BOTTOM LINE

Several years ago a builder started work on a new house near where I grew up. What elegant plans he had! Why, this house would be the most unusual and creative in the neighborhood! Today it sits there unfinished, an eyesore to the community, a mute witness to the builder's lack of planning. He never figured the bottom line, the cost.

Jesus Christ warned us about this type of thing. He said: "Don't begin until you count the cost. For who would begin construction of a building without first getting estimates and then checking to see if he has enough money to pay the bills? Otherwise, he might complete only the foundation before running out of funds. And then how everyone would laugh! 'See that fellow there?' They would mock. 'He started that building and ran out of money before it was finished!" (Luke 14:28-30, Living Bible).

It is foolish to start something you can't finish. Like rebellion, rebellion against God. You'd better give consideration to the bottom line of your action. As Ayn Rand used to say, "Check your premises." Have you really thought through what you are about to do?

You're considering cheating on your mate. Have you figured the bottom line of your adultery?

You've thought about dropping away from the Lord and joining the world system. Have you counted the

Somebody has introduced you to drugs. You're thinking about going ahead and experimenting a little, nothing much, just a little. Have vou thought it through?

"Social drinking can't be too bad," you reason. "So many folks are doing it; perhaps I will too." Have you read the entire contract? How about the small print? And be sure to read very carefully the last line.

In figuring the bottom line, here's a rule you need to remember: Satan cares nothing about truth in packaging. He's not about to give you the straight pitch. He'll never tell you about the heartbreak of the divorce court, the sobbing children who wonder what happened to their home, the agony of the lonely room, the look of the wounded fawn in your mate's eyes. No, you'll never hear that side of it. Satan will tell you about free choice, about sexual freedom, about the need to be fulfilled and understood. He'll offer you the product but lie to you about the cost.And so you'll buy his merchandise and understand far, far too late that the cost of your pleasure was your death, physically and spiritually. Literal death!

That's the bottom line. You don't hear much about sin anymore. You hear a lot about praise, but not much about sin and that must suit Satan just fine. If people really knew and believed what it would cost them to sin, they would run to the altars and call upon God to make them holy and righteous! They would cry, "O Lord, cleanse me and make me pure!" They would see the purveyors of filth for what they really are, merchants of disease, peddlers of

decay, maitre d's of death.

You see, dear friends, holiness is not the negative commodity you have been led to believe. True holiness is positive. It means health. It means happiness, fulfillment, joy. It means delightful life, both here and in eternity, but a departure from holiness is sin. "And sin, when it is finished, bringeth for death" (James 1:15). Every time. To everybody. Including you. You can count on it.

So you're thinking about sinning and rebelling against God. No one has told you that you can't do that. All I'm telling you today is that you had better figure the bottom line. You had better count the cost.

You are facing a decision, Satan's offer looks very good to you. I don't doubt that; he is a super salesman. Before you sign the contract, make him explain something to you, make him tell you the whole cost. Make him read the small print in the contract and tell him to read you one line in particular, to read it very slowly... the bottom line. I sound like a multitude of voices to your spirit today. The other voices come from the valleys of hell and they croak out the warning to you: "Go figure... figure the bottom line...the bottom line...the bottom line..."

Arkansas History Minute

Dr. Kenneth Bridges



Thanksgiving is fast approaching. Last year, more than 54 million Americans traveled for the festivities. With Thanksgiving, in the midst of the rushing and the race to cook huge meals, people stop to give thanks for what they have. It is part of a long tradition that has spanned many generations.

One of the most well-known and one of the earliest Thanksgiving feasts was that of the Pilgrims at the Plymouth Colony on November 22, 1621. It had been a difficult year for the English settlers who had arrived in Massachusetts the previous November. The Wampanoag tribe, which controlled most of Massachusetts and Rhode Island, made offers of friendship to the Pilgrims, sharing their food as the colonists struggled through the winter and then taught them about farming in the completely new environment.

After a bountiful harvest that fall, the Pilgrims decided to organize a feast to give thanks to God for their good fortune. In the spirit of gratitude, the Wampanoags were invited to join them in what became a three-day feast. The meal was quite different than the usual fare seen on American tables today. Using what was available locally, they ate swans, seals, deer, fish, and lobsters.

Such celebrations to give thanks to God were not unusual among Europeans in general during that time period. By the

See **HISTORY** Page 4

JACKS

Continued from Page 1

Following consecutive procedure penalties on the Bauxite kick off team, Warren would take over at the 40 yard line. Bauxite would flex its defensive muscles on this drive, forcing a third and 12 with 8:40 left in the half. Denton would try to connect with Thomas but the pass was deflected, forcing Warren to punt.

Bauxite would take over at the 20 with 8:11 remaining in the half. The Miners would continue their ground game success, gaining a first down to open the drive. With 7:20 left in the half, the Miners were looking at third and two when Neo Harding made his presence known again – stopping the Miners' run game in the backfield, setting up a fourth down situation. On fourth down. Harding would again dominate the Bauxite offensive line and stop the Miners tailback in the backfield, forcing a turnover on

Warren would take over and begin their march towards the end zone. With 5:51 left in the half, facing fourth and three, Jackson would take the handoff and rumble six yards for a Lumberjack first down. Then, with 5:08 left, the ground game success continued as Miller broke a long run down inside the Bauxite 25 yard line. On the very next play, Jackson Denton would connect with Neondre Thomas for a 24 vard touchdown to give Warren a 14-7 lead with 4:49 left to play in the half.

The kickoff would be returned to the Miners 45 yard line where Bauxite would start their drive. Perry would find Wimberly for a quick nine yard strike, setting up a second and short. On the next play, Duncan found daylight and raced 39 yards to give Bauxite a first down at the Warren 13 yard Warren would hold the Miners on the next two plays, but Bauxite's Perry connected with Wimberly for a four yard touchdown pass, leveling the score at 14-14 with just over two minutes left in the half.

Warren hoped to get things in gear on the next drive, but the Bauxite defense would have nothing of it. After a couple of successful plays, the Jacks would fumble the ball near midfield with less than a minute left in the half.

With the Miners gaining the momentum, the Warren defense would come up big again. With Bauxite facing a third and eight from the Warren 37, Neo Harding and Cam Davis would lead the way with big play after big play, forcing a turnover on downs as time expired in the half. The halftime score stood deadlocked at 14-14, setting the stage for an intense second half filled with anticipation and strategic adjustments.

The third quarter opened with a burst of excitement as Warren's Trevon Miller returned the kickoff for a spectacular 73-yard touchdown. The successful extra point by Juarez put Warren ahead 21-14 with 11:47 remain-

After another Juarez touchback, the Miners would start their first drive of the third quarter at the 20 yard line. Warren's defense stood strong yet again, forcing a fourth and 28 punt by the Miners. With 10:52 left, the Jacks would take over at their own 40 yard line.

Trey Jackson would try to get things going for Warren with a few good runs to start the drive. However, the drive stalled and with 10:01 the Jacks faced a third and long situation. Denton would find Jackson on a short gain, but it wouldn't be enough for the first down and the Jacks would have to punt again.

Bauxite would take over and immediately begin marching the ball down the field. After two quick runs, Wimberly would find the sideline and get the Miners down to the Warren 14. With 8:06 left in the quarter Duncan would scamper inside the 10. On third and four, Perry would run a quarterback sneak to put the Miners in the end zone. Following the successful extra point, the

game was tied at 21-21. Warren found itself with good field position on their next drive. However, the Bauxite defense would not be deterred and Warren was forced to punt after three quick plays.

A booming punt by Irving Rivera pinned the Miners inside their two yard line. With 6:37 remaining in the third quarter, Bauxite would try to get out of the shadow of their end zone but they would not be successful. The Miners would be forced to punt and things looked to be in Warren's favor as Neondre Thomas returned the punt back inside the Miners 10 yard line, but a block in the back penalty would negate the long return.

With five minutes left in the quarter, the Warren offense looked to get things going. Faced with a third and 11 from the Bauxite 42, Trey Jackson would rumble nine yards setting up a fourth and two with 4:23 left. Jackson would get the call again and find the needed yards for a Lumberjack first down. An intentional grounding penalty would put the Jacks in a bind, forcing a third and 30. Tremon Miller would pick up eight yards on the ensuing play but the Jacks would be forced to punt again. Irving River, subbing for the injured Antonio Jordan, would showcase a strong leg again; this time pinning the Miners back inside their

one vard line.

The Miners would find themselves faced with a third and nine from the one. Perry found his receiver, Wimberly, for a 10 yard completion to keep the drive alive. Bauxite would run two more plays as time expired in the third quarter with the score tied

The fourth quarter began with the Miners facing a third and two from their own 19. Wimberly would fight hard for three yards for a Miners first down. Following a seven yard gain, Bauxite would be faced with another third down situation that saw Wimberly grind his way through the Warren defense for another first down. The Lumberjack defense would not budge this time as they force a third and long with 9:49 left in the game. Wimberly would try and connect on a deep pass only to have Warren defensive back Cam Burkes break up the pass forcing the Miners to punt with 8:30 left in the contest. In another example of fine special teams plays by both teams, the Bauxite punter would pin the Jacks inside their own 10 yard

With 90 yards between the ton would lead Warren on a drive to remember. Denton would start things off with a quick strike to Cam Davis for five yards. Trey Jackson would take the next handoff and rumble 13 yards for a first down. With Bauxite expecting Warren to stick with run game, Denton would surprise the Miners with a 51 yard bomb, connecting with Neondre Thomas to get the Jacks inside the 25 yard line. On the next play, Trey Jackson would race past the Miners' defense on his way to pay dirt. The touchdown run would give the Jacks a 28-21 lead with seven

minutes left in the game. Allen Juarez would kick anoth-

er touch back for Warren and the Miners would be forced to take over at their 20 yard line. The Lumberjack Defense proved to be the difference maker and continue its solid play. On fourth and one, with the season on the line for both teams, Wimberly would come up big for the Miners, gaining a first down to keep their season's hopes alive. With 5:50 left in the game, Wimberly would rush for 13 yards setting up a first down. On the next play, Wimberly would scramble only to find a host of Lumberjacks led by Cody Weatherspoon, resulting in a seven yard loss on the play. On the next play, defensive superstar Neo Harding would sack the Bauxite QB setting up a fourth and long. Bauxite would come up big on the fourth down as Perry would find his man, Duncan, for a long first down pass play. That set up the Miners with a first down just inside midfield with only 3:29 left in the game. Warren would flex its defensive muscles again as JD Tillman would drop Perry with a quarterback sack of his own. Following a Miners holding penalty, Bauxite and 29 hole. Once again, the pesky Bauxite quarterback would come up with the big play as he escaped the Warren pass rush and raced down the field for a 30 yard gain. However on the very next play, Warren would seal another playoff victory as Neondre Thomas would intercept Perry!

Warren controlled the clock in the final minutes, securing a hard-fought playoff victory and advancing to the quarterfinals.



Photo courtesy of Robert Camp Neon'dre Thomas splits a pair of Bauxite defenders to grab a Jackson Denton pass for a touchdown.

On the night, Warren would hold Bauxite to 299 total yards. Save for two long plays the Warren defense did a fantastic job keeping the Bauxite running game in check. Special teams was a standout for the Jacks with multiple deep punts, touchbacks on every kick off, and two special teams touchdowns.

The Warren offense was led by Jackson Denton and Neondre Thomas. Denton was 8 of 13 passing for 120 yards and a score. Thomas caught six balls for 86 yards and a touchdown.

The Warren Faithful will have at least one more Friday night at home as the Ozark Hillbillies will make the long trip from Northwest Arkansas next week. The Jacks are one step closer to their goal of playing the final game of the year in War Memorial. Come out next Friday, November 24, and cheer on the Jacks to Victory!

The City of Warren is currently accepting applications for a part time thrower for our sanitation department. Applications may be obtained at 104 N. Myrtle Warren, AR 71671 until position is filled.

The City of Warren is an equal opportunity employer.

Eagle Democrat The City of Warren is currently accepting

101 South Martin Street Warren, Arkansas 71671 870-226-5831

> editor@theeagledemocrat.com bookkeeper@theeagledemocrat.com (USPS) 163-720

Subscription: In 716 zip, \$37 for 12 months - \$20 for 6 months Out of 716 zip, \$54 for 12 months - \$30 for 6 months Senior in 716 zip, \$35 for 12 months - \$19 for 6 months PERIODICALS POSTAGE PAID at

> Warren, Arkansas 71671-2780 POSTMASTER: Send address changes to 101 S Martin Street, Warren, AR 71671-2780

All information contained in this newspaper is copyrighted and

may not be reproduced without the publisher's consent.

Ashley Hogg Publisher

Jeff McDonald Managing Editor

Andrea Mann Office Manager

Theresa Perrigen Advertising

JOB OPPORTUNITY IN SOUTHEAST ARKANSAS. Delta Family Center, a psychiatric residential treatment center

for adolescents, is looking for qualified individuals to work as a

MENTAL HEALTH THERAPIST RN OR LPN **BEHAVIOR COACH**

Oualifications: Must be 21 years of age, pass state police and child maltreatment background checks, and possess a high school diploma or equivalent.

Applications may be obtained at:
815 East St. Louis St. • 870-853-4224 • Hamburg, AR
Equal opportunity employer.

JOB OPENING

applications for a Full-time and Part-time Patrolmen for the Warren Police Department.

(Certified preferred) Applicants must be able to pass an extensive background investigation. Applications may be obtained at the Warren Police Department,

200 Alabama Street, Warren, AR 71671, or by calling (870) 226-3703.

The City of Warren is an equal opportunity employer.

Warren Water & Sewer

An equal opportunity Employer Is accepting applications for a full-time

Laborer/Operator Position Position will require work in water and wastewater

Reading Meters • Repairing Leaks • Maintenance of system upkeep
 Seeking someone dependable, highly motivated, and able to work well independently with others • Heavy equipment experience preferred
 Must have valid driver's license and able to pass background check

Good benefit package Apply in person at 106 N Myrtle St, Warren, AR 71671 Position will be open until filled






To apply, please email your resume along with writing samples to Ashley Hogg at publisher@monticellonews.net

Obituaries

Robert Ira Carter

Robert Ira Carter of Houston, Texas died November 6, 2023. Robert was born in the Emmaus Community of Cleveland County, on July 18, 1935. Robert was the second child born to Alvin M. and Nettie Raye Stevenson Carter.

Robert was the Valedictorian of the New Edinburg class of 1953. He graduated in three



magyears na cum laude from A &M College (now the University of Arkansas at Monticello) with a bachelor's degree in accounting.

He then earned his master's degree in religious education from Southwestern Baptist Theological Seminary in Fort Worth, Texas.

After 11 years in the ministry, he went to work for an oilfield products division of Dresser Industries, which was later purchased by Halliburton. During his career in the oil industry, he lived and worked for two years in Singapore and three years in Tehran, Iran. He also worked in several countries around the globe, including Azerbaijan, Indonesia, and Canada. He retired as Controller of the Oil Fields Products Division of Halliburton, Eastern Hemisphere.

He was a beloved member of his family and will be great-

ly missed by his sister Audrey (Billy) Hairston, of Warren, and brother Dale (Jimmie) Carter of Little Rock. He was also an uncle to four nephews and two nieces: Roger (Robin) Hairston, John (Story) Hairston, Greg Carter, Allyson (Roy) Peterson, Missy Carter and Scott Carter. He had 4 great nieces, 4 great nephews, 3 great-great nephews, and 2 great-great nieces.

He was preceded in death by his brother, Bruce, and sisterin-law Carole Carter.

Funeral was November 18, at 11 a.m. at Frazer's Funeral Home. Burial was in Emmaus Cemetery by Frazer's. (Paid obituary)

Noma Gates Kitchens

Noma Gates Kitchens, 96, of Banks, went to her Heavenly home on Tuesday, October 17, 2023. Noma was born in Gravel

Ridge, on Au-

gust 8, 1927,

to Willie Ted

Mable Dona

Dailey Gates.

preceded in

and

was

Gates

She



death by her husband of thirty-nine years, Charles Lamar Kitchens, Sr; her son, Charles (Butch) Lamar Kitchens, Jr; her great, great grandson, Oliver Graham Yates; her parents; and eight brothers and sisters: Willie Gates, Marie Gates Osborne, Jimmy Gates, Alva Gates, Bernice Gates Adams, Ethel Gates Johnson, and Evelyn Gates McMurry. S

She is survived by her daughter, Betty Dunn (Jack). Her surviving grandchildren and their spouses are: Jim Kitchens (Angela), Chad Kitchens (Heather), Jaclyn Fagg (Keith), and Jocelyn Dunn. She is also survived by seven great grandchildren and one great, great grandson.

Noma and her husband, Lamar Kitchens, moved to Houston, Texas soon after they married. She retired from Motion Industries where she held the position of Buyer and Inventory Control. After retiring, she and her husband returned to Banks to enjoy the life of ranching. Following her husband's death, Noma continued growing her herd of cattle and taking care of the farm for twelve years before retiring once again. She was a strong, independent woman who said there was never anything she didn't think she could do. Noma was loved and adored by her family, and she will be greatly missed.

Graveside services were held at 1:00 p.m. Friday, October 22,2023, at Shady Grove Cemetery in Jersey, with Bro. Wayman Mann officiating. Burial was in Shady Grove Cemetery by Frazer's Funeral Home. Pallbearers were Jim Kitchens, Chad Kitchens, Tyler Kitchens, Cody Kitchens, Chase Yates, and Keith Fagg. (Paid obituary)

Jerry Wayne Mann

Jerry Wayne Mann of Hermitage, passed away on Nov. 1, 2023, in Benton. He was born in



He proceeded in death by sis-Joyce ters,

Lillie

Mann.

Hermitage on

May 16, 1941,

to Oscar and

Belle

was

Cantrell, Peggy Mann, and a brother, Billy Mack Mann. He is survived by a sister, Belinda Orton.

He was a farmer, carpenter, and millwright. He was a lifelong resident of Hermitage. His hobby was playing his guitar and participating in the church

band. He loved his family, church members, friends, Elvis Presley, Waylon Jennings, and living in Hermitage.

He is survived by four children, Greg (Paige) Mann, David (Karen) Mann, Stacey (Lakendal) Mann, Michael (Amanda) Mann; grandchildren, Jessica and Cody Archer, Alec and Ashley Mann, Ryan and Taylor James, Rachel Mann, Eli

Mann, Nic and Sara Mann, Ashleigh Mann, Connor Mann; great-grandchildren, Greyson, Keaton, Knox, Oakley, Avagail, and Lily. There will be a celebration of his life on November 26, 2023, at 1:30 p.m. at Union Hill Baptist Church in Hermitage.

In lieu of flowers, please make any donations to the Union Hill Baptist Church general fund.

(Paid obituary)

OBITUARY POLICY

The Eagle Democrat publishes obituaries edited to The Eagle's format, up to 50 words, free of charge. All words over the 50 word limit will be charged at a rate of 34 cents per word. Obituaries that are requested to be published "exactly as the furnished copy" will be charged 30 cents per word for the entire obituary. No form of "thank you" will be published within the obituary. No exceptions. The cost to publish a picture with the obituary is \$10. The deadline to submit an obituary is noon on Monday.



The City of Warren is currently accepting applications for a full-time Dispatcher for the Warren Police Department. Applications may be obtained at the police department, 200 Alabama Street until position is filled.

The City of Warren is an equal opportunity employer.

Warren School District

Job Opening

The Warren School District is searching for a Bilingual

Paraprofessional to work closely with assigned students.

Qualifications for this position are as follows:

Associate Degree or 60 college credit hours, must pass the

Paraprofessional Praxis, and if hired, complete a background check

\$38.25 and Child Maltreatment Check \$11.00, Total Cost \$49.25.

The City of Warren seeks qualified for the following positions. We will take applications until the position is filled.

> **Executive Secretary for Planning and Development Building Codes and Sanitation Department.**

Applications may be obtained at the municipal building in the mayor's office, 104 North Myrtle, Warren, AR 71671. If you have any questions contact Teresa Sandine.

STATEWIDE CLASSIFIEDS

Call Neil McConnell at (501) 374-1500 to place your ad here!

HELP WANTED



Jefferson Comprehensive Care System, Inc.

IMMEDIATE OPENING: REGISTERED DENTAL ASSISTANTS Pine Bluff

Responsible for assisting dentist, set-up equipment, prepare patient for treatment. Successful completion of an approved Dental Program. State Licensure and/or registered dental ssistant certification. A minimum of on year experience as a registered dental assistant. Computer skills required. Knowledge of EHR a plus. Must be willing to travel. M-S, hours vary. EOE.

SIGNING BONUS/ \$1,000

for applications, www.jccsi.org Jefferson Comprehensive Care Systems, Inc. 1101 Tennessee Street Pine Bluff, AR 71601

SERVICES

TOP CA\$H PAID FOR OLD **GUITARS! 1920-1980** Gibson, Martin, Fender, Gretsch. Epiphone, Guild. Mosrite. Rickenbacker, Prairie State, D'Angelico, Stromberg. And D'Angelico, Stromberg. And Gibson Mandolins / Banjos. 866-461-0925

PAYING TOP CA\$H FOR MEN'S SPORT WATCHES! Rolex, Breitling, Omega, Patek Philippe, Heuer, Daytona, GMT, Submariner and Speedmaster. Call 888-690-2346

NEW AUTHORS WANTED! Page Publishing will help you self-publish your own book. FREE author submission kit! Limited offer! Why wait? Call now: 866-699-1978

BATH & SHOWER UPDATES in as little as ONE DAY! Affordable prices - No payments for 18 months! Lifetime warranty & professional installs. Senior & Military Discounts Call: 877-631-0120 available.

LOW COST **HEALTH** INSURANCE. Government subsidies available for families earning \$111,000 or less a year. See if you qualify. Call for your free quote! 1-866-766-6047 MEDICARE PLANS HAVE | HughesNet Satellite Internet -CHANGED!!! Make sure your plan will meets your needs in 2024. Our licensed agents can review the changes, address your needs and make sure you aren't overpaying! For a free quote, Call now! 1-888-927-

INJURED IN AN ACCIDENT? Don't Accept the insurance company's first offer. Many injured parties are entitled to cash settlements in the \$10,000's. Get a free evaluation to see what your case is really worth. 100% Free Evaluation. Call Now: 1-855-436-4676

AGING ROOF? **NEW HOMEOWNER? STORM** DAMAGE? You need a local expert provider that proudly stands behind their work Fast, free estimate. Financing available. Call 1-866-766-6046

WATER DAMAGE CLEANUP & RESTORATION: A small amount of water can lead to major damage and mold in your home. If you have water damage to your home, call for a free estimate for complete repairs to protect your family and your home's value! Call 24/7: 1-877-593-7772

DIRECTV. New 2-Year Price Guarantee. The most live MLB games this season, 200+ channels and over 45,000 ondemand titles. \$84.99/mo for 24 months with CHOICE Package. Some restrictions apply. Call DIRECTV 1-855-400-3297

Applying for Social Security Disability or Appealing a Denied Claim? Call Bill Gordon & Assoc. Our case managers simplify the process & work hard to help with your case. Call 1-888-510-3017 FREE Consultation. Local Attorneys Nationwide Mail: 2420 N St NW. Washington DC. Office: Broward Co. FL (TX/NM Bar.)

FREE high speed internet for those that qualify. Government program for recipients of select programs incl. Medicaid, SNAP, Assistance, WIC, Housing Veterans Benefits, Lifeline, Tribal. 15 GB internet service. Bonus offer: Android tablet FREE with onetime \$20 copay. Free shipping & handling. Call Maxsip Telecom today! 1-888-860-0146

EarthLink Fiber Choose Internet for speeds up to 5 Gigs, no data caps, no throttling. Prices starting at \$54.95. Plus, a \$100 gift card when you make the switch. Call 1-844-211-6606 Get More Data FREE Off-Peak Data. FAST download speeds. WiFi built in! FREE Standard Installation for lease customers! Limited Time, Call 1-844-717-

FOR SALE


PRIVATE CLUB paperwork for sale. Corporation and document allows you to apply to sell beer, wine, mixed drinks even in a dry county in Arkansas. No taxes nor fines owed. References available. 870-413-0646.

LAND



HOME/CAMP SITE POTENTIAL! Bid sale date: Thurs, Dec 7, 2023 @ 10am Diverse range of timber types including merchantable natural pine, hardwood creek bottoms, and young planted pine! Some tracts have frontage to public oads where some utilities available. Will accept bid on each individual tract OR for any combination of the 7 tracts. More detailed info on website below. AND/OR contact us for more details now!

UCNeeleyForestry.com • 870-836-5981



BRADLEY COUNTY, ARKANSAS Bid sale date: Thurs, Dec 7, 2023 @ 10am This tract was planted with loblolly pine about 2006 The tract has public road frontage on Arkansas State Highway 160 and Bradley County Road 39. More detailed info on website below. AND/OR contact us

for more details now! UCNeeleyForestry.com • 870-836-5981 Country Real Estate





HAVE A HAPPY

Editorial

Arkansas House Report

Jeff Wardlaw Ark. State Representative



Senate Week in Review from Ben Gilmore Senator

inately a duty of local governments, and the overwhelming majority of police officers in Arkansas work for cities and coun-

However, state government does have 1,299 employees in the Department of Public Safety. There are 897 people working for the State Police. The Division of Emergency Management has 88 employees.

The state Crime Lab has a staff of 140, the Commission on Law Enforcement Standards and Training has 38 employees and the Arkansas Crime Information Center has 43 employees.

There are 93 employees whose work is shared by the other divisions. Their duties are administrative, for example, they work in information technology, human resources and writing grant applications.

The Crime Information Center (ACIC) is one of the most important agencies in law enforcement, although many people are unfamiliar with it.

Its primary duty is to operate a massive data system for 250 law enforcement agencies in Arkansas. When local officers take the fingerprints of a criminal suspect, they look for a match in a massive data base with prints submitted by the FBI, the National Crime Information Center and the other 49 states. ACIC is responsible for the entry of all Arkansas criminal files to the national system.

The files contain much more than fingerprints. They have lists of stolen vehicles and metals of value for resale or recycling. They have logbooks of the sales of ephedrine and pseudoephedrine, which are essential

drugs.

Criminal history records include pardons by the governor, orders to seal, mental health commitments and juvenile records. The records include results of background checks that are used for handgun permits, and certain records of domestic violence.

ACIC manages the sex offender registry. The names are submitted by local, state and federal law enforcement agencies. However, ACIC is responsible for documentation, record retention and tracking of registered sex offenders.

Some of the hardware used at ACIC is almost 14 years old and in need of replacement. The agency is working with the Division of Information Systems to upgrade its technology.

The database of people's criminal histories is available to local law enforcement officers, but not to the public because it is exempt from the open records

ingredients for making illegal requirements in the Arkansas Freedom of Information Act. However, sex offender information is public.

Also, ACIC compiles crime statistics that are available to the public. For example, every month in Arkansas between 500 and 700 guns are reported stolen. The cumulative impact of that number may surprise people - at the end of 2022, more than 58,000 guns had been reported stolen in Arkansas.

For comparison, at the end of 2022 there were a total of 11,821 motor vehicles and 308 boats reported stolen in Arkansas.

One file maintained by ACIC is of extreme value to law enforcement. It's the file of 263 people who are not only prone to violence, but specifically prone to violence against police officers.

The legislature created ACIC in 1971 and has updated its authority, and many times since then has modernized its equipment and technology.

While the convenience of department stores and online shopping is undeniable, we'd like to take this time to encourage you to incorporate shopping locally this holiday season.

Saturday, November 25, 2023, is Small Business Saturday – a day to celebrate and support small businesses and all they do for their

Small businesses are the lifeblood of our communities, and by choosing to support them, we can make a significant positive impact on our state's economy, as well as create a more vibrant and diverse

A small business in Arkansas is defined as those with less than 500 employees. There are more than 264,000 small businesses in Arkansas. Small businesses make up the majority of businesses in the state. More than 47 percent of all Arkansas employees work for a

When you shop at small businesses, your dollars stay within the local economy. These businesses often reinvest in the community, helping to create jobs and contribute to the overall economic well-being of your area. In fact, studies show that 68 cents of every dollar spent at a small business stays in the community. In addition, every dollar spent at a small business creates an additional 48 cents in local business activity as a result of employees and local businesses purchasing local goods and services.

Small businesses are often family-owned or operated by your neighbors, friends, and fellow community members. By shopping at these local establishments, you not only support their livelihoods but also create a stronger sense of unity and connection within your town or city. They also offer a treasure trove of one-of-a-kind products that you won't find in larger stores.

Your small purchase this holiday season can make a big difference.

HISTORY

Continued from Page 2

time of the famous 1621 Thanksgiving at the Plymouth Colony, other feasts to give thanks had occurred already in other parts of the nation. In 1565, Spanish conquistadores led by Pedro Menendez de Avile at the settlement of St. Augustine, Florida, held a special Roman Catholic mass and later a feast to give thanks to God for their safe arrival. They invited members of the local Timucua tribe to join them. In 1598, more than 500 Spanish colonists led by Don Juan de Onate arrived at San Elizario, near modern-day El Paso, and had a special day to give thanks for their own good fortune. On December 4, 1619, English settlers arriving in eastern Virginia at Berkeley Hundred had a feast to give thanks to God for their safe passage. However, regular Thanksgiving observances did not continue in these areas. Though each community claims to be the site of the first Thanksgiving, the modern holiday stems from the tradition that began at Plym-

The Plymouth colonists and the tribes did not repeat the occasion in 1622. In 1623, after a difficult year of droughts that threatened the crops, late rains rescued the harvest. As it proved to be much more bountiful than expected, the colonists again had a celebration to give thanks that November. Tragically, relations with the Wampanoag tribe deteriorated in the ensuing decades with the initial gestures of friendship forgotten and the tribe shattered by war. Nevertheless, New England residents would continue to have periodic Thanksgiving observances in the years afterward, often organized by the local churches.

In spite of a few instances of Thanksgiving observances in the South, it did not catch on as an annual observance as it did in New England. The tradition, however, spread northward into the British colonies in Canada, where observances remained mostly local until the late 1800s. It was established as an official national holiday in Canada in 1957, and because of Canada's shorter growing season, on the second Monday in October.

New York became the first state to declare Thanksgiving a holiday, starting in 1817. Efforts were made to make it a national holiday in the 1820s, led by noted writer and educator Sarah Josepha Hale of New Hampshire. Up until the Civil War, the date of Thanksgiving was left to the states and made more of a local observance. Dates for Thanksgiving ranged from early October through the end of December. In 1863, Secretary of State William H. Seward convinced President Abraham Lincoln to make it a national holiday on the last Thursday in November. Lincoln announced the holiday as a day to give thanks to God for the blessings the nation had and added that all Americans should remember the widows and orphans the war created. In 1941, the holiday officially became the fourth Thursday in November from that point onward. President Harry Truman started the tradition of pardoning one turkey for Thanksgiving in 1947.

Other nations have also adopted Thanksgiving, inspired by the American example. Liberia, which was founded by former American slaves, marks Thanksgiving as the first Thursday in November, dating back to 1821. Brazil made the fourth Thursday in November its Thanksgiving holiday in 1966 after their ambassador to the United States saw the American holiday firsthand. In honor of the Pilgrims, who had come to The Netherlands before embarking on their voyage to Plymouth, many churches have Thanksgiving celebrations in that same spirit of thanks.

Turkey sales topped \$1.1 billion in 2022. Many churches and communities still continue with the initial spirit of Thanksgiving by reaching out to the poor and homeless with food drives and community Thanksgiving meals prepared and served by volunteers. Though the coronavirus pandemic may dampen many travel plans and gatherings out of precautions for public health, millions of Americans, wherever they are, will still pause to consider what they are thankful

MUNICIPAL BUILDING WILL BE CLOSED

The Municipal Building will be closed November 23 & 24, 2023 in observance of Thanksgiving.

There will be garbage pickup on both days.

JOHN BOOZMAN

November is National Adoption Month, which is appropriate as we prepare our homes to welcome friends and family we each hold dear. Likewise, we are thankful for those who open their hearts and homes to provide a safe and loving environment for children to find happiness and build a successful

In Arkansas, nearly 300 children are waiting for a forever home. Although this presents a great challenge, we are fortunate to have the leadership of individuals and organizations across the state dedicated to ensuring positive outcomes for these youth.

Arkansas True Vision Children's Homes is one Natural State advocate doing tremendous work in its mission of caring for kids in emergencies and long-term foster care. In addition, the organization has assisted with 60 adoptions since 2015.

True Vision operates three facilities across the state to address a variety of critical needs children face in the foster care system. The non-profit helps up to 50 kids each day with emergency shelter services, a longterm residential care facility and a neighborhood-like program that focuses on sibling groups. It is also a licensed service provider for the Arkansas Department of Children and Family Services.

As a member of the Congressional Coalition on Adoption, I was pleased to support a U.S. Senate-passed resolution recognizing November as National Adoption Month and November 18, 2023 as National Adop-

tion Day. It's important to recognize the people in Arkansas and all across the country who put love into action and make a positive impact on the wellbeing of children. So, I was especially pleased that Arkansas True Vision Children's Homes was recently recognized by the Congressional Coalition on Adoption Institute (CCAI) as a 2023 Angel in Adoption.

Since 2001, CCAI has played a vital role in eliminating barriers standing between orphaned and foster children becoming part of a loving family. Through its signature public awareness program, Angels in Adoption, CCAI annually recognizes outstanding individuals, families and organizations that have made extraordinary contributions to adoption and child wel-

It is also great to see the work leaders in the public and private sectors are doing to ensure children have the support they need and developing plans to make it easier for Arkansans to help. Governor Sarah Huckabee Sanders is leading a new approach to help children in foster care. The Arkansas Strategic Plan for Foster Care Placement is bringing together the expertise of government, non-profit and faith-based organizations to improve the foster care system.

The working group established by this initiative has already made recommendations to help reduce barriers to assistance including enhanced family support for court proceedings and increased foster parent recruitment.

We are blessed to have Arkansans who are setting an amazing example to create a bright future for Natural State children. As we join family and friends around the Thanksgiving table, let us consider the call to serve the children around our state and across the nation in need of a forever homes.

Check out our Website:

www.theeagledemocrat.com







BCMC Rural Health Clinic

Congratulations to BCMC's

Employee of the Month for November, Christie Avery Jones!



Walk-ins accepted! Telemedicine now available!

304 E. Central St.

Warren, AR 71671

(Left to Right) BCMC CEO/CFO Leslie Huitt presents Christie Avery Jones with Employee of the Month Award

Christie is a very hard worker. Since the manager has been out, she has really gone above and beyond to help me keep this department running. Christie does whatever you ask even if she's tired and has other things to do. Christie will work other shifts to keep the department covered. She put her own needs on hold so that she could be a helping hand for me when others would not step up. She deserves more than I can give. I have watched this person step up and go above and beyond in the manager's lengthy absence. She has soaked everything in like a sponge and is doing an amazing job in her department. She works very hard to ensure things run as smoothly and properly as they would if her manager were there. She has maintained a positive attitude the whole time and hasn't missed a beat. She has been a wonderful leader during this time!

Where Family Healthcare Matters Accepting New Patients 870-226-8636

CLASSIFIEDS

DOZER, TRACK HOE & BACKHOE Warren Cemetery. Contact Sarah at 573-579-**WORK - Hauling Gravel, Top Soil and** Sand, Clearing, Grubbings, Ponds, Pads, Driveways, Yard Leveling, Drain- LOOKING TO BUY: Lightweight weed age, Chicken House Pads. Contact Tracy Rawls, 870-226-7034 or 870-820-1013. TFN

FOR SALE: Hog traps. 4ft x 4ft x 8ft, made out of 3/4 tubing and cattle panels. Heavy duty. Call Mark at 870-4095 \$700.00 4f 11/29

FOR SALE: Lifetime BBQ Grill Charcoal FOR SALE: Basketball goal with new net Burner 28 inches long, 1/4 inches thick, twofoot pipe. Three shelves on wheels with temperature gauge. Call Mark 870-820-4095. 4f 11/29

FOR SALE: Lifetime BBQ Grill. Wood burning smoker, two shelves, 28 inches long, 1/4 inches thick, two-foot pipe with temperature gauge. Call Mark 870-820-4095. 4f 11/29

FOR SALE: Five cemetery lots, \$200 each at Call 870-820-1720 4f 11/29

4514. 4f 11/29

eater for small lady to handle. Call 870-226-6324. Leave a message for Linda. 4f 11/29

FOR SALE: 250 gallon propane tank with 75 percent gas inside. Call 870-952-0547. 4f

FOR SALE: Fresh country eggs, \$2.50 a dozen. Call 870-820-7752. 4f 11/29

and ball. Good condition. \$40. call 870-226-6324. Ask for Linda. 4f 11/29

FOR SALE: Xbox Series S with 35 games. Asking for \$300 or best offer. Call Kevin Curry at 870-466-8248. 4f 11/29

FOR SALE: Hustler portable generator HIG 2200 model. 1,800 running watts and 2,200 starting watts. Used once. Asking price \$750.

DELICIOIUS FOOD GREAT PRICES

870-466-4526

FOR SALE: Royal Blue- Wooden 6 ft tall Fort Bed with ladder and slide and a new twin mattress. Under bed can be fort for play area or storage or add another mattress for a floor level bed. Really cool kid's bed with flags and windowed flaps, \$300 call 870-952-0048 to view. 4f 11/29

FOR SALE: Antique, sturdy, ornate, 6 legged Jamestown table. Walnut dark-wood finish, solid wood. Use as is or refinish to your liking ! Good condition \$200 call 870-952-0084 to view. 4f 11/29

FOR SALE: Antique Mirrored Chifferobe, curved legs, solid wood. Excellent condition. Beautiful piece of history. \$300 Firm call 870-952-0048 to view. 4f 11/29

RUMMAGE SALE: Big Bang (Bolsa) Sale November 11th, 7AM til...At The Market Place in Monticello. Come Early \$5 GRO bag 1f 11/11

NOTE TO ANTIQUE LOVERS: Have for sale a Kincaid Throw in Very good condition \$50. Can be seen at the Outside Booth at the Marketplace. Saturday November 11. Booth next to loading entrance. 1f 11/11

HIRING

HIRING: The Warren School District is seek- • Bilingual Paraprofessional ing qualified, experienced applicants for the • Physical Therapist following positions for the 2023-2024 school • Technology Technician year:

Licensed:

- District Dyslexia Coordinator
- High School Science Instructor Classified:
- WHS ISS Facilitator

"Food that feeds the Soul"

Country Fried Steak, Big Bone Buffalo, Meatloaf, Taco Salad, Fried

A&B Foundation

Repair, LLC

Call us for your house

leveling needs. We do pilings,

wood/slab raising, sills, joist

replaced, rotten floors

replaced, etc.

(870) 740-8281 (870) 820-0207

Mike Nichols

AUCTIONS

urn., glassware, tools & lots more. We take con

signments anvitime. We also do Estate Auctions. Fo ates & details, visit our website. Now Buying Gold

& Silver coins & jewelry, antiques & collectables etc. **10-2 Tues.-Fri.** inside Mike Nichols Auctions 215 South Main St. Also selling new & used furn, an

www.mikenicholsauctions.com

501-590-6771 or 501-590-9755 AALB#2172

Sandine's

Body & Glass

Shop

•Body Work • Windshield Replacement

& Repair

503 S. Martin, Warren

870-226-2281

Warren Motor

Supply

309-B Smith Rd.

Warren, AR 71671

870-226-5833

Bumper to Bumper

Auto Parts Specialists

For all your auto needs!

Barton &

Roper, PLLC

Attorneys at Law

305 North Myrtle St.

Warren, Ark. 71671

870-466-4214

WARREN

ANIMAL CLINIC

1505 S. Main St., Warren, AR

870-226-6447

Whit Barton

Ricky Roper

Ben Barton

tiques & collectables, 501-590-9755.

- Bus Drivers (District)
- Food Service

An appropriate Arkansas teacing license is required. Positions open until filled. Qualified, interested licensed applicants should go to our website to apply, warrensd.org/24021_1

BUSINESS DIRECTORY

SENIOR CITIZEN 10% DISCOUNT EVERY WEDNESDAY

Country Fried Steak, Big Bone Buffalo, Meatloaf, Taco Salad, Fried Whole Wings, Pulled Pork, Fried Catfish, Salad Bar & Much More...

Madea's Restaurant

WED - THURS 11AM - 8PM | FRI - SAT 11AM - 9PM | SUN 11AM - 3PM

CLASSIFIED ADVERTISING RATES

CLASSIFIED ADVERTISING - 25¢ PER WORD, PER PUBLICATION.

MINIMUM

DEADLINE FOR ADVERTISING MONDAYS, NOON

Barton &

DISPLAY-CLASSIFIED, \$6.25 PER COLUMN INCH.

HOLT AUTO

Golden Girls

Restaurant

1105 E. Church, Warren

870-226-8666

Thurs. 11:30 - 6:30 Fri.

& Sat.

11:30 - 7:30

Dine-In and Carry Out

R.D. BUILDERS

Remodeling New Construction

•Roof Work •Concrete Work

Metal Roofing

FREE ESTIMATES

General Contractor • Licensed & Bonded

RONALD BURCH

870-820-5995

Johnsville Country

Store and Restaurant

Johnsville, Arkansas

Serving Breakfast, Lunch

& Dinner

870-463-2714

Dine-In or Carry-Out

Full Menu Items

Mon. - Thurs.: 5 a.m. - 7 p.m.

Fri. & Sat.: 5 a.m. - 8 p.m.

CHARGE: \$6.00

Roper, PLLC **Attorneys at Law**

305 North Myrtle St. Warren, Ark. 71671 870-466-4214



GROUP ACROSS FROM HWY 82 • CROSSETT

905 Unity Rd. · Crossett · 870-364-4424

ROOFING Commercial & Residential

DINE IN OR CARRY OUT

For All Your **Roofing Needs**

Larry Reppond 226-6115



870-226-3751 Mon. - Thur. 8:30a.m. - 6:00 p.m.

Fri. 8:30 a.m.- 5:30 p.m. Sat. 8:30 a.m. - 12:00 p.m. Your Full Service Drug Store Delivery

Prices SLASHED ON ALL HOMES J&M HOMES - PINE BLUFF

YEAR END CLEARANCE AT J&M HOMES IN

PINE BLUFF

Tire & Lube

Full Service Oil Change, Lube, Tires, Rotation, Wheel Balance, Flat Repair

BEST TIRE DEAL IN TOWN! Nick Mann, Owner 214 N. Martin, Warren 870-226-9005

Subscribe to The

Call 226-5831 for

Lime & Chicken Litter (Hauled & Spread) 1439 S. Main Street | Warren, AR 71671 Our mothers Pauline Shaw & Verline Tenner

Gravel, Top Soil & Field Dirt

22 yd. Dirt Pans

870-460-2814 Jeff 870-510-6960 Marty





Whit Barton Ricky Roper Ben Barton

Over 50

vears of service

to our area!

James Glass &

Body Shop

All Types Glass &

Auto Body Work

441 N. Martin, Warren

870-226-3130 - 870-820-5341

Bobby Weaver, Owner

201 N. Martin

Warren, Arkansas

870-226-2035

FOIC (=)

Mitchell

Lumber & Hardware

216 W. Central

Warren, AR

870-226-3999

Lumber, Plumbing,

Electrical, Tools,

Appliances & More!

nion

Bank

REPO HOMES AVAILABLE J&M HOMES - PINE BLUFF **Call 870-535-1524**



101 N. Main, Warren

Call 870-535-1524

COME BY SOON! OR CALL 870-535-1524

E & M

Open Mon. - Fri.

Mon. - Fri. 8 a.m. - 5:00 p.m.

information.

SuperValu **Food Store**

Wardlaw Brothers

504 N. Main, Warren, AR 870-226-6400

Your Low Price Leader Open 7 Days a Week — 7:00 a.m. - 9:00 p.m.



FREE ESTIMATES **FINANCING**

MIKE BURNS

870-820-0722 LIN#2500060



SERVICE & INSTALL EN ESPANOL

870-820-6150 BONDED

BURNS SERVICE CO.



Greg Harton Insurance Agency, Inc



102 North Martin Warren, AR 71671 (870)226-2664



Wolfe Heating & Air, LLC

* New Construction * Equipment Replacement Service & Repair on any brand Committed to giving you the best service and pricing!

> John Wolfe (870) 820-1339

Goodman

HVACR #1016270

LUG-N-STIX

SUPPLY COMPANY

Parts and supplies for the timber industry.

116 Industrial Drive

(870) 226-6280

ADAMS PLUMBING Pete Adams, Owner For All Your Plumbing Needs

Call 226-6977 (Work) Kevin at 820-3121

TRUCKS HEATING & AIR

Owner: Matt Trucks Service & parts for all brands.

American RUUD G 870-820-1525

matthew.trucks@yahoo.com Honest Hometown Sevice 25 Years Experience

Warren, AR Lic#2111011

Eagle!

Dr. Tabitha Norris

HOW TO COOK A TURKEY Local second graders tell readers how they think the Thanksgiving bird is prepared

HERMITAGE

Mrs. Gibson's Class

Get a turkey from Mad Boochr. Before you cook it you need to wash your hans. Good the turkey at 100 degrees for 20 minits. The turkey is done when it bepse. For dessert you can eat iescreme.

By Abel

Get a turkey from Wal-Mart. Before you cook it you need to wash your hands. Cook the turkey at 30 degrees for 2 minutes. The turkey is done when it has been 2 minutes. You can eat it whith m mash potos and frinch fries with the turkey. For dessert you can eat ice cream whith sprinkles whit it.

By Kurbi

Get a turkey from Walmart. Before you cook it you need to wash your hands. Cook the turkey at 1 degree for 20 min. The turkey is done when it is crispy You can eat it with mashed potatos. For dessert you can eat ice

By Abygail

Get a turkey from the woods. Before you cook it you need to set the uvin and wash hands. Cook the turkey at 14 degrees for 20 minutes. The turkey is done when you here a deing. You can eat mash btatos with the turkey. For dessert you can eat choclit browne.

By Eli

Get a turkey from Wal-Mart. Before you cook it you need to wash your hants. Cook the turkey at 20 degrees for 10 minutes. The turkey is done 20 minutes. You can eat fich fries with the turkey. For dessert you can eat ice crene.

By Kouper

Get a turkey from the Mad Buchar. Before you cook it you need to wash your hands. You need to season it garlic. Cook the turkey at 20 degrees for 100 minutes. The turkey is done when it has beed in the oven for 100 minutes. You can eat mashed and rice with the turkey. For dessert you can eat oreo ice cream with brownies.

Ву Муа

Get a turkey from Mad Bucherd. Before you cook it you need to wash your hans. Cook the turkey at 100 degrees for 20 mac and cheese, black iPeas, Rise, and mashed tatoes with the turkey. For dessert you can eat carml cacke, carml sucer, and canms.

Reliable Internet **NOW!**



By Jemma

Get a turkey from Wat-Mart. Before you cook it you need to pepr it. Cook the turkey at 20 degrees for 10 minutes. The turkey is done when the 10 minutes. You can eat rice, pizza, and fise with the turkey. For dessert vou can eat Oreo iscream with brownes.

By Roman

Get a turkey from Mad Bucher. Before you cook it you need to wash your hands. Then cook the turkey at 20 degrees for 30 minits. The turkey is done when 30 minits is up. You can eat mac and cheese with the turkey. For dessert you can eat strobere cheesecake.

By Tucker

Get a turkey from the wuds. Before you cook it you need to wosh you hands. Cook the turkey at 30 degrees for 12 minutes. The turkey is done when it has been in the oven for 12 minutes. You can eat salild with the turkey. For dessert you can eat pizza, iscrem, shrip, or corn.

By Dominic

Get a turkey at the turkey shop. Before you cook it you need to wosh your hands. Cook the turkey at 30 degrees for 20 minutes. The turkey is done when the 20 miutes are past. You can eat kechup or ranch with the turkey.

By Ahustin

Get a turkey from Walmart. Before you cook it you need to seasoning with salt. Cook the turkey at 20 degrees for 10 minits. The turkey is done when minites. The turkey is done when 20 minitis is done. You can eat it has been in for 10 minites. You can eat pizza crambeevre sals with the turkey. For dessert you can eat ice cream.

By Crystal Get a turkey from Mad Butcer.

Are You Getting Enough Fiber

in Your Work Day?

EarthLink®

GENERAC

Sign up today and

*Terms and conditions apply

get a \$100 gift card!*

844-211-6606

Before you cook it you need to season it with black pepper and salt. Then you wash your hands. Cook the turkey at 55 degrees for 30 min. When the 30 min timer is done you take out. The turkey is done when 30 min timer is done. You can eat it with rice, pizza, and mashed potatoes with the turkey. For dessert you can eat oreo ice cream, milk shak, and cookies and cake.

By Malachi

Get a turkey form the woos. Before you cook it you need to set the uven. Cook the turkey at 105 degrees for 50 minutes. The turkey is done at 3:00. You can eat mash btatos with the turkey. For dessert you can eat branes.

By Noah

Get a turkey at maBoocher. Before you cook it you need to wash your hands. Cook the turkey at 20 degrees for 30 minutes. The turkey is done when it terns brown. You can eat mac and chees or mashed potatoes with the turkey. For dessert you can eat a pes of cake or ice cream.

By Addison

Get a turkey from Mad Butcher. Before you cook it you need to wash your hands. Then you need to seasoning it whith Dano seasoning. Then put the oven on the degrees. Cook the turkey at 18 degrees for 8 minutes. The

turkey is done when it has bene 8 minutes. You can eat mac and cheese or mashed potatos, corn, rice, or cornbread with the turkey. For dessert you can eat oreo ice cream, choclet cupcakes, candy, or cookies.

By Rayleigh

Get a turkey from Wr Mart. Before you cook it you need to wosh your hes. Cook the turkey at 100 degrees for 50 minits. The turkey is done when you get it awt. For dessert you can eat iskem.

By Kenzley Ms. Rebecca's Class

Henry

This is how I cook a Thanksgiving turkey. I get the turcky I want, get the ingredens, and go home. Preheat the oven to 250 degres and wait 3 hours. You wait till the leg falls out and it is done. Don't forget the sides. You can get iny dressing you want and don't forget the desert. You can have ice cream, cake, and popcorn.

Sam

This is how you cook a thanksgivin tukey. First you pick a tukey out. Next you put it in the stove. Then you set it for 35* and set the stove for 3 or 4 howers. For dessert I will eat choclot and ice cream.

Alijah

This is how I would cook a thackgiving turckey. First I would go to teh stor and git a turkey. Then i would go back home and I would rise it and season it. Next Iw ould put it in the oven and I would put the dgress at 340*. It will probably be 4 hours and when is done it will ring. And last but not lest desert. I like ice crem, chocklit, chocklit mikl, and cake.

Jaxson

I git a turkey at the store. My mom cuc the turkey in the house. I cook it 100 dgres for 15 hours. I cut the bones off. I eat it with green beens. I want ranbo ice crem for dezert.

John-Luke

This is how I cook a turkey. I go to Wamart. And I git the purfit turkey. Then i ris it off. Then I

CLOG-FREE GUTTERS

FOREVER

CALL US TODAY FOR

A FREE ESTIMATE

put it in the ufin at 400*. Before I sert you can eat fruit. put it in the ufin I put spisy on it. When it is redy they eat. The side is jressing, ham, green beens, and pecon pie and choclit pie.

Carmen

This is how you make a thanksgive turkey. Get a turkey at the Mad Butcher. First get out the turkey. Then rins the turkey. Before you cook it you put oiyle on it. Now cook the turkey for 350 degress and 3 hours. If the leg comes off it's done. Last, don't forget desert. I choise pie!

Kylie

This is how to cook a thanksgiving turkey. First git your turky at Walmart. Next wash your turky. When you done pat it in till it is dry. Then bake it at 300 dgres and 50 minits. For your side I wood perfer mash putatos and green beens. And for dessert pumpkin pie.

Analiah

Get a turkey at womrt and my mom will cook the turkey. Cook the turkey at 25 degrees for a few minuts. The turkey is done at 9:00. You can eat macaroni and mashptadles with the turkey. For dessert you can eat eegs.

Bentley

How to make a taksgiving terke. Ferst you go to the stor. Then wen you get home you kukit. You kukit abaowt 350* for 3 or 4 howers. Then wen you see the terke leg gosowt of the chikin it is dun.

Leah

Get a purfect turkey from Walmart. Before you cook it you need to git the ingreedients. Put it in the uvin and cook the turkey at 3 degrees for 5 minutes. The turkey is done when it is 5 oclok. You can eat rice with it. For des-

Ruth

This is how I'll cook a tanksgiving turky. First, get the perfect turky. At home wash it. Let it dry for 8 minutes. Put it on a plat that you will like. Put it in the oven. Cook it for 37 degrez for 20 minits. And when you pull the leg and it coms off it is redy to eat. For dezert I will like ice cream.

Adduson

This is how you cuck a Tallksgiving dinner. Ferst, you go to the stor. Next, you put the tercky in the oven for a bowt 3 or 4 howrs. Last, you serv the turkey and don't frit put the soss on it. And don't frit desserts. My fafrit is ice cream.

Abigail

This is how I cook a thanksgiving turkey. First, get the turkey. Then after you got the turkey you have to set the turkey for 350 degress then you have to cook it for 5 or 4 hours. Next, set the table so it can be ready for the turkey. Now if it pulls a leg then its done, but if it don't then its not done. Last pick out your favort desert. My favorte is desert is pumpkin and cake. My favorte drink is sweet tea.

River

How I would cook a thanksgiving turkey. First, go and kill a turkey and take it home. Then add seasanens to the turkey. Then put it in your oven for 250 degres and 12 hours. When you hear the oven go beep, beep, beep, get the turkey out of the oven. Add in your stuffings. Then serve with rolls, gravy, macironi and cheese, and salid.

See **TURKEY** Page 8

LARGE AFTER THANKSGIVING AUCTION Sunday, November 26, 2023 • Starting at 9 am

1540 Leslie Street, Stuttgart, AR eaturing a quality Estate with 15 -guns : REM. 7400-243, REM. 700-7mm, REM. 788-22-250,

Marlin 883-22 mag, A very hard to find REM. 1100- 410 ga., REM. 1100- 16 ga., rem. 1100- 20 ga., rem. 1100- 12 ga., rem. 1187- 20 ga., Smith & Wesson Sw9F- 9mm five new in the box Radikal Shotguns, coke machine, 25 Morgan Silver Dollars, four Carson City's, A 53 ft. semi load of painted Designer furniture and home accessories from Round Top, TX. Plus a 53 ft. Semi oad from The East Coast filled with Antique and modern Home Furnishings and Attic Finds. Also our once a year Shipment of over 100 Hand Made Rugs from our New York Shipper. This will be a large, great sale you will not want to miss!

All items sell AS-IS where IS with No Warranty Expressed or Implied. Ponders Auction Co. JE Ponder Auctioneer AALB 787. Call JE @ 870-672-1731 or visit pondersauctions.com for Terms, Photos and More Information.









1-800-560-1782 bathmakeoverar.com



it. It's time we eliminated the stigma of discussing mental

For more information visit normalizetheconversation.com.

health and let everyone know these feelings are normal.

For immediate help, call UAMS AR ConnectNow at

1-800-482-9921, and Take Good Care.





ARKANSAS **PRESS** ASSOCIATION

MULTIMEDIA ADVERTISING ACCOUNT EXECUTIVE:

If you are an enthusiastic, goal oriented, positive-thinking team player, we are looking for you. Let your people skills and communications ability take you to the top.

You will present marketing strategies for the needs of local and regional businesses in person, by phone, email and digital media. You will also be the representative to local and State government, local schools and colleges as well as non-profit organizations for their advertising and promotions plans to benefit and help clients meet their sales and marketing objectives.

Requirements include: Strong communication skills, professional appearance, positive attitude, attention to detail, a creative mind, strong time management skills and desire to succeed. Excellent oral and written presentation skills required. This is an entry level position, although prior sales experience is helpful. Also required is a valid driver's license, reliable transportation and driving record that meets company policy.

APA offers benefits including paid vacation, medical insurance, and 401k.

APA is an equal opportunity employer and does not discriminate on the basis of race, religion, color, race, age, national origin or disability. Job Type: Full-time

TO APPLY, CONTACT ASHLEY@ARKANSASPRESS.ORG

POKE CHOP

Auto Sales NEW AND USED Thre Repair THIRIFT STORE

Appliances

Buy Sale and Trade 870-952-0371 Small Engine Repair

HAMMONS FUNERAL HOME, INC.

101 EAST ELM STREET WARREN, AR 71671 PHONE (870) 226-3505 IF NO ANSWER (870) 226-3755



405 N. Main Warren

Crawford **Heating & Air**

870-820-2338 797 Bradley Rd 31 Hermitage, AR 71647

Timber Logistics, Inc.





Warren Bank &Trust

870-226-1600

870-463-2255



ire Ants Mosquitos

Spiders



State Representative

Jeff Wardlaw

Automotive

1315 Church St. Warren 870-226-3699

LUMBERJACK YAMAHA

1504 S. MAIN. WARREN lumberjackyamaha@sbcglobal.net

State Senator Ben **Gilmore**





283 Wilson Mill Road Monticello, Arkansas 71655 (870) 723-4908

Cannaway Drug Store

101 N. Main St Warren, AR



P.O. Box 910 Monticello, AR 71657



870-226-6754

1012 E. Church St. Warren, AR

FEATURES FROM THE BIBL

Joshua

Book of Joshua

Dr. J. Vernon McGee in the Thru The Bible Commentary Series, History of Israel writes of Joshua the following: Joshua was the successor to Moses. He was a great general.

Born a slave in Egypt, he was forty years old at the time of the Exodus out of Egypt. He was eighty years old when he received his commission as Moses' successor and one hundred ten years old at his death. Joshua had already gained prominence during the wilderness wanderings. When the Israelites were attacked by the army of Amalek, it was Joshua who organized the men into an army that fought off Amalek.

Joshua served as a minister or servant to Moses. At Kadesh-barnea he was one of the twelve men who went to spy out Canaan. He is one of the two spies that returned with a favorable report in full confidence that God would give them the land.

Church Directory

ASSEMBLY OF GOD

FIRST ASSEMBLY OF GOD 1219 N. Myrtle St., 870-226-3492

BAPTIST

ANTIOCH BAPTIST CHURCH

274 Bradley 5, Hermitage

Banks Missionary Baptist

CALVARY BAPTIST

CENTRAL MISSIONARY BAPTIST

406 E. Seminary St., 870-226-5197 CROSSROADS MISSIONARY BAPTIST

1337 Hwy 278 W. Warren

Hermitage, 870-798-2290 **EAGLE LAKE**

870-463-8246 EBENEZEK BAPTIST

1722 W. Pine St., 662-285-6757 FIRST FREE WILL BAPTIST

316 Smith Rd., 870-820-5361

HAMPTON PRIMITIVE BAPTIST 1761 Bradley Rd. 1 N., Banks

870-463-8256

HERMITAGE BAPTIST

405 E. Grand, Hermitage 870-463-8667

701 W. Pine St., 870-226-5454

LANDMARK BAPTIST

Hermitage 870-463-8220

MACEDONIA BAPTIST

791 US Hwy 63

510 N. Walnut St., 870-226-6128

PRIMERA IGLESIA BAUTISTA Main St., Hermitage,

870-463-8916

870-463-8706

UNION HILL CHURCH

121 Bradley Rd. 123, Hermitage

Ingalls, Ark.

BAPTIST CHURCH

919 West Central. Warren

WARREN FIRST BAPTIST

310 S. Main St., 870-226-5884

WEARY REST BAPTIST

870-463-8532 **WESTSIDE BAPTIST**

1328 S. Martin St., 870-226-5670 WILLOUGHBY F.W.B

147 W. Pine St., 870-226-5410 If you need a church listed call 870-226-5831

IGLESIA CRISTIANA PACTO DE GRC

196 Hwy. 8 N., 870-226-2146

CHURCH OF CHRIST

WALNUT STREET CHURCH **OF CHRIST**

102 South Walnut St. 870-818-6868 WEST CENTRAL CHURCH **OF CHRIST**

1101 W. Central St., 870-226-6605

HOLY DELIVERANCE CHURCH OF

1109 S. Myrtle St., 870-226-2544 **HOLY HILL CHURCH OF**

747 Bradley 1 N., Hermitage 870-465-2289

JEHOVAH'S WITNESSES

JEHOVAH'S WITNESS

300 E. Pine St., 870-226-2883

FIRST UNITED METHODIST 111 W. Church St., 870-226-2641 HAMPTON CHAPEL AME

870-463-2473 HERMITAGE METHODIST 103 E. Grand Ave., Hermitage

1678 Bradley Rd. 56, Hermitage

870-463-2236 PALESTINE AME

870-463-2710 915 Saint James St., 870-226-2905 TRINITY METHODIST CHURCH

PENTECOSTAL

FIRST UNITED

804 E. Church St., 870-226-3610

PRESBYTERIAN

CALVARY PRESBYTERIAN

FIRST PRESBYTERIAN 212 E. Church St., 870-226-3774 HICKORY SPRING ASSOCIATE REFORMED PRESBYTERIAN CHURCH

OTHER

1815 HWY 63 S. Warren

CHRISTIAN FELLOWSHIP CHURCH

407 West Pine. Warren

815 W. Central, Warren

870-226-7314

113 Bradley 7 Rd. South

LIVING WATERS CHURCH 206 Maine St. Hermitage

St. Luke's Catholic Church **POWERHOUSE COGIC**

815 W. Central, Warren

BRADLEY COUNTY MEDICAL CENTER

870-226-3731



404 S. Bradley St. Warren, AR



1440 E. Church Street Warren, AR 71671

cwadmin@reliancehealthcare.com P: 870-226-6766 C: 870-308-3319



201 N. Martin, Warren 870-226-2035



J&HTIRE, LLC.

309 Smith Rd. Warren, Arkansas 71671



870-226-3534 313 S. Martin. Warren, AR



Farm Bureau Insurance **Bradley County**

> 107 E Central St Warren, AR 71671

BEAVER TREE SERVICE Pruning - Tree Removal - Stump Grinding Guaranteed & Insured 870-820-7702 | 870-820-4713 Call us

Tabitha.Robinson@afbic.com

Grace Cowboy Church



870-820-5361

To Get Started!!

Johnsville Country Store & Restaurant

3508 Hwy 160 - Johnsville, AR

870-463-2714



Dr. Logan Bone, O.D. HALL **EYECARE ASSOCIATES**

Dr. W. Brent Hall, O.D 105 East Ash Street Warren, AR 716071 (870) 226-5214

First United Methodist Church

Church Office 870-226-2641 Sun. School - 9:30 Worship Service - 10:30 Wed. Night Meal & Devotional - 5:30 Rotary - Tue. - Noon AA Meetings - Mon. Evening - 7 p.m.

and Wed. - Noon

REHABILITATION AND CARE CENTER

870-367-0044

jtrucks@southernadmin.com 1052 Old Warren Rd. www.belleviewestates.com Monticello, AR 71655



CHRISTIAN

Gravel Ridge

206 Grand Ave. Banks, AR 870-608-9106

605 Sturgis St., 870-226-5422

318-366-2779 **DICKINSON BAPTIST**

CROSSROADS BAPTIST 110 Bradley Rd. 91, Hermitage

113 Bradley Rd. 7 S., 870-226-3425 FENTRESS BAPTIST

1007 E. Church St., 870-226-6380 **GRACE COWBOY**

IMMANUEL BAPTIST

265 Bradley Road 5 N.,

MT. CARMEL BAPTIST

SALINE BAPTIST 807 Hwy. 8 S., Hermitage

SOUTHSIDE BATPIST 104 Shelby St., 870-226-2338

UNION HILL BAPTIST CHURCH **UNION HILL MISSIONARY**

683 Bradley Road 80, Banks

CHURCH OF GOD GOD IN CHRIST GOD IN CHRIST

METHODIST

460 Bradley Rd. 56, Hermitage ST. JAMES AFRICAN METHODIST

1107 S. Main 870-820-2905

PENTECOSTAL

CHURCH 143 Bradley Rd. 56, Johnsville

HOUSE OF PRAYER, INC.

LIGHTHOUSE CHURCH

870-226-7314



TURKEY

Continued from Page 6

Blake

Get a turkey at the store. Before you cook it add mike and egg. Cook the turkey at the house. The turkey is done when the pepole was hie. You can eat the turkey. For dessert you can eat the leg.

Jacelynn

Get a turkey from the walmart. To cook it you need to put it in the stov and trn it on to 4 dgres. Make shur that you put the rit sesning. Cook the turkey at 120 degrees and the grees pops win the turkey cooks. The turkey is done when it is nose and brown. You can eat the turkey with mash btatos and macrone.

WARREN

Ms. Chasity's 2nd Grade Class

Josiah Abraham

Ingredients: Turkey, Vegetables and Seasoning

Directions: Put it in the oven Cooking Time: 6 minutes Oven Temperature: 5 degrees fahrenheit

Roberto Acuapa

Michaya Allen

Ingredients: turkey, vegetables and seasoning

Directions: put it in the oven Cooking Time: 10 minutes Oven Temperature: 5 degrees

Ingredients: Turkey, seasoning, salt, pepper and garlic

Directions: Put it in the stove and cook it. Cooking Time: 6 minutes Oven Temperature: 5 degrees

Madison Bedolla Ingredients: Turkey, salt, pepper, and lettuce

Directions: Put in oven Cooking Time: 10 minutes Oven Temperature: 2 degrees

Sahara Broughton

Ingredients: Turkey, salt, onions, seasoning and lettuce Directions: put it in the oven

Cooking Time: 11 minutes Oven Temperature: 18 de-

Grant Case

Ingredients: turkey, oil, pepper, turkey seasoning, vegetables and serving tray

Directions: you need your oil and turkey pepper seasoning, tray and vegetables. Put it all on the turkey and when it's done put your turkey on the tray.

Cooking Time: 6 minutes Oven Temperature: 5 degrees Hayslee Ferrell

Ingredients: Turkey, flour and seasoning

Directions: Get the turkey, put some seasoning on the turkey and maybe some carrots. Cook it in the oven with oil to taste good.

Cooking Time: 13 minutes Oven Temperature: 3 hours Lyric Jackson

Ingredients: turkey, oil, seasoning, pepper and salt

Directions: put the turkey in the oven first then put seasoning and put it back in the oven.

Cooking Time: 10 minutes Oven Temperature: 9 degrees Jaylee Jester

Ingredients: turkey, salt, onion, seasoning and lettuce Directions: season your tur-

key and cook it Cooking Time: 15 minutes

Oven Temperature: 18 de-

Zayne Kee

Ingredients: Turkey, seasoning and soda powder

Directions: cook the turkey and put some soda powder and seasoning on it

Cooking Time: 10 minutes Oven Temperature: 5 degrees Calayah Knight

Ingredients: turkey, vegetables and seasoning

Directions: go to the store and get a turkey, take the wrapper off, put it in the oven

Cooking Time: 100 seconds Oven Temperature: 2 degrees

Kayden Lacy Ingredients: Turkey, cooking powder, flour, butter, meat

Directions: Get your turkey, pull the skin off, clean it and then put it in the oven

Cooking Time: 12 minutes Oven Temperature: 2 degrees Samuel May

Ingredients: seasoning, vegetables, carrots and turkey

Directions: skin it, put it in the oven and it is hot when you get it out of the oven

Cooking Time: 20 minutes Oven Temperature: 5 degrees Ryleigh Peek

Ingredients: Turkey, Vegetables, Seasoning

Directions: Put it in the Oven Cooking Time: 6 minutes Oven Temperature: 5 degrees fahrenheit

Manuel Rivera

Ingredients: Turkey and To-

Directions: Cook It

Cooking Time: 12 minutes Oven Temperature: 2 degrees

Naomi Rivera Ingredients: Turkey, tomatoes, celery, onions and season-

Directions: Season your turkey and cook it Cooking Time: 7 minutes

Oven Temperature: 5 degrees Connor Smith Ingredients: Turkey, vegeta-

bles and liquid Directions: Put the turkey in

Cooking Time: 6 hours Oven Temperature: 5 degrees

Krystal Valdez Ingredients: turkey, salt, pepper and vegetables

Directions: first put salt then cook the meat.

Cooking Time: 7 minutes

PHOENIX

Oven Temperature: 2 degrees Edumndo Velez

Ingredients: turkey and let-

Directions: put it in the oven and then cut it in half

Cooking Time: 19 minutes

Oven Temperature: 6 degrees Mrs. Elizabeth McKinney's Class

Keily Romero

Ingredients: spice, salt, flour,

Temperature: 150 degrees

Time: 2 hours Steps: First you get the ingredients. After the ingredients

you have to get more Ingredients. Next you add how much minutes. Last, you can eat it.

Chase Hampton

Ingredients: salt, turkey, ketchup, flour, BBQ sauce, hon-

Temperature: 250 degrees Time: 25 hours

Steps: First take the turkey out of the fridge. Now cook it. Put it on 25 hours. Put some salt. Now put some flour. Now it €™s done.

Aubrie Baker

Ingredients: spice, pepper, turkey

Temperature: 150 degrees Time: 17 hours

Steps: Take the turkey out of the fridge. Take the turkey and put some seasoning on it. Cook it for 17 hours. Eat it.

Bennett Smith

Ingredients: spice, salt, flour, ranch, ketchup, cilantro, mustard, honey mustard

Temperature: 10 degrees Time: 5 minutes

Steps: First you get the turkey out of the fridge. Then you mix

the ingredients. Last you cook it. Kade Daniels

Ingredients: spice, hot sauce, ranch, ketchup, honey mustard, turkey

Temperature: 10 degrees Time: 100 minutes

Steps: First take the turkey. I will cook it for two hours. Next I will take it out of the oven. Last I will eat the turkey.

I'Liyah Thomas Ingredients: flour, spice, BBQ

Temperature: 250 degrees Time: 300 minutes

Steps: Catch a turkey. Cut it up. Wash the blood off. Next add flour and spice. Last cook it. Pedro Torres

Ingredients: spice, salt, flour, ranch, honey mustard

Temperature: 151 degrees

Time: 6 minutes Steps: First get a turkey. Then put it in the oven for 6 minutes. Now you take it out

and put in the ingredients. Kinsley Price

Ingredients: spice, salt, flour, BBQ sauce, cilantro, turkey, honey mustard

Temperature: 10 degrees Time: 3 minutes

Steps: First get the turkey out of the fridge. Then flour, then spice, then salt, then cilantro. Next BBQ sauce and honey mustard. Last cook the turkey to 10 degrees for 3 minutes.

Ruven Chavez

Ingredients: spice, salt, flour, ranch, honey mustard, hot sauce, cilantro, BBQ sauce, tur-

Temperature: 55 degrees Time: 5 minutes

Steps: After you get the turkey out, you cook it for 5 minutes.

Cielo Contreras

Ingredients: spice, salt, flour, ranch, hot sauce, ketchup, cilantro, mustard

Temperature: 150 degrees Time: 52 hours

Steps: Spice then you put salt. After you put on ranch and cook

Diana Sanchez

Ingredients: spice, salt, flour,

ranch, hot sauce, BBQ sauce, turkey

Temperature: 150 degrees

Time: 31 minutes

Steps: Take the turkey out of

the fridge. Then you cook it. **Bradyn Broughton** Ingredients: spice, salt, flour,

ranch, honey mustard, turkey hot sauce Temperature: 51 degrees

Time: 2 hours

Steps: First you can put it in the oven and then let it set for 2 hours. Take it out with a glove.

Kayton Spakes

Ingredients: hot sauce, ranch, turkey

Temperature: 150 degrees Time: 2 hours

Steps: First take it out of the fridge. Cook it. Take it out of the oven.

Carlton Dickerson

Ingredients: spice, salt, flour, ranch, honey mustard, ketchup, mayo, turkey

Temperature: 150 degrees

Time: 3 minutes and 2 hours Steps: First make the turkey cook. Then you take it out with

a hand cover after 2 hours. Kynlee DeLeon

Ingredients: spice, salt, ranch, cilantro, BBQ sauce, turkey,

Temperature: 150 degrees Time: 3 minutes

Steps: First you cook the turkey. Then you heat the oven to 150 degrees. Then heat the turkey for 3 minutes. Then you get

it out and eat it. Felix Rodriguez

Ingredients: spice, salt, flour, ketchup

Temperature: 1000 degrees Time: 1 hour

Steps: First you have to get a turkey. Then you get a glove to put the turkey in the oven. Then you sit for 5 minutes. Then you eat.

Keep Arkansas Beautiful launches Keep Our School Beautiful program

SPECIAL TO THE EAGLE Keep Arkansas Beautiful (KAB) has launched its newest stewardship initiative, Keep Our School Beautiful (KOSB), a service club program designed for schools across Arkansas. KOSB aims to inspire and engage students pre-K through 12th grade in hands-on environmental conservation and awareness proj-

ects across their campuses and communities. "The KAB team is proud to introduce this new program to schools and students across the state," said Colbie Jones, director of KAB. "Through KOSB, we aim to create a ripple effect

sense of responsibility and pride in our communities while making Arkansas a greener, more

beautiful place for everyone." Mirroring the mission of KAB, participating clubs will take part in recycling and awareness efforts throughout the school year, including statewide KAB programs like the annual Great American Cleanup and the Great Arkansas Cleanup. Under the guidance of KAB staff, club members will organize and lead their own initiatives, focusing on campus and community beautification, litter impact education, recycling and waste reduction

projects.

tiful program provides a unique platform for students across the state to actively contribute to the betterment of their communities," said Michael Barger, education coordinator at KAB. "We already have more than a dozen becoming advocates and leaders

schools involved; I look forward to seeing the impact these programs will bring to their communities. These students are not just learning about environmental conservation, they are

of change for our state."

Programs like KOSB aim to impact civic pride, livability and economic growth. KAB invites school administration and

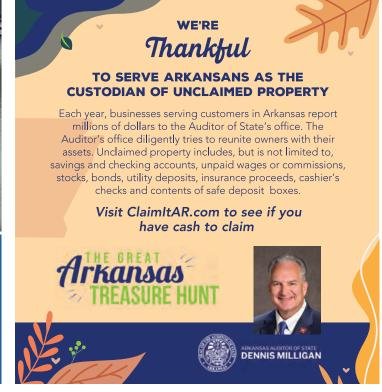
here. For more information on the Keep Our School Beautiful program and how to get your school involved, please visit https://keeparkansasbeautiful. + students interested in enrolling com/for-teachers/keep-ourtheir own KOSB club to register school-beautiful-program/.

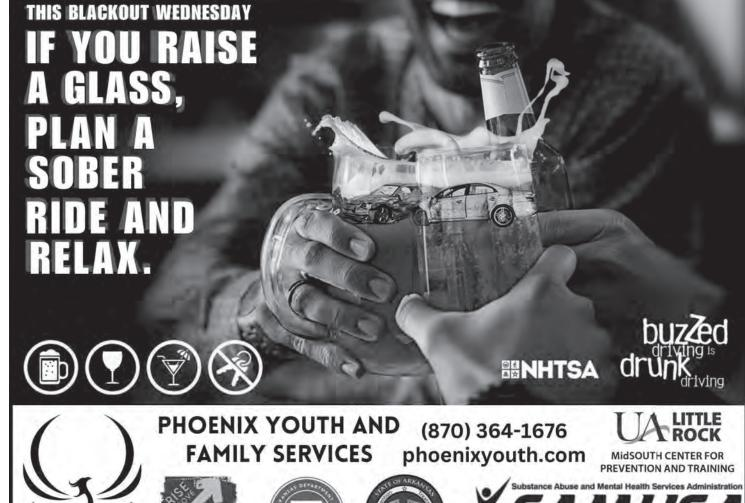




REGISTERTORING.COM







The Eagle Democrat DELINQUENT REAL ESTATE TAX LIST Own

The Real Estate Tax Books of Bradley County reflect the following list of real property to be delinquent for nonpayment of taxes for the year 2022 (The amount included in the "Tax, Penalty and Cost" column may not include all penalties and costs and will not include interest

Owner ABELS PROPERTIES GROUP LLC	Legal Description Lot PT 44 CITY ACREAGE 31-12-09 31-12-09 24 X 160 & 47 X 322	Amoui
ABEL'S PROPERTIES GROUP LLC ABEL'S PROPERTIES GROUP, LLC	Lot 1 Block 38 ORIGINAL TOWN 06-13-09	79.
ABEL'S PROPERTIES GROUP, LLC	Lot 2 Block 38 ORIGINAL TOWN 06-13-09	41.7
ADAMS, DONNA & DANNY WINGET	Lot 52 MITCHAM LANDING (IMP ONLY) 34-16-12 MOBILE HOME	46.0
ADAMS, KEVIN J & BRITNEY M	IMPROVEMENT ONLY ON LOT #52 MÍTCHAM LANDING 25-12-11 5 Acres PT NW/4 SW/4	284.
ADAMS, SHELTON	04-13-09 1 Acres 1A SQ. SE COR SE/4 NW/4	52.2
AGUILAR, JOSE, NICOLAS, CRUZ	MEEK ADDN-WARREN 05-13-09 MOBILE HOME ONLY SPACE	35.
ALI, AMINAH	#29A-MYRTLE TRAILER PARK MEEK ADD'N - BLK 3 Lot E135' OF 5 H.L. TURNER ADDN 06-13-09	746.
ALLEN, GEORGE	01-14-12 2 Acres 2A SE COR FRL NW/4 NE/4	57.9
ALLEN, JUDY ET AL	17-13-11 3.18 Acres PT SW COR SW/4 NE/4	118.3
ALLEN, LAWRENCE ODELL JR ET UX	09-15-11 50 Acres PT SE/4 NE/4-30AC; N/2 NE/4 SE/4-20AC	129.6
ALLEN, POLLY ANN ET VIR	09-15-11 10 Acres NE PT S/2 NE/4	23.0
ALLISON, YVONNE	Lot 5 Block 12 LINCOLN PARK ADDN-WARREN 08-13-09	197.2
ALONSO, MARIA ALVERSON, JOHNNY	Lot 11 & S1/2 9 Block 2 BLANKINSHIP ADDN 01-13-10 18-13-11 MOBILE HOME ON MARK REPPOND LAND	320.0
ANDERSON, CAROLYN	10-13-11 MOBILE HOME ON MARK REPPOND LAND 10-16-09 1 Acres PT SE1/4 SW1/4	35.3
ANDERSON, CAROLYN R	Lot 6 Block 2 CULBREATH & PIERCE 01-13-10	178.0
ANDERSON, ELIZABETH	Lot PT 14,15, 16 Block 5 CULBREATH & PIERCE 01-13-10 S58.25' OF	236.
ANDERSON, ELIZABETH A	LOTS 14,15, 16 02-12-10 10.89 Acres PT E1/2 SW SE MPDA COM SE COR SW SE GO N351.78' TO POB TH N 968.22' W495' S968.22' E495' TO POB CONT 11	828.
ANDEDOON DOV	AC EXC 10'	7.5
ANDERSON, ROY	15-14-11 BUILDING ONLY (SPRINGHILL COMMUNITY HUNTING CLUB)	75.
ANGLE, LISA GAYLE WALLACE	11-13-11 20 Acres S/2 NW/4 NW/4	212.
ANGLIN, RANDY & BREWER, PENNIE A	11-14-10 99.89 Acres W 12AC NE/4 SW/4; NW/4 SW/4- ; PT S/2 SW/4-	169.
NGLIN, RANDY & BREWER, PENNIE A	18-14-10 38.95 Acres FRL SW/4 SW/4	61.4
ANGLIN, RANDY & BREWER, PENNIE A	19-14-10 38.82 Acres FRL NW/4 NW/4	53.4
NGLIN, RANDY & BREWER, PENNIE A	29-14-10 17.5 Acres E/2 NW/4 SW/4 24-14-11 80 Acres N/2 NE/4	31. 125.
ANGLIN, RANDY & BREWER, PENNIE A	24-14-11 80 Acres N/2 NE/4 Lot 1 & 2 Block 52 CITY OF HERMITAGE 31-14-10	125. 26.
ANGLIN, RANDY & BREWER, PENNIE A	Lot SOUTH 55' Block 104 CITY OF HERMITAGE 31-14-10	13.
NGLIN, RANDY & BREWER, PENNIE A	Lot 11,12 55' S END Block 105 CITY OF HERMITAGE 31-14-10	26.
ANGLIN, RANDY & BREWER, PENNY A	13-14-11 3 Acres PT S SIDE SE SE	6.
ANGLIN, RANDY L & BREWER, PENNIE A	31-14-10 54.24 Acres PT W/2 SW/4	90.
NGLIN, RANDY L & BREWER, PENNIE A	13-14-11 2 Acres S 5AC SE/4 SE/4	4.
ANRDUS, EDDIE ARAUJO, MARLENE DE PAULA	19-13-11 BUILDING ONLY - DAVID BERRY LAND Lot 12 Block 3 BELAIRE SUB 01-13-10	327. 57.
ARCE, JOHNNY & ESTHER	Lot 13-18, & PT 19 Block 84 CITY OF HERMITAGE 31-14-10 13-18, S/2	322.
, 	19 & W 7 19	
ARMSTRONG, GREGG	27-15-09 3 Acres NE1/4 SE1/4	766.
ARROYO, ROBERTO ASHCRAFT REALTY GROUP LLC	15-13-10 4.69 Acres A PART NE1/4 OF SE1/4 Lot PT 5 & ALL 6 Block 31 ORIGINAL TOWN 05-13-09	94. 302.
ASHCRAFT REALTY GROUP, LLC	Lot N24,2' 3 Block 38 ORIGINAL TOWN 06-13-09	406.
ASHCRAFT, BONNIE	11-14-10 2.71 Acres W RD NE1/4 NE1/4	9.
ASHCRAFT, KEVIN ET UX	07-12-09 1.5 Acres PT SW/4 NW/4	368.
ASHLEY, JAMES COLLIN	32-12-09 1.5 Acres PT SE NW	1,241.
ATKINSON. LINDA G WALTERS AUSTIN, TOMMY & LINDA	Lot 4 Block 5 CULBREATH & PIERCE 01-13-10 14-15-11 IMP ONLY ON 019-14002-003	57. 132.
AVERY, FELICIA	Lot PT 6 CITY ACREAGE 01-13-10 01-13-10 0.28 Acres BEG. AT THE SW CORNER OF LOT 6 OF SUB. OF THE NW 1/4 OF THE NE1/4 ACCORDING TO TURNER'S MAP OF CITY OF WARREN,AR AND RUN EAST 90FT. THENCE NORTH 111FT, THENCE WEST 90FT THENCE SOUTH 111FT TO THE POB	17.
BAGGETT, MARK	Lot PT 1 CITY ACREAGE 31-12-09 31-12-09 0.56 Acres PT LOT 1	40.
BAGGETT, MARK AND LAURA BAILEY, ALBERT	Lot PT 2 CITY ACREAGE 31-12-09 31-12-09 PT LOT 2 (245' X 76') 19-15-09 10 Acres E/2 SE 1/4 SW 1/4 LESS 1A	57.: 18.:
BAILEY, GLENN F	30-15-09 5 Acres S1/2 NE1/4 NW1/4 NE1/4 5AC	170.
BAILEY, JIMMY C.	30-15-09 5 Acres N/2 NE/4 NW/4 NE/4	125.
BAKER, BRUCE ETAL	Lot 13-24 Block 86 CITY OF HERMITAGE 31-14-10 LOT 13-24 BLOCK	286.
BAKER, CARL	86 CITY OF HERMITAGE 31-14-10 MOBILE HOME IMPS ONLY (MH) BRADLEY	39.
BAKER, CARL & CECIL	Lot PT 1-6 Block 84 CITY OF HERMITAGE 31-14-10 MOBILE HOME N	111.
DAI/ED CADI C	100' OF LOTS 1-6 BLOCK 84	404
BAKER, CARL C. BAKER, CARL C.	02-15-11 2 Acres MOBLE HOME 2AC SW PT FRL NE/4 12-15-12 1 Acres MOBILE HOME NE COR S/2 SE/4 SE/4	191. 35.
BAKER, MARIE	Lot 11-12 Block 125 CITY OF HERMITAGE 31-14-10	26.
BANKS, MERLE	Lot PT 22,23,24,25 Block 3 MEEK ADDN-WARREN 05-13-09 N 60' FOOT	23.
<u> </u>	OF THE E 24' LOT 22 N 60' OF 23, 24, & 25	
BARAJAS, ARACELI BARNES, BOBBY W. & PEGGY	Lot 8 BRADLEY SUB 06-13-09 0.5 Acres CITY ACREAGE 07-13-09 07-13-09 4.03 Acres MOBILE HOME PT NW/4	27. 479.
5, MAREO, DODDI W. & FEUUT	CITY ACREAGE 07-13-09 07-13-09 4.03 Acres MOBILE HOME PT NW/4 SW/4 - WARREN	4/9.
BARNETT, BRITTANY DAWN	Lot 16 Block 1 CULBREATH & PIERCE 01-13-10	57.
BARRON, ELSIE	09-17-11 1.23 Acres PT NE1/4 NW1/4 NE1/4	175.
BASS, NETTIE C. BAUTISTA, ANTONIO CASTRO	Lot PT 12 CITY ACREAGE 06-13-09 06-13-09 LOT; PT 12 SUB NW SW Lot 1 & 2 Block 88 CITY OF HERMITAGE 31-14-10	213. 288.
BEASLEY, EVERETT III	18-14-09 1 Acres PT SW1/4 SW1/4	35.
BEASLEY, EVERETTE III	Lot 3 Block 5 HILLCREST ADDN 05-13-09	597.
EASLEY, EVERETTE L III	Lot PT. 2 CITY ACREAGE 31-12-09 31-12-09 1.61 Acres	374.
EAVERS, JAMES (CERTIFIED)	Lot PT 13 CITY ACREAGE 01-13-10 01-13-10 1.25 Acres LOT; PT 13, SUB'D SE SE, 01-13-10	38.
BEEVER, WILLIAM D	Lot 8 & 9 Block 4 BROOKS & TURNER ADDN 07-13-09 (LIFE ESTATE	96.
,	TO JIMMY TRUCKS)	
BELCHER, CHARLEAN AND LATOYA BELIN, ALICE	Lot W PT OF 4 Block 4 MEEK ADDN-WARREN 05-13-09 03-14-11 1 Acres PT NW COR SW/4 NW/4	52. 242.
BELIN, MARY AND GLODEN, VAN M AND WHITE, LINDA	03-14-11 1 Acres PT W/2 SW/4 NW/4	35.
BELIN, MARY AND GOLDEN, VAN M AND	03-14-11 1 Acres NW COR SW/4 NW/4	35.
VHITE, LINDA BELIN, MATTHEW R & AMANDA S	Lot 1-2 Block 67 CITY OF HERMITAGE 31-14-10	501.
BELIN, MAITHEW R & AMANDA S BELIN, STEPHEN C.	11-15-11 34.73 Acres PT SE/4 NE/4	1,012.
BELIN, STEPHEN C.	12-15-11 40 Acres SW/4 NW/4	49.
ELIN, WENDY MICHELLE	20-14-10 4.01 Acres NE Corner of SE 1/4 NW 1/4 SW 1/4	8.
ELIN, WILLIE	03-14-11 4 Acres PT FRL SW/4 SW/4 NW/4	103.
BENNETT, BOBBY D. ET UX	Lot W123' 3 Block 31 ORIGINAL TOWN 05-13-09	307.
BENNETT, JOSHUA	Lot PT 43 CITY ACREAGE 31-12-09 31-12-09 1/2 LOT 43	75.
BENSON, MARY D. SCROGGINS	02-15-11 10.22 Acres MOBILE HOME PT N/2 NW/4 SE/4 & PT SW/4 NE/4	335.
BENSON, THEODIS ET UX	Lot PT 19 CITY ACREAGE 32-12-09 32-12-09	57.
BEST HOUSE TO RENT	09-14-11 1 Acres PT NW/4 NE/4	35.
BLACK, KYLE & KATRINA	HERMITAGE CITY 30-14-10 30-14-10 MH ONLY SITS ON 801-00003- 000 PT NW COR SW/4 SE/4	240.
BLANNER, DOUGLAS R.	Lot 50 Block 3 CLOVERDALE 04-13-09	422.
BLAZE, STEPHANIE	07-12-09 3 Acres PT. NE/4 NE/4	125.
BLAZE, STEPHANIE	Lot 19 Block 1 BLANKINSHIP ADDN 01-13-10 MOBILE HOME	51.
BLAZE, STEPHANIE BLAZE, STEPHANIE	Lot PT 17 CITY ACREAGE 06-13-09 06-13-09 0.32 Acres Lot 10 & 11 CITY ACREAGE 06-13-09 06-13-09 0.3 Acres LOT 10 & 11	38.

ember 22, 2023	Pa	ige 1B
Owner	Legal Description	Amount
BOSWELL, CURTIS L BOSWELL, EVELYN F.	Lot 28 CITY ACREAGE 31-12-09 31-12-09 Lot 23 MEADOWVIEW ADDN-WARREN 06-13-09 MEADOWVIEW	57.25 209.13
BOSWELL, GEORGE ET UX	ADDN; SUB'D BLK 3; WATKINS ADDN LOT 23 13-14-12 15 Acres PT S/2 SE/4 NE/4	65.73
BOSWELL, GEORGE ET UX BOSWELL, HELEN & HENRY	13-14-12 18 Acres W/2 NE/4 SE/4,LESS 2A SW COR Lot W 110' OF 10 CITY ACREAGE 01-13-10 01-13-10 0.96 Acres	97.23 38.67
BOSWELL, HELEN T & HENRY L	Lot 9 CITY ACREAGE 01-13-10 01-13-10 0.90 AGES	38.67
BOSWELL, HENRY & HELEN BOSWELL, HENRY & HELEN	Lot N1/2 1 Block 5 BLANKINSHIP ADDN 01-13-10 Lot N/2 E 50' OF 10 CITY ACREAGE 01-13-10 01-13-10	277.27 36.81
BOSWELL, PERNOLA	13-14-12 3.14 Acres N PT SW/4 NW/4 NE/4	83.85
BOSWELL, TOMMY	Lot PTS 12 & 17 CITY ACREAGE 36-12-10 36-12-10 1.44 Acres	82.04
BOWEN, URSULA H. BOWIE, JESSE JERRY & FRANCYNE	Lot 7 Block 52 SUBD LOT 3-8 & 14 BRADLEY SUB 06-13-09 07-12-09 1 Acres PT. NE/4 NE/4	145.94
BOWIE, JESSE JERRY & FRANCYNE	Lot 7 07-12-09 1 Acres SE PT. OF NE/4 NE/4	111.65
BRADLEY COUNTY ECONOMIC DEVELOP-	Lot 18, 19 & 20 BRADLEY SUB 06-13-09 2.06 Acres Lot 4 CITY ACREAGE 13-13-10 13-13-10 9.42 Acres WARREN INDUS-	256.73 445.00
MENT CORPORATION BRADLEY SQUARE LTD PARTNERSHIP	TRIAL PARK #2 Lot PT 1 CITY ACREAGE 32-12-09 32-12-09 2.52 Acres	6,719.92
BRADLEY SQUARE LTD PARTNERSHIP	Lot BUILDING ONLY CITY ACREAGE 32-12-09 32-12-09 BUILDING ONLY PT LOT 1	3,950.17
BRADLEY SQUARE LTD PARTNERSHIP	Lot BUILDING ONLY CITY ACREAGE 32-12-09 32-12-09 BUILDING ONLY PT LOT 1	1,381.73
BRADLEY, CHAD	12-12-09 IMP ONLY	544.30
BRADLEY, EULA MAE BRADLEY, RICHARD	Lot PT SW 1/4 NW1/4 31-14-10 PT SW1/4 NW1/4 HOUSE ONLY 34-12-10 0.4 Acres SW COR N/2 SE/4 NE/4	298.20 31.97
BRADLEY, THOMAS RAY	01-12-09 1 Acres PT SE COR SW/4 NE/4	337.69
BRASWELL, JOYCE AND ROQUE, ANGELA BRASWELL, JOYCE AND ROQUE, ANGELA	Lot 9 Block 2 VICTOR & JONES ADDN-WARREN 07-13-09 Lot 10 Block 2 VICTOR & JONES ADDN-WARREN 07-13-09	36.81 183.02
BRATTON, JIMMIE	Lot FRL 1-6 Block 50 BANKS	393.89
BRICE, MARY JANE AND HOLLEY, ADAM RYAN BRIGGS, DOROTHY R.	35-12-10 3 Acres PT E/2 SE/4 NE/4 COMMENCING AT THE NE CORNER OF SAID SOUTHEAST 1/4 OF THE NE 1/4 THE SOUTH 460 FT. THENCE WEST 660 FT. TO THE POINT OF BEGINNING THENCE CONTINUE SOUTH 200FT THENCE WEST 660FT THENCE NORTH 200FT THENCE EAST 660FT TO THE Lot 11 LESS N60' Block 29 ORIGINAL TOWN 06-13-09	99.80
BROUGHTON, MATTHEW & WHEELER, PATRICK	Lot 1-3 Block 2 BELLS #2 36-12-10	120.44
BROUGHTON, MYRTIE	24-14-12 3 Acres MOBILE HOME NE COR NW/4 SE/4	264.92
BRUMLEY, JAMES M BRYANT, BENSON WAYNE	Lot PT 14 CITY ACREAGE 07-13-09 07-13-09 16-13-09 34.8 Acres PT SW1/4 NW1/4	18.94 60.49
BRYANT, CAROLYN	27-15-09 MOBILE HOME ONLY ON NISEFORO CASTILLO ET AL, LAND	97.96
BRYANT, LELAND ET UX BURCH, JOSEPH NATHANIEL	Lot E 4' OF 14 CITY ACREAGE 32-12-09 32-12-09 35-13-11 4 Acres PT E/4 SW/4 NE/4-4.00AC	136.88
BURCH, JOSEPH NATHANIEL	35-13-11 15 Acres PT N/2 NE/4 SE/4-15.00AC	476.41
BURCH, JOSEPH NATHANIEL BURCH, JOSEPH NATHANIEL	35-13-11 1 Acres PT N/2 NE/4 SE/4 36-13-11 19 Acres PT S/2 SW/4 NW/4	171.29 270.48
BURCH, JOSEPH NATHANIEL	12-14-11 1.73 Acres PT S/2 SW SE MPDA COM NW COR SW SE GO S673.2' TH E871.2' TO POB TH S258.72' E290.4' N258.72' TH W290.4'	2.21
BURCH, JOSEPH NATHANIEL	TO POB 12-14-11 1.74 Acres PT S/2 SE W OF RD MPDA COM NW COR SW SE GO S673.2' E11616.6' TO POB TH S258.72' E290.4' N258.72' W290.4'	52.27
BURCH, RONALD	TO POB 12-14-11 74.15 Acres E RD N/2 NE/4-35.23 PT SE/4 NE/4-38.92AC	173.49
BURCH, RONALD D	07-14-10 39.47 Acres FRL W/2 SW/4 NW/4 AND FRL W/2 NW/4 SW/4 19.84AC	57.00
BURCH, RONALD D	01-14-11 12.04 Acres PT E/2 SW/4 SE/4	22.98
BURCH, RONALD D	12-14-11 13.75 Acres S/4 N/2 SW/4 SE/4-10.00AC; W RD PT NW/4 SE/4 SE/4-3.75AC	25.96
BURCH, RONALD D BURCH, RONALD DALE	Lot 1-3, 7-10 Block 109 CITY OF HERMITAGE 31-14-10 06-14-10 19.7 Acres FRL N/2 NW/4 SW/4	500.20 111.95
BURCH, RONALD DALE	06-14-10 59.36 Acres FRL S/2 NW/4 SW/4; FRL SW/4 SW/4	1,538.84
BURCH, RONALD DALE BURCH, RONALD DALE	06-14-10 30 Acres N/2 SE/4 SW/4; SW/4 SE/4 SW/4 12-14-11 0.55 Acres PT SW NE MPDA BEG AT NE COR OF SW	53.79
BOTOT, NOTALE BALL	NE S89*06'52"W AL N BNDRY 92.44' TO CTR OF GRAVEL RD TH S10*22'46"E525.95' TO E	2.00
BURCH, RONALD DALE	12-14-11 13.75 Acres N/4 SW/4 SE/4-10.00AC; W RD NW COR SE/4 SE/4-3.75AC	204.00
BURCH, RONALD DALE	12-14-11 18.84 Acres S 5.88 CHAINS SE/4 W RD-17.10A; PT S/2 SE/4 W OF RD 1.74AC	32.16
BURCH, RONALD DALE BURCH, RONALD DALE	12-14-11 25 Acres E RD 25AC SE/4 SE/4 Lot LOTS 1-6 ***SEE LEGAL*** Block 98 CITY OF HERMITAGE 31-14-10 BEGINNING AT THE SE CORNER OF LOTNO.1 IN BLOCK 98, OF HER-	407.50 25.03
	MITAGE, AND RUN NORTH 25 FEET FOR A POINT OF BEGINNING, THNCE NORTH 25 FEET THENCE WEST ACROSS LOTS 1-6 150FEET, THENCE EAST ACROSS LOTS 1-6 150FT TO POINT OF BEGINNING.	
BURCH, RONALD DALE	Lot LOTS 1-6 ****SEE LEGAL DESC.** Block 98 CITY OF HERMITAGE 31-14-10 BEGINNING AT THE SE CORNER IN BLOCK 98 IN THE TOWN OF HERMITAGE, RUN WEST 140 FT ACROSS LOTS 1-6 BLOCK 98, THENCE NORTH 25FT, THENCE EAST 140FT, THENCE SOUTH 25FT, BEING A PIECE OF LAND 25FT FRONT 140FT BACK ACROSSTHE SOUTH SIDE OF LOTS 1-6 IN BLOCK 98 I	887.38
BURCH, RONALD DALE BURCHAM, AARON WILLIAM AND PEACOCK, TABATHIA ANN	Lot 19 & N/2 20 Block 98 CITY OF HERMITAGE 31-14-10 Lot PT 23 CITY ACREAGE 06-13-09 06-13-09	33.72 629.05
BURKHART, MICHAEL AND KIMBERLY	Lot NE CORNER 17 Block 2 RICHARDSON ADDN-WARREN 01-13-10 0.64 Acres COMMENCING AT THE NE CORNER OF LOT 17 BLOCK 2	25.03
BURKS, TIMOTHY DEXTER AND TYLER RENAE	10-12-10 1.64 Acres SW/4	413.99
BURNETT, HURLEY BURNETT, HURLEY ET UX BURNS, AUSTIN BLAKE AND PHILLIPS,	Lot N1/3 OF 8 & 9 Block 9 LINCOLN PARK ADDN-WARREN 08-13-09 Lot S/2 6 & 7 Block 9 LINCOLN PARK ADDN-WARREN 08-13-09 Lot 21 Block 26 ORIGINAL TOWN 31-12-09	17.60 26.28 60.97
BURNS, OSCAR T. ET UX	29-15-10 1 Acres PT NW COR E1/2 NW1/4 NE1/4	35.34
BURSON, KELLY LEE AND MELISSA JANE	17-15-10 80 Acres SE/4 NE/4- AND NE1/4 SE1/4	2,577.57
BURTON, GERALD D. ET UX BURTON, TED & LUCILLE	Lot PT 6 & 9 Block 1 GANNAWAY ADDN 05-13-09 Lot 2 GORDON BRYANT RIVERSIDE 15-13-09 0.39 Acres LBR W/2	1,153.14
BUSSEY, SUE BRADFORD	NW/4 08-13-10 36 Acres ALL PT SW/4 NW/4 LYING N OF HWY 4-25AC; ALL	61.88
BUTLER, FRANCINE	PT SW/4 NW/4 LYING S OF HWY 4-11AC Lot 5 Block 1 CULBREATH & PIERCE 01-13-10	102.48
BYES, CHARLES A & TINA R	Lot W/2 OF 6 CITY ACREAGE 32-12-09 32-12-09	57.25
BYRD, LLOYD BYRD, LLOYD	03-15-11 1 Acres N RD W/2 SE/4 SE/4 09-15-11 9 Acres PT SW/4 NW/4	204.57 17.57
BYRD, RICHARD	08-15-11 9 Acres PT SW/4 NW/4 08-15-11 20.63 Acres NE/4 SE/4	35.70
BYRD, RICHARD	08-15-11 1.41 Acres BEG AT THE NE CORNER OF THE NE1/4 OF THE SE1/4	5.45
BYRD, WILLIE CHARLES	09-15-11 9 Acres PT SW/4 NW/4 - W/MH	68.70
BYRD. LLOYD CAASTLEBERRY, JOHN & SUSAN	08-15-11 19.37 Acres NE 1/4 SE 1/4 SE 1/4 NE 1/4 30-13-10 21.09 Acres PT FR S/2 SW/4	35.04 42.57
CADE, MICHAEL R	34-13-10 39.27 Acres PT SE/4 NE/4	556.48
CADE, MICHAEL R & JEANIE A	34-13-10 MOBILE HOME Lot PT 5 CITY ACREAGE 06-13-09 06-13-09 0.19 Acres	108.11 57.25
CADE, MICHAEL R & JEANIE A	Lot S 55' OF 5 CITY ACREAGE 06-13-09 06-13-09 0.27 Acres	57.25
CADE, MICHAEL R & JEANIE A CADE, MICHAEL R & JEANIE A	Lot 6 CITY ACREAGE 06-13-09 06-13-09 0.18 Acres Lot W PT 7 CITY ACREAGE 06-13-09 06-13-09	531.16 573.92
CALBERT, JOE & JERRY	Lot PT 1 CITY ACREAGE 32-12-09 32-12-09 3.42 Acres	334.17
CALBERT, JOE & JERRY	Lot BUILDING ONLY CITY ACREAGE 32-12-09 32-12-09 BUILDING ONLY PT LOT 1 SE ARK HOUSING LAND	124.77
CALBERT, PATRICIA CALDWELL, JAMIE	Lot PT 2 CITY ACREAGE 32-12-09 32-12-09 Lot 63 & 64 MITCHAM LANDING (IMP ONLY) 34-16-12 MOBILE HOME ONLY MITCHAM LANDING LOT #63 & 64	57.25 23.49
CALHOUN, ANGELA MICHELLE	Lot 15 Block 2 CLOVERDALE 04-13-09	788.26
CALLUM, DOROTHY ANN ET AL CALLUM, EARNEST	17-15-09 9 Acres SE/4 NE/4 NW/4, LESS 1A 17-15-09 3.8 Acres PT E1/2 SE1/4 NW1/4	19.50 118.83
CALLUM, EARNEST EUGENE	30-15-09 9.9 Acres FRL NE1/4 NE1/4 NW1/4	51.69

Owner CALLUM, ERNEST & MILDRED DAVIS	Legal Description 17-15-09 3.8 Acres PT SE/4 NW/4 (PT OF 38 ACRES)	Amoun 7.9
CALLUM, ERNEST & MILDRED DAVIS	17-15-09 5.7 Acres PT SE/4 NW/4 (PT OF 38 ACRES)	17.5
CALLUM, ERNEST & MILDRED DAVIS	17-15-09 28.5 Acres PT NE/4 SW/4 (PT OF 38 ACRES)	65.1
CALLUM, ERVIN C. ET UX	17-15-09 20 Acres E/2 SW/4 NE/4	29.0
CALLUM, EUGENE CALLUM, JAMES & GERALDINE	17-15-09 10 Acres NW1/4 SW1/4 NE1/4 Lot 1 Block 26 BALDWINS SUB 31-12-09	53.2
CALLUM, JAMES E. ET UX	Lot 27 Block 2 BELAIRE SUB 01-13-10	528.0
CALLUM, JOSEPH C. JR. ET UX	31-14-09 20 Acres N1/2 NE1/4 NE1/4	28.4
AMDEN, LAWRENCE LOGAN & CASSIE IARIE	17-15-10 6 Acres PT W1/2 NW1/4 NE1/4	592.2
CAMP (FRANKLIN CREEK HUNTING CLUB,	25-12-10 BUILDING ONLY - NW/4 NW/4	16.1
CAMP (HARROD HUNTING CLUB)	28-16-11 CAMP ONLY PT SE/4 SW/4	35.3
CAMP (HINES HUNTING CLUB # 12)	36-15-11 BLDG ON PLUM CREEK LAND	55.0
CANDIDO, PABLO	Lot 14 Block 7 HAMILTON ESTATE 06-13-09	342.8
CAPLES, CAVAUNNA CARGILE. JORDAN BLAKE	Lot 5 Block 2 BELAIRE SUB 01-13-10 Lot PT 12 CITY ACREAGE 31-12-09 31-12-09 0.39 Acres	475.4 530.5
CARLOS, ALEXANDER MANDEZ	CITY ACREAGE 07-13-09 07-13-09 MOBILE HOME ONLY BRADCO MH PARK	80.8
CARMONA, BLANCO	CITY ACREAGE 07-13-09 07-13-09 MOBILE HOME ONLY, BRADCO PARK #19	70.2
CARR, J.T. CARROLL, JAMES & SHERRIE	02-13-10 MOBILEHOME ONLY ON TRAVIS CARR LAND 32-12-09 0.88 Acres	163.9 77.7
CARROLL, JAMES & SHERRIE F	Lot PT 29 & PT 31 Block 7 GANNAWAY ADDN 05-13-09 S/2 OF LOTS 29 & 31	252.4
CARTER OUTDOOR ADVERTISING	Lot PT 13 CITY ACREAGE 06-13-09 06-13-09	290.1
CARTER, BRANDON & JESSICA GONZALEZ	23-12-10 16 Acres E1/2 SW1/4 SW1/4	44.5
CARTER, DAVID CARTER, JOHN DAVID & LAVERNE JOHN-	Lot 9 EARL REYNOLDS LONGVIEW #3 24-15-09 PT SE SE Lot 10 EARL REYNOLDS LONGVIEW #3 24-15-09 MOBILE HOME LOT	153.2 179.7
SON CARTER	10	
CASARRUBIAS, DIOSCORO TORRES CASARRUBIAS, MARCOS ANTONIO TORRES		296.9 1,279.5
ND FILOGONIO, CASE, BRYAN & LAUREN	THE SE/4 COMMENCING AT THE NE CORNER OF SAID NE/4 OF SE/4 09-13-10 15 Acres NE1/4 NE1/4	1,471.3
CASH, ANNA	CITY ACREAGE 07-13-09 07-13-09 MOBILE HOME ONLY BRADCO MH PARK- LOT #32	28.7
ASTLEBERRY, CLINT RYAN	30-13-10 12.32 Acres S 12.32A SE1/4 SE1/4	31.1
ASTLEBERRY, CLINT RYAN	31-13-10 11.5 Acres PT NE/4 NE/4	24.9
ASTLEBERRY, CLINT RYAN ASTLEBERRY, CLINT RYAN	31-13-10 4.08 Acres PT NE/4 NE/4 31-13-10 16 Acres N PT NE/4 NE/4	10.4 458.5
ASTLEBERRY, EDGAR	31-13-10 TO AGREE N FT NE/4 NE/4 31-13-10 14.44 Acres LOT 3 PT W1/2 NE1/4	430.3
ASTLEBERRY, JOHN & SUSAN	31-13-10 8 Acres PT E/2 NE/4 W. OF RD	24.6
ASTLEBERRY, JOHN & SUSAN	Lot 19-24 Block 88 CITY OF HERMITAGE 31-14-10 LOTS 19-24 BLK 88	393.0
CASTLEBERRY, JOHN BART AND MINDY CASTLEBERRY, JOHN EDGAR	CITY ACREAGE 07-13-09 07-13-09 0.8 Acres PT NW SW 31-13-10 14.43 Acres LOT 2 PT E1/2 SW1/4 NE1/4	386.2
ASTLEBERRY, JOHN EDGAR ASTLEBERRY, PAUL	31-13-10 14.43 Acres LOT 2 PT E1/2 SW1/4 NE1/4 31-13-10 4 Acres PT E/2 NE/4	729.7
CASTLEBERRY, PAUL	31-13-10 14.43 Acres LOT 4 NW1/4 NE1/4	41.5
CASTLEBERRY, PAUL D	31-13-10 8.25 Acres LOT 1 SW/4 NE/4	353.1
ASTLEBERRY, PAUL D.	31-13-10 14.43 Acres LOT 5 PT NW/4 NE/4	44.9
ASTLEBERRY, PAUL D. ATER, BRIAN RAY AND KERI RENEE	31-13-10 6.19 Acres LOT 7-W 7/8 NE/4 SW/4 33-13-10 1 Acres PT NE/4 NE/4	9.6
HARICATA, CRISTOBAL & RODRIGUEZ,	Lot 20 Block 48 ORIGINAL TOWN 06-13-09	363.9
ADIRA HARLES, MICKI ET AL	Lot PT 19 CITY ACREAGE 06-13-09 06-13-09 0.02 Acres	38.7
HARLES, WESLEY ET UX	Lot PT 19 CHT ACREAGE 06-13-09 06-13-09 0.02 Acres Lot PT 12 CITY ACREAGE 05-13-09 05-13-09	414.6
CHAVEZ, ALEJANDRO & VALENCIA, NADIA	Lot PT 1 & PT 2 Block 1 MEEK ADDN-WARREN 05-13-09 W 52.5'LOT 2, PTLOT 1	218.9
CHEATHON, KATHRYN ANN MORRIS	Lot 1 Block 3 BUTLERS ADDN 06-13-09	70.3
CHERRY, STEPHEN PAUL	Lot PT 1 CITY ACREAGE 07-13-09 07-13-09	56.6
CHILDS, BARBARA & MILLER, VERONICA	Lot N PT 4 36-12-10 1.14 Acres PT NE NE	52.8
CHILDS, BOBBIE SUE	32-13-11 1 Acres PT SW/4 NE/4	342.3
CHILDS, CLAUDIE & FELECIA CHILDS. JULIANN	CITY ACREAGE 06-13-09 06-13-09 160' X 104' 1/3 ACRE 13-14-12 10.41 Acres PT S/2 SW/4	493.9
CHILDS, JULIANN	13-14-12 15.64 Acres N BR NW/4 SE/4	25.2
CHILDS, LARON & GEORGIA RUSSEL	13-14-12 1 Acres PT E1/2 SE1/4 NE1/4	23.4
CHILDS, WILLIE LEE ET UX	Lot 2 & N/2 4 Block 1 BLANKINSHIP ADDN 01-13-10	123.0
CHURCH ANTIOCH BAPTIST CHURCH, ANTIOCH BAPTIST	21-16-09 3 Acres SOUTHEAST CORNER OF THE SW1/4 OF THE SW1/4 21-16-09 0.67 Acres SW COR SE/4 SW/4	6.1 29.7
CHURCH, PRIMERA IGLESIA	HERMITAGE CITY 06-15-10 06-15-10 IMPROVEMENT ONLY SITS ON	520.6
CLANTON, SCOTT AUTO REPAIR	801-00052-001E 04-17-11 BUILDING ONLY PT SW SE	112.0
ELARK, BILLY JR	30-13-09 #5 - BUILDING ONLY ON CARMAL DEER CLUB LAND	82.1
CLARK, JASON	01-13-10 3.34 Acres NW1/4 NW1/4	231.2
LIFTON, KARLOS B ADN FENETRIA S LIFTON, KEIFORNE ET AL	Lot 3 Block 2 BELAIRE SUB 01-13-10 Lot 26 Block 2 BLANKINSHIP ADDN 01-13-10	303.2 132.9
CLOUD PEAK LAW FIRM TRUSTEE FOR EFFCO TRUST	14-13-10 0.92 Acres PT W1/4 SE1/4 NE1/4	2.8
COATS, JOSHUA JAMES	15-15-12 7.1 Acres PT E/2 NW/4 SE/4	11.5
COBB, LILLIE	Lot 17 BEASLEY ADDN 06-13-09	38.6
CODDINGTON, ROGER GAIL & PATSY DIANNE	Lot 7-18 Block 69 BANKS	221.1
COFFMAN, JEFF (CONTRACT TO SELL CONNIE AND LEAH V	Lot 1-2 Block 147 BANKS	109.3
COFFMAN, JEFF (CONTRACT TO SELL CONNIE VIA AND LEA	Lot ALL Block 146 BANKS	20.6
OLEMAN, JAMES E	Lot N SIDE LOT 19 CITY ACREAGE 32-12-09 32-12-09	57.2
COLEN, MARTHA ANN	30-12-09 10.28 Acres PT SW/4 SE/4	25.3
COLEN, MARTHA ANN COLEN, VIVIAN J	Lot 7 Block 5 GANNAWAY ADDN 05-13-09 Lot E/2 OF 1 CITY ACREAGE 31-12-09 31-12-09	75.8 186.2
OLEN, VIVIAN J	Lot W1/2 OF 1 CITY ACREAGE 31-12-09 31-12-09	29.3
OLEN, VIVIAN J	Lot PT 43 CITY ACREAGE 32-12-09 32-12-09	57.2
COLLINS, ANTONIO	32-13-11 4 Acres MOBILE HOME SW COR SW/4 NE/4 WITH MOBILE HOME	606.7
COLLINS, ANTONIO	Lot PT 1 Block 22 ORIGINAL TOWN 31-12-09	216.4
COLVIN, VERNON & ANNETTE	Lot 25 Block 48 ORIGINAL TOWN 06-13-09	307.0
OLVIN, VERNON & ANNETTE OLVIN, VERNON & ANNETTE	Lot 9 Block 52 ORIGINAL TOWN Lot 10 Block 52 ORIGINAL TOWN	397.9
OLVIN, VERNON & ANNETTE	Lot 11 Block 1 SPLAWN ADDN-WARREN 05-13-09	528.0
OLVIN, VERNON ET UX	Lot PT 10, 11 & 12 Block 1 ORIGINAL TOWN 05-13-09 S 45' LOT 11 & 12 S 45' E1/2 OF LOT 10	324.8
OLVIN, VERNON ET UX	Lot 22 Block 26 ORIGINAL TOWN 31-12-09	350.9
OLVIN, VERNON ET UX	Lot PT. 2 Block 36 ORIGINAL TOWN 05-13-09 PT LOT 2-M 55'	288.3
OLVIN, VERNON ET UX OLVIN, VERNON ET UX	Lot 6 Block 45 ORIGINAL TOWN 05-13-09 Lot 12 Block 1 SPLAWN ADDN-WARREN 05-13-09	242.4 511.9
OLVIN, VERNON ET UX	Lot 12 Block 1 SPLAWN ADDIN-WARKEN 05-13-09 Lot PT 6 CITY ACREAGE 31-12-09 31-12-09 70' X 420' PT LOT 6	124.1
OLVIN, VERNON H. ET UX	Lot S 100' 1-4 Block 8 ORIGINAL TOWN 05-13-09 (200' X 100')	1,933.1
OLVIN, VERNON H. ET UX	Lot 13 Block 30 ORIGINAL TOWN 06-13-09	288.9
ONE, CHARLES & DAVIS, LOIS	32-13-11 1 Acres	46.6
ONTRERAS, DANIEL	MEEK ADDN-WARREN 05-13-09 MOBILE HOME ONLYY SPACE #2 - MYRTLE TR PARK MEEK ADDN	20.0
CONTRERAS, DANIEL	CITY ACREAGE 07-13-09 07-13-09 MOBILE HOME ONLY BRADCO MH PARK- LOT #18	39.9
DON'T DE DAO OU DADO DODDIOUEZA	Lot PT 10 & PT 11 PRIMMS ADDN 07-13-09 S/2 LOT 10; N 36-2/3' LOT	61.6
CONTRERAS, GILDARDO RODRIGUEZ &	111	
ORTEGA, GARCIA VIR		20.0
	MEEK ADDN-WARREN 05-13-09 MOBILE HOME ONLY MYRTLE MH PARK LOT 33 MEED ADDN 20-16-09 HOUSE ONLY - JASPER GREEN LAND	20.0

ember 22, 2023	Legal Description	Amount
COOPER, PAUL E.	Lot 5 1ST ADDN PONDEROSA PINES 10-13-10 PT NE NW	528.36
CORKER, PAUL & CYNTHIA CORKER, ROBERT ET UX	23-13-10 MH ONLY ON LLOYD CORKER LAND 1994 14 X 70 16-14-09 20 Acres S1/2 SW1/4 NE1/4	42.69 36.93
CORZA, WENSES CHAVEZ & JULISSA PENA	Lot 3 BAR-DEL SUB 06-13-09	101.34
COTHAM, TAMMIE AND SHIRLEY	22-15-09 0.53 Acres A PARCEL OF LAND LOCATED IN PART OF THE SW1/4 OF THE NE1/4 BEGINNING AT A POINT THAT IS 314.91 FT SOUTH OF AND 638.55 F EAT OF THE NW CORNER OF THE SAID SW1/4 OF THE NE1/4	74.97
COULTER, MICHAEL A SR AND COULTER, REGINA G	12-15-12 16 Acres MOBILE HOME LESS 4A NE COR N/2 NW/4 SE/4	80.67
COUNTRYMAN, JEREMIAH COX, HENRY AND TANGELA	04-14-11 1 Acres PT SE/4 SE/4 Lot W/2 OF 16 CITY ACREAGE 31-12-09 31-12-09 0.5 Acres	35.34 1,281.47
COX, KAYLA JEAN & GIST, QUINN JAMES	34-14-10 10 Acres SW1/4 NW1/4 NW1/4	19.49
CRANFORD, EMMA FAY ET VIR CRAWFORD, ALVIN	16-14-09 19.33 Acres PT S/2 SW/4 NW/4 & PT SE/4 NW CITY ACREAGE 01-13-10 01-13-10 MOBILE HOME ONLY ALICE	51.07 142.84
CRAWFORD, MARION	CRAWFORD LAND Lot 20 BELLS SUB OF WILSON ADDN 06-13-09	38.67
CRAWFORD, MARION	Lot 11 CITY ACREAGE 01-13-10 01-13-10 1 Acres LOT 11, SUB'D SE SE. 01-13-10	38.67
CREEKWOOD PLACE LTD PARTNERSHIP	Lot 1 & PT 3 CITY ACREAGE 31-12-09 31-12-09 3.99 Acres	17,762.40
CRESWELL, JOHN	Lot PT. 10 Block 26 ORIGINAL TOWN 31-12-09 54' OF S SIDE OF LOT 10	391.16
CRITCHLOW, DAVID CROSS, DEBRA AND MCKIEVER, W.J.	Lot 1 Block 5 BELAIRE SUB 01-13-10 Lot 4-6 Block 99 CITY OF HERMITAGE 31-14-10	57.25 336.65
CROSS, MELODY L	Lot 6 & 12 CITY ACREAGE 31-12-09 31-12-09 1 Acres	730.12
CRUTCHFIELD, LAUREN CURRY, CONSTANCE	01-12-09 MH ONLY SIT ON BRADLEYS LAND 24-14-10 1 Acres PT NW/4 NW/4	523.27 35.34
CURRY, JERRY LYNN ET AL	34-13-10 7.83 Acres PT SW NW	199.64
DANIEL, JAMES JR. & GLORIA DANIEL, MARY FRANCIS	Lot 4 & S1/2 3 Block 5 BLANKINSHIP ADDN 01-13-10 Lot PT 1 CITY ACREAGE 01-13-10 01-13-10 0.26 Acres SUB'D SE/4	202.93
DANIEL, RICHARD H	NE/4 1-13-10 PT LOT 1 75'X150' Lot 5 FIKE & HOLLINGSWORTH 06-13-09	101.96
DANIEL, RICHARD H	Lot 6 FIKE & HOLLINGSWORTH 06-13-09	247.43
DANIELS, MACHAELA BUTLER	Lot 1A CITY ACREAGE 06-13-09 06-13-09 FISH CADDY 12-15-12 5 Acres NW COR NW1/4 SW1/4	751.71
DANLEY, BARBARA DANLEY, HENRY & KATY	13-12-10 12.3 Acres NW COR NW 1/4 SW 1/4 13-12-10 12.3 Acres PT SW1/4 SW1/4	753.43 1,260.95
DANLEY, HENRY & KATY	13-12-10 BLDG ONLY ON PT SW1/4 SW1/4	461.78
DANLEY, HENRY EDWARD AND KATY DAVIS, BEARTHER	Lot PT E1/2 2 Block 2 GANNAWAY ADDN 05-13-09 33-13-11 1 Acres PT W/4 NE/4 SW/4	742.42 145.90
DAVIS, BOBBY & NETTIE	04-14-11 MOBILE HOME ONLY RON HOSKINS LAND	143.09
DAVIS, BOBBY ETAL DAVIS, BOBBY JOE & NETTIE FAYE	03-14-11 1 Acres PT W/2 SW/4 NW/4 04-14-11 1.99 Acres E RD PT FRL SW/4 NW/4	35.34 141.95
DAVIS, CAROLYN ETAL	04-14-11 32.5 Acres CAROLYN DAVIS 1/5 INT., LANESIA DAVIS 1/10INT., MYRON DAVIS 1/10INT., LEO DAVIS 1/5 INT., LEIN DAVIS 1/5INT., NORA B DAVIS 1/5INT. PT SE/4 SE/4	143.92
DAVIS, EDWARD W, WELLS, CARRIE & DAVIS, MYRA	16-12-09 1 Acres PT E/2 SE/4 NW/4	332.20
DAVIS, GREGORY D. & KENYETTA DAVIS, HOWARD M.	Lot 3 Block 2 J.E. MARTIN 31-12-09 MOBILE HOME 31-14-11 MOBILE HOME ONLY-IRA PURIFOY- LAND-4AC NW COR	38.67 38.16
	SW/4 NW/4	
DAVIS, JAMES EARL DAVIS, JEMIE	Lot 10 Block 4 BUTLERS ADDN 06-13-09 03-14-11 19.26 Acres PT FRL NW/4 NW/4	38.67 204.21
DAVIS, JEREMY & AMY	17-13-11 1.2 Acres PT W/2 SW/4 NW/4 SE/4	20.26
DAVIS, KERRY & GEORGE DAVIS, KERRY & GEORGE	Lot PT 10, 11 & 12 PINE ACRES SUB 01-13-10 0.62 Acres Lot 1L - W/MH CITY ACREAGE 01-13-10 01-13-10 1.41 Acres , SUB'D	113.01 38.67
DAVIS, KERRY AND TATE, LAKESHIA	SW/4 NE/4-WARREN Lot PT. 1 Block 27 ORIGINAL TOWN 31-12-09 PT. 1 (150'X225')	649.59
DAVIS, KIMBERLY	04-14-11 MOBILE HOME ONLY ON PT E/2 SW/4 SE/4	141.54
DAVIS, LEO & LINCHESTER	04-14-11 1.5 Acres W RD FRL NW/4 NW/4	46.62
DAVIS, MARIAN ETAL DAVIS, MELISSA	13-14-12 1 Acres 1AC NE COR SE/4 NE/4 Lot PT 11 CITY ACREAGE 32-12-09 32-12-09	35.34 47.95
DAVIS, MERCY	04-14-11 MYRTLE DAVIS LAND, IMP ONLY 17-15-09 10 Acres SW/4 SW/4 NE/4	27.44
DAVIS, MILDRED DAVIS, MYRA	16-12-09 MOBILE HOME ONLY ON DONALD W DAVIS LAND	21.24 178.06
DAVIO BANOY	03-14-11 1.31 Acres PT NW/4 SW/4 NW/4	40.44
DAVIS, PANSY	00 44 44 0 A DT W/O OW/A NIN/A	42.11
DAVIS, PANSY DAVIS, PANSY DAVIS, SABRINA	03-14-11 2 Acres PT W/2 SW/4 NW/4 Lot 8 Block 2 BELAIRE SUB 01-13-10	57.91 69.75
DAVIS, PANSY DAVIS, SABRINA DAVIS, SALLY CAMPBELL ET AL	Lot 8 Block 2 BELAIRE SUB 01-13-10 Lot E47' OF 49 CITY ACREAGE 31-12-09 31-12-09	57.91 69.75 57.25
DAVIS, PANSY DAVIS, SABRINA	Lot 8 Block 2 BELAIRE SUB 01-13-10	57.91 69.75
DAVIS, PANSY DAVIS, SABRINA DAVIS, SALLY CAMPBELL ET AL DAVIS, SALLY ET VIR	Lot 8 Block 2 BELAIRE SUB 01-13-10 Lot E47' OF 49 CITY ACREAGE 31-12-09 31-12-09 Lot PT 6 CITY ACREAGE 31-12-09 31-12-09	57.91 69.75 57.25 452.49
DAVIS, PANSY DAVIS, SABRINA DAVIS, SALLY CAMPBELL ET AL DAVIS, SALLY ET VIR DAVIS, SANDRA GAIL	Lot 8 Block 2 BELAIRE SUB 01-13-10 Lot E47' OF 49 CITY ACREAGE 31-12-09 31-12-09 Lot PT 6 CITY ACREAGE 31-12-09 31-12-09 33-13-11 0.5 Acres SW COR NW/4 SW/4 WITH MOBILE HOME Lot PT 1 & 2 Block 49 ORIGINAL TOWN 06-13-09 S70' LOT 1 & 20'E&	57.91 69.75 57.25 452.49 271.27
DAVIS, PANSY DAVIS, SABRINA DAVIS, SALLY CAMPBELL ET AL DAVIS, SALLY ET VIR DAVIS, SANDRA GAIL DAVIS, TIMOTHY AND LAVONICA DAWKINS, DONNIE FRED & BARBARA LEE AND KEE, MICHAE DAWKINS, JEREMY	Lot 8 Block 2 BELAIRE SUB 01-13-10 Lot E47' OF 49 CITY ACREAGE 31-12-09 31-12-09 Lot PT 6 CITY ACREAGE 31-12-09 31-12-09 33-13-11 0.5 Acres SW COR NW/4 SW/4 WITH MOBILE HOME Lot PT 1 & 2 Block 49 ORIGINAL TOWN 06-13-09 S70' LOT 1 & 20'E& WX70' LOT 2 Lot 4 LESS N60' Block 4 RICHARDSON ADDN-WARREN 01-13-10 17-12-09 0.75 Acres PT OF NE/4 SE/4	57.91 69.75 57.25 452.49 271.27 113.11 111.87
DAVIS, PANSY DAVIS, SABRINA DAVIS, SALLY CAMPBELL ET AL DAVIS, SALLY ET VIR DAVIS, SANDRA GAIL DAVIS, TIMOTHY AND LAVONICA DAWKINS, DONNIE FRED & BARBARA LEE AND KEE, MICHAE	Lot 8 Block 2 BELAIRE SUB 01-13-10 Lot E47' OF 49 CITY ACREAGE 31-12-09 31-12-09 Lot PT 6 CITY ACREAGE 31-12-09 31-12-09 33-13-11 0.5 Acres SW COR NW/4 SW/4 WITH MOBILE HOME Lot PT 1 & 2 Block 49 ORIGINAL TOWN 06-13-09 S70' LOT 1 & 20'E& WX70' LOT 2 Lot 4 LESS N60' Block 4 RICHARDSON ADDN-WARREN 01-13-10	57.91 69.75 57.25 452.49 271.27 113.11 111.87
DAVIS, PANSY DAVIS, SABRINA DAVIS, SALLY CAMPBELL ET AL DAVIS, SALLY ET VIR DAVIS, SANDRA GAIL DAVIS, TIMOTHY AND LAVONICA DAWKINS, DONNIE FRED & BARBARA LEE AND KEE, MICHAE DAWKINS, JEREMY DE ANDRADE, JHONATAN GOMES DE ARAUJO, HENRIQUE DE ARMOND, ELIZABETH CAROL	Lot 8 Block 2 BELAIRE SUB 01-13-10 Lot E47' OF 49 CITY ACREAGE 31-12-09 31-12-09 Lot PT 6 CITY ACREAGE 31-12-09 31-12-09 33-13-11 0.5 Acres SW COR NW/4 SW/4 WITH MOBILE HOME Lot PT 1 & 2 Block 49 ORIGINAL TOWN 06-13-09 S70' LOT 1 & 20'E& WX70' LOT 2 Lot 4 LESS N60' Block 4 RICHARDSON ADDN-WARREN 01-13-10 17-12-09 0.75 Acres PT OF NE/4 SE/4 Lot SE PT 1 Block 22 ORIGINAL TOWN 31-12-09 Lot 2 Block 2 SPLAWN ADDN-WARREN 05-13-09 Lot 5 Block 1 RIDGEWOOD ADDN-WARREN 05-13-09	57.91 69.75 57.25 452.49 271.27 113.11 111.87 106.01 57.25 57.25 1,261.66
DAVIS, PANSY DAVIS, SABRINA DAVIS, SALLY CAMPBELL ET AL DAVIS, SALLY ET VIR DAVIS, SANDRA GAIL DAVIS, TIMOTHY AND LAVONICA DAWKINS, DONNIE FRED & BARBARA LEE AND KEE, MICHAE DAWKINS, JEREMY DE ANDRADE, JHONATAN GOMES DE ARAUJO, HENRIQUE	Lot 8 Block 2 BELAIRE SUB 01-13-10 Lot E47' OF 49 CITY ACREAGE 31-12-09 31-12-09 Lot PT 6 CITY ACREAGE 31-12-09 31-12-09 33-13-11 0.5 Acres SW COR NW/4 SW/4 WITH MOBILE HOME Lot PT 1 & 2 Block 49 ORIGINAL TOWN 06-13-09 S70' LOT 1 & 20'E& WX70' LOT 2 Lot 4 LESS N60' Block 4 RICHARDSON ADDN-WARREN 01-13-10 17-12-09 0.75 Acres PT OF NE/4 SE/4 Lot SE PT 1 Block 22 ORIGINAL TOWN 31-12-09 Lot 2 Block 2 SPLAWN ADDN-WARREN 05-13-09	57.91 69.75 57.25 452.49 271.27 113.11 111.87 106.01 57.25
DAVIS, PANSY DAVIS, SABRINA DAVIS, SALLY CAMPBELL ET AL DAVIS, SALLY ET VIR DAVIS, SANDRA GAIL DAVIS, TIMOTHY AND LAVONICA DAWKINS, DONNIE FRED & BARBARA LEE AND KEE, MICHAE DAWKINS, JEREMY DE ANDRADE, JHONATAN GOMES DE ARAUJO, HENRIQUE DE ARMOND, ELIZABETH CAROL	Lot 8 Block 2 BELAIRE SUB 01-13-10 Lot E47' OF 49 CITY ACREAGE 31-12-09 31-12-09 Lot PT 6 CITY ACREAGE 31-12-09 31-12-09 33-13-11 0.5 Acres SW COR NW/4 SW/4 WITH MOBILE HOME Lot PT 1 & 2 Block 49 ORIGINAL TOWN 06-13-09 S70' LOT 1 & 20'E& WX70' LOT 2 Lot 4 LESS N60' Block 4 RICHARDSON ADDN-WARREN 01-13-10 17-12-09 0.75 Acres PT OF NE/4 SE/4 Lot SE PT 1 Block 22 ORIGINAL TOWN 31-12-09 Lot 2 Block 2 SPLAWN ADDN-WARREN 05-13-09 Lot 5 Block 1 RIDGEWOOD ADDN-WARREN 05-13-09 Lot 6 Block 1 RIDGEWOOD ADDN-WARREN 05-13-09	57.91 69.75 57.25 452.49 271.27 113.11 111.87 106.01 57.25 57.25 1,261.66 88.23
DAVIS, PANSY DAVIS, SABRINA DAVIS, SALLY CAMPBELL ET AL DAVIS, SALLY ET VIR DAVIS, SANDRA GAIL DAVIS, TIMOTHY AND LAVONICA DAWKINS, DONNIE FRED & BARBARA LEE AND KEE, MICHAE DAWKINS, JEREMY DE ANDRADE, JHONATAN GOMES DE ARAUJO, HENRIQUE DE ARMOND, ELIZABETH CAROL DE ARMOND, SHARON ET AL DE LEON, ANGEL JR	Lot 8 Block 2 BELAIRE SUB 01-13-10 Lot E47' OF 49 CITY ACREAGE 31-12-09 31-12-09 Lot PT 6 CITY ACREAGE 31-12-09 31-12-09 33-13-11 0.5 Acres SW COR NW/4 SW/4 WITH MOBILE HOME Lot PT 1 & 2 Block 49 ORIGINAL TOWN 06-13-09 S70' LOT 1 & 20'E& WX70' LOT 2 Lot 4 LESS N60' Block 4 RICHARDSON ADDN-WARREN 01-13-10 17-12-09 0.75 Acres PT OF NE/4 SE/4 Lot SE PT 1 Block 22 ORIGINAL TOWN 31-12-09 Lot 2 Block 2 SPLAWN ADDN-WARREN 05-13-09 Lot 5 Block 1 RIDGEWOOD ADDN-WARREN 05-13-09 Lot 6 Block 1 RIDGEWOOD ADDN-WARREN 05-13-09 28-12-09 10.16 Acres PT SE SW MPDA BEG SW N00* W213.86' N51*E329.36' N56* E318.60' S49*E367.22' S71* E135.87' S48*E222.26'W1049.81 Lot W PT. 19 CITY ACREAGE 31-12-09 31-12-09 0.47 Acres	57.91 69.75 57.25 452.49 271.27 113.11 111.87 106.01 57.25 57.25 1,261.66 88.23 777.29
DAVIS, PANSY DAVIS, SABRINA DAVIS, SALLY CAMPBELL ET AL DAVIS, SALLY ET VIR DAVIS, SANDRA GAIL DAVIS, TIMOTHY AND LAVONICA DAWKINS, DONNIE FRED & BARBARA LEE AND KEE, MICHAE DAWKINS, JEREMY DE ANDRADE, JHONATAN GOMES DE ARAUJO, HENRIQUE DE ARMOND, ELIZABETH CAROL DE ARMOND, SHARON ET AL	Lot 8 Block 2 BELAIRE SUB 01-13-10 Lot E47' OF 49 CITY ACREAGE 31-12-09 31-12-09 Lot PT 6 CITY ACREAGE 31-12-09 31-12-09 33-13-11 0.5 Acres SW COR NW/4 SW/4 WITH MOBILE HOME Lot PT 1 & 2 Block 49 ORIGINAL TOWN 06-13-09 S70' LOT 1 & 20'E& WX70' LOT 2 Lot 4 LESS N60' Block 4 RICHARDSON ADDN-WARREN 01-13-10 17-12-09 0.75 Acres PT OF NE/4 SE/4 Lot SE PT 1 Block 22 ORIGINAL TOWN 31-12-09 Lot 2 Block 2 SPLAWN ADDN-WARREN 05-13-09 Lot 5 Block 1 RIDGEWOOD ADDN-WARREN 05-13-09 Lot 6 Block 1 RIDGEWOOD ADDN-WARREN 05-13-09 28-12-09 10.16 Acres PT SE SW MPDA BEG SW N00* W213.86' N51*E329.36' N56* E318.60' S49*E367.22' S71* E135.87' S48*E222.26'W1049.81 Lot W PT. 19 CITY ACREAGE 31-12-09 31-12-09 0.47 Acres Lot E Block 2 RICHARDSON ADDN-WARREN 01-13-10 0.52 Acres 35-13-09 0.36 Acres LOT 7 AT POTLATCH HUDSPETH BAY SUBDIVI-	57.91 69.75 57.25 452.49 271.27 113.11 111.87 106.01 57.25 57.25 1,261.66 88.23 777.29
DAVIS, PANSY DAVIS, SABRINA DAVIS, SALLY CAMPBELL ET AL DAVIS, SALLY ET VIR DAVIS, SANDRA GAIL DAVIS, TIMOTHY AND LAVONICA DAWKINS, DONNIE FRED & BARBARA LEE AND KEE, MICHAE DAWKINS, JEREMY DE ANDRADE, JHONATAN GOMES DE ARAUJO, HENRIQUE DE ARMOND, ELIZABETH CAROL DE ARMOND, SHARON ET AL DE LEON, ANGEL JR DEAL, ANDREW & ANGELA	Lot 8 Block 2 BELAIRE SUB 01-13-10 Lot E47' OF 49 CITY ACREAGE 31-12-09 31-12-09 Lot PT 6 CITY ACREAGE 31-12-09 31-12-09 33-13-11 0.5 Acres SW COR NW/4 SW/4 WITH MOBILE HOME Lot PT 1 & 2 Block 49 ORIGINAL TOWN 06-13-09 S70' LOT 1 & 20'E& WX70' LOT 2 Lot 4 LESS N60' Block 4 RICHARDSON ADDN-WARREN 01-13-10 17-12-09 0.75 Acres PT OF NE/4 SE/4 Lot SE PT 1 Block 22 ORIGINAL TOWN 31-12-09 Lot 2 Block 2 SPLAWN ADDN-WARREN 05-13-09 Lot 5 Block 1 RIDGEWOOD ADDN-WARREN 05-13-09 Lot 6 Block 1 RIDGEWOOD ADDN-WARREN 05-13-09 28-12-09 10.16 Acres PT SE SW MPDA BEG SW N00* W213.86' N51*E329.36' N56* E318.60' S49*E367.22' S71* E135.87' S48*E222.26'W1049.81 Lot W PT. 19 CITY ACREAGE 31-12-09 31-12-09 0.47 Acres Lot E Block 2 RICHARDSON ADDN-WARREN 01-13-10 0.52 Acres	57.91 69.75 57.25 452.49 271.27 113.11 111.87 106.01 57.25 57.25 1,261.66 88.23 777.29
DAVIS, PANSY DAVIS, SABRINA DAVIS, SALLY CAMPBELL ET AL DAVIS, SALLY ET VIR DAVIS, SANDRA GAIL DAVIS, TIMOTHY AND LAVONICA DAWKINS, DONNIE FRED & BARBARA LEE AND KEE, MICHAE DAWKINS, JEREMY DE ANDRADE, JHONATAN GOMES DE ARAUJO, HENRIQUE DE ARMOND, ELIZABETH CAROL DE ARMOND, SHARON ET AL DE LEON, ANGEL JR DEAL, ANDREW & ANGELA DELACRUZ, KIMBERLY AVALOS	Lot 8 Block 2 BELAIRE SUB 01-13-10 Lot E47' OF 49 CITY ACREAGE 31-12-09 31-12-09 Lot PT 6 CITY ACREAGE 31-12-09 31-12-09 33-13-11 0.5 Acres SW COR NW/4 SW/4 WITH MOBILE HOME Lot PT 1 & 2 Block 49 ORIGINAL TOWN 06-13-09 S70' LOT 1 & 20'E& WX70' LOT 2 Lot 4 LESS N60' Block 4 RICHARDSON ADDN-WARREN 01-13-10 17-12-09 0.75 Acres PT OF NE/4 SE/4 Lot SE PT 1 Block 22 ORIGINAL TOWN 31-12-09 Lot 2 Block 2 SPLAWN ADDN-WARREN 05-13-09 Lot 5 Block 1 RIDGEWOOD ADDN-WARREN 05-13-09 Lot 6 Block 1 RIDGEWOOD ADDN-WARREN 05-13-09 28-12-09 10.16 Acres PT SE SW MPDA BEG SW N00* W213.86' N51*E329.36' N56* E318.60' S49*E367.22' S71* E135.87' S48*E222.26'W1049.81 Lot W PT. 19 CITY ACREAGE 31-12-09 31-12-09 0.47 Acres Lot E Block 2 RICHARDSON ADDN-WARREN 01-13-10 0.52 Acres 35-13-09 0.36 Acres LOT 7 AT POTLATCH HUDSPETH BAY SUBDIVISION BEING A PART OF THE SE/4 OF THE NW/4 AND A PART OF THE SW/4 OF THE NW/4 AND A PART OF THE SW/4 AND A PAR	57.91 69.75 57.25 452.49 271.27 113.11 111.87 106.01 57.25 57.25 1,261.66 88.23 777.29 207.28 20.09 166.78
DAVIS, PANSY DAVIS, SABRINA DAVIS, SALLY CAMPBELL ET AL DAVIS, SALLY ET VIR DAVIS, SANDRA GAIL DAVIS, TIMOTHY AND LAVONICA DAWKINS, DONNIE FRED & BARBARA LEE AND KEE, MICHAE DAWKINS, JEREMY DE ANDRADE, JHONATAN GOMES DE ARAUJO, HENRIQUE DE ARMOND, ELIZABETH CAROL DE ARMOND, SHARON ET AL DE LEON, ANGEL JR DEAL, ANDREW & ANGELA DEARMOND, STEPHEN DOUGLAS DELACRUZ, KIMBERLY AVALOS DENNING, STONE A	Lot 8 Block 2 BELAIRE SUB 01-13-10 Lot E47' OF 49 CITY ACREAGE 31-12-09 31-12-09 Lot PT 6 CITY ACREAGE 31-12-09 31-12-09 33-13-11 0.5 Acres SW COR NW/4 SW/4 WITH MOBILE HOME Lot PT 1 & 2 Block 49 ORIGINAL TOWN 06-13-09 S70' LOT 1 & 20'E& WX70' LOT 2 Lot 4 LESS N60' Block 4 RICHARDSON ADDN-WARREN 01-13-10 17-12-09 0.75 Acres PT OF NE/4 SE/4 Lot SE PT 1 Block 22 ORIGINAL TOWN 31-12-09 Lot 2 Block 2 SPLAWN ADDN-WARREN 05-13-09 Lot 5 Block 1 RIDGEWOOD ADDN-WARREN 05-13-09 Lot 6 Block 1 RIDGEWOOD ADDN-WARREN 05-13-09 28-12-09 10.16 Acres PT SE SW MPDA BEG SW N00* W213.86' N51*E329.36' N56* E318.60' S49*E367.22' S71* E135.87' S48*E222.26'W1049.81 Lot W PT. 19 CITY ACREAGE 31-12-09 31-12-09 0.47 Acres Lot E Block 2 RICHARDSON ADDN-WARREN 01-13-10 0.52 Acres 35-13-09 0.36 Acres LOT 7 AT POTLATCH HUDSPETH BAY SUBDIVISION BEING A PART OF THE SE/4 OF THE NW/4 AND A PART OF THE SW/4 OF THE NW/4 AND A PART OF THE SW/4 OF THE NW/4 AND A PART OF THE SW/4 Lot 15 Block 55 ORIGINAL TOWN 06-13-09 Lot 1-2 Block 181 BANKS	57.91 69.75 57.25 452.49 271.27 113.11 111.87 106.01 57.25 57.25 1,261.66 88.23 777.29 207.28 20.09 166.78
DAVIS, PANSY DAVIS, SABRINA DAVIS, SALLY CAMPBELL ET AL DAVIS, SALLY ET VIR DAVIS, SANDRA GAIL DAVIS, TIMOTHY AND LAVONICA DAWKINS, DONNIE FRED & BARBARA LEE AND KEE, MICHAE DAWKINS, JEREMY DE ANDRADE, JHONATAN GOMES DE ARAUJO, HENRIQUE DE ARMOND, ELIZABETH CAROL DE ARMOND, SHARON ET AL DE LEON, ANGEL JR DEAL, ANDREW & ANGELA DELACRUZ, KIMBERLY AVALOS	Lot 8 Block 2 BELAIRE SUB 01-13-10 Lot E47' OF 49 CITY ACREAGE 31-12-09 31-12-09 Lot PT 6 CITY ACREAGE 31-12-09 31-12-09 33-13-11 0.5 Acres SW COR NW/4 SW/4 WITH MOBILE HOME Lot PT 1 & 2 Block 49 ORIGINAL TOWN 06-13-09 S70' LOT 1 & 20'E& WX70' LOT 2 Lot 4 LESS N60' Block 4 RICHARDSON ADDN-WARREN 01-13-10 17-12-09 0.75 Acres PT OF NE/4 SE/4 Lot SE PT 1 Block 22 ORIGINAL TOWN 31-12-09 Lot 2 Block 2 SPLAWN ADDN-WARREN 05-13-09 Lot 5 Block 1 RIDGEWOOD ADDN-WARREN 05-13-09 Lot 6 Block 1 RIDGEWOOD ADDN-WARREN 05-13-09 28-12-09 10.16 Acres PT SE SW MPDA BEG SW N00* W213.86' N51*E329.36' N56* E318.60' S49*E367.22' S71* E135.87' S48*E222.26'W1049.81 Lot W PT. 19 CITY ACREAGE 31-12-09 31-12-09 0.47 Acres Lot E Block 2 RICHARDSON ADDN-WARREN 01-13-10 0.52 Acres 35-13-09 0.36 Acres LOT 7 AT POTLATCH HUDSPETH BAY SUBDIVISION BEING A PART OF THE SE/4 OF THE NW/4 AND A PART OF THE SW/4 OF THE NW/4 AND A PART OF THE SW/4 AND A PAR	57.91 69.75 57.25 452.49 271.27 113.11 111.87 106.01 57.25 57.25 1,261.66 88.23 777.29 207.28 20.09 166.78
DAVIS, PANSY DAVIS, SABRINA DAVIS, SALLY CAMPBELL ET AL DAVIS, SALLY ET VIR DAVIS, SANDRA GAIL DAVIS, TIMOTHY AND LAVONICA DAWKINS, DONNIE FRED & BARBARA LEE AND KEE, MICHAE DAWKINS, JEREMY DE ANDRADE, JHONATAN GOMES DE ARAUJO, HENRIQUE DE ARMOND, ELIZABETH CAROL DE ARMOND, SHARON ET AL DE LEON, ANGEL JR DEAL, ANDREW & ANGELA DEARMOND, STEPHEN DOUGLAS DELACRUZ, KIMBERLY AVALOS DENNING, STONE A DENSMORE, RUSTY AND ERICKA DENTON, CURTIS EDWARD ET UX DODDS, CHRISTOPHER	Lot 8 Block 2 BELAIRE SUB 01-13-10 Lot E47' OF 49 CITY ACREAGE 31-12-09 31-12-09 Lot PT 6 CITY ACREAGE 31-12-09 31-12-09 33-13-11 0.5 Acres SW COR NW/4 SW/4 WITH MOBILE HOME Lot PT 1 & 2 Block 49 ORIGINAL TOWN 06-13-09 S70' LOT 1 & 20'E& WX70' LOT 2 Lot 4 LESS N60' Block 4 RICHARDSON ADDN-WARREN 01-13-10 17-12-09 0.75 Acres PT OF NE/4 SE/4 Lot SE PT 1 Block 22 ORIGINAL TOWN 31-12-09 Lot 2 Block 2 SPLAWN ADDN-WARREN 05-13-09 Lot 5 Block 1 RIDGEWOOD ADDN-WARREN 05-13-09 Lot 6 Block 1 RIDGEWOOD ADDN-WARREN 05-13-09 28-12-09 10.16 Acres PT SE SW MPDA BEG SW N00* W213.86' N51*E329.36' N56* E318.60' S49*E367.22' S71* E135.87' S48*E222.26'W1049.81 Lot W PT. 19 CITY ACREAGE 31-12-09 31-12-09 0.47 Acres Lot E Block 2 RICHARDSON ADDN-WARREN 01-13-10 0.52 Acres 35-13-09 0.36 Acres LOT 7 AT POTLATCH HUDSPETH BAY SUBDIVISION BEING A PART OF THE SE/4 OF THE NW/4 AND A PART OF THE SW/4 OF THE NW/4 AND A PART OF THE SW/4 OF THE NW/4 AND A PART OF THE SW/4 Lot 15 Block 55 ORIGINAL TOWN 06-13-09 Lot 1-2 Block 181 BANKS Lot N133.1/2' 1 Block 34 ORIGINAL TOWN 05-13-09 CITY ACREAGE 35-12-10 35-12-10 2.6 Acres Lot PT S/2 1 Block 11 ORIGINAL TOWN 05-13-09	57.91 69.75 57.25 452.49 271.27 113.11 111.87 106.01 57.25 57.25 1,261.66 88.23 777.29 207.28 20.09 166.78 619.76 13.10 703.49 686.75 230.71
DAVIS, PANSY DAVIS, SABRINA DAVIS, SALLY CAMPBELL ET AL DAVIS, SALLY ET VIR DAVIS, SANDRA GAIL DAVIS, TIMOTHY AND LAVONICA DAWKINS, DONNIE FRED & BARBARA LEE AND KEE, MICHAE DAWKINS, JEREMY DE ANDRADE, JHONATAN GOMES DE ARAUJO, HENRIQUE DE ARMOND, ELIZABETH CAROL DE ARMOND, ELIZABETH CAROL DE ARMOND, SHARON ET AL DE LEON, ANGEL JR DEAL, ANDREW & ANGELA DEARMOND, STEPHEN DOUGLAS DELACRUZ, KIMBERLY AVALOS DENNING, STONE A DENSMORE, RUSTY AND ERICKA DENTON, CURTIS EDWARD ET UX DODDS, CHRISTOPHER DODDS, CHRISTOPHER LYNN AND LAKEI-SHA	Lot 8 Block 2 BELAIRE SUB 01-13-10 Lot E47' OF 49 CITY ACREAGE 31-12-09 31-12-09 Lot PT 6 CITY ACREAGE 31-12-09 31-12-09 33-13-11 0.5 Acres SW COR NW/4 SW/4 WITH MOBILE HOME Lot PT 1 & 2 Block 49 ORIGINAL TOWN 06-13-09 S70' LOT 1 & 20'E& WX70' LOT 2 Lot 4 LESS N60' Block 4 RICHARDSON ADDN-WARREN 01-13-10 17-12-09 0.75 Acres PT OF NE/4 SE/4 Lot SE PT 1 Block 22 ORIGINAL TOWN 31-12-09 Lot 2 Block 2 SPLAWN ADDN-WARREN 05-13-09 Lot 5 Block 1 RIDGEWOOD ADDN-WARREN 05-13-09 Lot 6 Block 1 RIDGEWOOD ADDN-WARREN 05-13-09 28-12-09 10.16 Acres PT SE SW MPDA BEG SW N00* W213.86' N51*E329.36' N56* E318.60' S49*E367.22' S71* E135.87' S48*E222.26'W1049.81 Lot W PT. 19 CITY ACREAGE 31-12-09 31-12-09 0.47 Acres Lot E Block 2 RICHARDSON ADDN-WARREN 01-13-10 0.52 Acres 35-13-09 0.36 Acres LOT 7 AT POTLATCH HUDSPETH BAY SUBDIVISION BEING A PART OF THE SE/4 OF THE NW/4 AND A PART OF THE SW/4 OF THE NW/4 AND A PART OF THE SW/4 OF THE NW/4 AND A PART OF THE NW/4 OF THE SW/4 AND A PART OF THE NW/4 OF THE SW/4 Lot 15 Block 55 ORIGINAL TOWN 06-13-09 Lot 1-2 Block 181 BANKS Lot N133.1/2' 1 Block 34 ORIGINAL TOWN 05-13-09 CITY ACREAGE 35-12-10 35-12-10 2.6 Acres Lot PT S/2 1 Block 11 ORIGINAL TOWN 05-13-09 35-12-10 3 Acres NE/4 SE/4 NE CORNER	57.91 69.75 57.25 452.49 271.27 113.11 111.87 106.01 57.25 57.25 1,261.66 88.23 777.29 207.28 20.09 166.78 619.76 13.10 703.49 686.75 230.71 8.83
DAVIS, PANSY DAVIS, SABRINA DAVIS, SALLY CAMPBELL ET AL DAVIS, SALLY ET VIR DAVIS, SANDRA GAIL DAVIS, TIMOTHY AND LAVONICA DAWKINS, DONNIE FRED & BARBARA LEE AND KEE, MICHAE DAWKINS, JEREMY DE ANDRADE, JHONATAN GOMES DE ARAUJO, HENRIQUE DE ARMOND, ELIZABETH CAROL DE ARMOND, ELIZABETH CAROL DE ARMOND, SHARON ET AL DE LEON, ANGEL JR DEAL, ANDREW & ANGELA DEARMOND, STEPHEN DOUGLAS DELACRUZ, KIMBERLY AVALOS DENNING, STONE A DENSMORE, RUSTY AND ERICKA DENTON, CURTIS EDWARD ET UX DODDS, CHRISTOPHER DODDS, CHRISTOPHER DODDS, JONATHAN & COZETTA	Lot 8 Block 2 BELAIRE SUB 01-13-10 Lot E47' OF 49 CITY ACREAGE 31-12-09 31-12-09 33-13-11 0.5 Acres SW COR NW/4 SW/4 WITH MOBILE HOME Lot PT 1 & 2 Block 49 ORIGINAL TOWN 06-13-09 S70' LOT 1 & 20'E& WX70' LOT 2 Lot 4 LESS N60' Block 4 RICHARDSON ADDN-WARREN 01-13-10 17-12-09 0.75 Acres PT OF NE/4 SE/4 Lot SE PT 1 Block 22 ORIGINAL TOWN 31-12-09 Lot 2 Block 2 SPLAWN ADDN-WARREN 05-13-09 Lot 5 Block 1 RIDGEWOOD ADDN-WARREN 05-13-09 Lot 6 Block 1 RIDGEWOOD ADDN-WARREN 05-13-09 28-12-09 10.16 Acres PT SE SW MPDA BEG SW N00* W213.86' N51*E329.36' N56* E318.60' S49*E367.22' S71* E135.87' S48*E222.26'W1049.81 Lot W PT. 19 CITY ACREAGE 31-12-09 31-12-09 0.47 Acres Lot E Block 2 RICHARDSON ADDN-WARREN 01-13-10 0.52 Acres 35-13-09 0.36 Acres LOT 7 AT POTLATCH HUDSPETH BAY SUBDIVISION BEING A PART OF THE SE/4 OF THE NW/4 AND A PART OF THE SW/4 OF THE NW/4 AND A PART OF THE SW/4 Lot 15 Block 55 ORIGINAL TOWN 06-13-09 Lot 1-2 Block 181 BANKS Lot N133.1/2' 1 Block 34 ORIGINAL TOWN 05-13-09 CITY ACREAGE 35-12-10 35-12-10 2.6 Acres Lot PT S/2 1 Block 11 ORIGINAL TOWN 05-13-09 35-12-10 3 Acres NE/4 SE/4 NE CORNER Lot PT 1 CITY ACREAGE 01-13-10 01-13-10 PT LOT 1, S/D SE/4 NE/4 1 13 10	57.91 69.75 57.25 452.49 271.27 113.11 111.87 106.01 57.25 57.25 1,261.66 88.23 777.29 207.28 20.09 166.78 619.76 13.10 703.49 686.75 230.71 8.83
DAVIS, PANSY DAVIS, SABRINA DAVIS, SALLY CAMPBELL ET AL DAVIS, SALLY ET VIR DAVIS, SANDRA GAIL DAVIS, TIMOTHY AND LAVONICA DAWKINS, DONNIE FRED & BARBARA LEE AND KEE, MICHAE DAWKINS, JEREMY DE ANDRADE, JHONATAN GOMES DE ARAUJO, HENRIQUE DE ARMOND, ELIZABETH CAROL DE ARMOND, SHARON ET AL DE LEON, ANGEL JR DEAL, ANDREW & ANGELA DEARMOND, STEPHEN DOUGLAS DELACRUZ, KIMBERLY AVALOS DENNING, STONE A DENSMORE, RUSTY AND ERICKA DENTON, CURTIS EDWARD ET UX DODDS, CHRISTOPHER LYNN AND LAKEISHA	Lot 8 Block 2 BELAIRE SUB 01-13-10 Lot E47' OF 49 CITY ACREAGE 31-12-09 31-12-09 33-13-11 0.5 Acres SW COR NW/4 SW/4 WITH MOBILE HOME Lot PT 1 & 2 Block 49 ORIGINAL TOWN 06-13-09 S70' LOT 1 & 20'E& WX70' LOT 2 Lot 4 LESS N60' Block 4 RICHARDSON ADDN-WARREN 01-13-10 17-12-09 0.75 Acres PT OF NE/4 SE/4 Lot SE PT 1 Block 22 ORIGINAL TOWN 31-12-09 Lot 2 Block 2 SPLAWN ADDN-WARREN 05-13-09 Lot 5 Block 1 RIDGEWOOD ADDN-WARREN 05-13-09 Lot 6 Block 1 RIDGEWOOD ADDN-WARREN 05-13-09 28-12-09 10.16 Acres PT SE SW MPDA BEG SW N00* W213.86' N51*E329.36' N56* E318.60' S49*E367.22' S71* E135.87' S48*E222.26'W1049.81 Lot W PT. 19 CITY ACREAGE 31-12-09 31-12-09 0.47 Acres Lot E Block 2 RICHARDSON ADDN-WARREN 01-13-10 0.52 Acres 35-13-09 0.36 Acres LOT 7 AT POTLATCH HUDSPETH BAY SUBDIVISION BEING A PART OF THE SE/4 OF THE NW/4 AND A PART OF THE SW/4 AND A PART OF TH	57.91 69.75 57.25 452.49 271.27 113.11 111.87 106.01 57.25 57.25 1,261.66 88.23 777.29 207.28 20.09 166.78 619.76 13.10 703.49 686.75 230.71 8.83
DAVIS, PANSY DAVIS, SABRINA DAVIS, SALLY CAMPBELL ET AL DAVIS, SALLY ET VIR DAVIS, SANDRA GAIL DAVIS, TIMOTHY AND LAVONICA DAWKINS, DONNIE FRED & BARBARA LEE AND KEE, MICHAE DAWKINS, JEREMY DE ANDRADE, JHONATAN GOMES DE ARAUJO, HENRIQUE DE ARMOND, ELIZABETH CAROL DE ARMOND, ELIZABETH CAROL DE ARMOND, SHARON ET AL DE LEON, ANGEL JR DEAL, ANDREW & ANGELA DEARMOND, STEPHEN DOUGLAS DELACRUZ, KIMBERLY AVALOS DENNING, STONE A DENSMORE, RUSTY AND ERICKA DENTON, CURTIS EDWARD ET UX DODDS, CHRISTOPHER DODDS, JONATHAN & COZETTA DODDS, JONATHAN ET UX	Lot 8 Block 2 BELAIRE SUB 01-13-10 Lot E47' OF 49 CITY ACREAGE 31-12-09 31-12-09 33-13-11 0.5 Acres SW COR NW/4 SW/4 WITH MOBILE HOME Lot PT 1 & 2 Block 49 ORIGINAL TOWN 06-13-09 S70' LOT 1 & 20'E& WX70' LOT 2 Lot 4 LESS N60' Block 4 RICHARDSON ADDN-WARREN 01-13-10 17-12-09 0.75 Acres PT OF NE/4 SE/4 Lot SE PT 1 Block 22 ORIGINAL TOWN 31-12-09 Lot 2 Block 2 SPLAWN ADDN-WARREN 05-13-09 Lot 5 Block 1 RIDGEWOOD ADDN-WARREN 05-13-09 Lot 6 Block 1 RIDGEWOOD ADDN-WARREN 05-13-09 Lot 6 Block 1 RIDGEWOOD ADDN-WARREN 05-13-09 Lot 7 Block 22 ORIGINAL TOWN 31-12-09 0.47 Acres Lot Block 2 RICHARDSON ADDN-WARREN 01-13-10 0.52 Acres 35-13-09 0.36 Acres LOT 7 AT POTLATCH HUDSPETH BAY SUBDIVISION BEING A PART OF THE SE/4 OF THE NW/4 AND A PART OF THE SW/4 OF THE NW/4 AND A PART OF THE SW/4 OF THE NW/4 AND A PART OF THE SW/4 OF THE NW/4 AND A PART OF THE SW/4 OF THE NW/4 AND A PART OF THE SW/4 OF THE NW/4 AND A PART OF THE SW/4 Lot 15 Block 55 ORIGINAL TOWN 06-13-09 Lot 1-2 Block 181 BANKS Lot N133.1/2' 1 Block 34 ORIGINAL TOWN 05-13-09 CITY ACREAGE 35-12-10 35-12-10 2.6 Acres Lot PT S/2 1 Block 11 ORIGINAL TOWN 05-13-09 CITY ACREAGE 35-12-10 35-12-10 01-13-10 PT LOT 1, S/D SE/4 NE/4 1 13 10 Lot 2 CITY ACREAGE 01-13-10 01-13-10 SUBDIVISION SE/4 NE/4 Lot 2 CITY ACREAGE 01-13-10 01-13-10 SUBDIVISION SE/4 NE/4 Lot 2 CITY ACREAGE 01-13-10 01-13-10 SUBDIVISION SE/4 NE/4 Lot 2 CITY ACREAGE 01-13-10 01-13-10 SUBDIVISION SE/4 NE/4	57.91 69.75 57.25 452.49 271.27 113.11 111.87 106.01 57.25 57.25 1,261.66 88.23 777.29 207.28 20.09 166.78 619.76 13.10 703.49 686.75 230.71 8.83 132.22 38.67
DAVIS, PANSY DAVIS, SABRINA DAVIS, SALLY CAMPBELL ET AL DAVIS, SALLY ET VIR DAVIS, SANDRA GAIL DAVIS, TIMOTHY AND LAVONICA DAWKINS, DONNIE FRED & BARBARA LEE AND KEE, MICHAE DAWKINS, JEREMY DE ANDRADE, JHONATAN GOMES DE ARAUJO, HENRIQUE DE ARMOND, ELIZABETH CAROL DE ARMOND, ELIZABETH CAROL DE ARMOND, SHARON ET AL DE LEON, ANGEL JR DEAL, ANDREW & ANGELA DEARMOND, STEPHEN DOUGLAS DELACRUZ, KIMBERLY AVALOS DENNING, STONE A DENSMORE, RUSTY AND ERICKA DENTON, CURTIS EDWARD ET UX DODDS, CHRISTOPHER DODDS, JONATHAN & COZETTA DODDS, JONATHAN ET UX DODDS, JONATHAN ET UX	Lot 8 Block 2 BELAIRE SUB 01-13-10 Lot E47' OF 49 CITY ACREAGE 31-12-09 31-12-09 Lot PT 6 CITY ACREAGE 31-12-09 31-12-09 33-13-11 0.5 Acres SW COR NW/4 SW/4 WITH MOBILE HOME Lot PT 1 & 2 Block 49 ORIGINAL TOWN 06-13-09 S70' LOT 1 & 20'E& WX70' LOT 2 Lot 4 LESS N60' Block 4 RICHARDSON ADDN-WARREN 01-13-10 17-12-09 0.75 Acres PT OF NE/4 SE/4 Lot SE PT 1 Block 22 ORIGINAL TOWN 31-12-09 Lot 2 Block 2 SPLAWN ADDN-WARREN 05-13-09 Lot 5 Block 1 RIDGEWOOD ADDN-WARREN 05-13-09 Lot 6 Block 1 RIDGEWOOD ADDN-WARREN 05-13-09 28-12-09 10.16 Acres PT SE SW MPDA BEG SW N00* W213.86' N51*E329.36' N56* E318.60' S49*E367.22' S71* E135.87' S48*E222.26'W1049.81 Lot W PT. 19 CITY ACREAGE 31-12-09 31-12-09 0.47 Acres Lot E Block 2 RICHARDSON ADDN-WARREN 01-13-10 0.52 Acres 35-13-09 0.36 Acres LOT 7 AT POTLATCH HUDSPETH BAY SUBDIVISION BEING A PART OF THE SE/4 OF THE NW/4 AND A PART OF THE SW/4 AND A PART OF THE SW/4 AND A PART OF THE SW/4 AND A PART OF THE NW/4 AND A PART OF THE SW/4 AND A PART OF THE NW/4 AND A PART OF THE NW/4 AND A PART OF THE NW/4 AND A PART OF THE SW/4 Lot 15 Block 55 ORIGINAL TOWN 06-13-09 Lot 1-2 Block 181 BANKS Lot N133.1/2' 1 Block 34 ORIGINAL TOWN 05-13-09 CITY ACREAGE 35-12-10 35-12-10 2.6 Acres Lot PT S/2 1 Block 11 ORIGINAL TOWN 05-13-09 CITY ACREAGE 35-12-10 35-12-10 2.6 Acres Lot PT S/2 1 Block 31 DRIGINAL TOWN 05-13-09 CITY ACREAGE 35-12-10 35-12-10 2.6 Acres Lot PT 1 CITY ACREAGE 01-13-10 01-13-10 PT LOT 1, S/D SE/4 NE/4 1 13 10 Lot 2 CITY ACREAGE 01-13-10 01-13-10 SUBDIVISION SE/4 NE/4 1 13 10 Lot 2 CITY ACREAGE 01-13-10 01-13-10 SUBDIVISION SE/4 NE/4 1-13-10 PT LOT 2 Lot 2 CITY ACREAGE 01-13-10 01-13-10 SUBDIVISION SE/4 NE/4 1-13-10 PT LOT 2 Lot 37 MITCHAM LANDING (IMP ONLY) 33-16-12 MOBILE HOME ONLY,	57.91 69.75 57.25 452.49 271.27 113.11 111.87 106.01 57.25 57.25 1,261.66 88.23 777.29 207.28 20.09 166.78 619.76 13.10 703.49 686.75 230.71 8.83 132.22 38.67 20.09
DAVIS, PANSY DAVIS, SABRINA DAVIS, SALLY CAMPBELL ET AL DAVIS, SALLY ET VIR DAVIS, SANDRA GAIL DAVIS, TIMOTHY AND LAVONICA DAWKINS, DONNIE FRED & BARBARA LEE AND KEE, MICHAE DAWKINS, JEREMY DE ANDRADE, JHONATAN GOMES DE ARAUJO, HENRIQUE DE ARMOND, ELIZABETH CAROL DE ARMOND, SHARON ET AL DE LEON, ANGEL JR DEAL, ANDREW & ANGELA DEARMOND, STEPHEN DOUGLAS DENNING, STONE A DENSMORE, RUSTY AND ERICKA DENTON, CURTIS EDWARD ET UX DODDS, CHRISTOPHER DODDS, CHRISTOPHER LYNN AND LAKEISHA DODDS, JONATHAN ET UX DODDS, JONATHAN ET UX DODDS, JONATHAN ET UX	Lot 8 Block 2 BELAIRE SUB 01-13-10 Lot E47' OF 49 CITY ACREAGE 31-12-09 31-12-09 33-13-11 0.5 Acres SW COR NW/4 SW/4 WITH MOBILE HOME Lot PT 1 & 2 Block 49 ORIGINAL TOWN 06-13-09 S70' LOT 1 & 20'E& WX70' LOT 2 Lot 4 LESS N60' Block 4 RICHARDSON ADDN-WARREN 01-13-10 17-12-09 0.75 Acres PT OF NE/4 SE/4 Lot SE PT 1 Block 22 ORIGINAL TOWN 31-12-09 Lot 2 Block 2 SPLAWN ADDN-WARREN 05-13-09 Lot 5 Block 1 RIDGEWOOD ADDN-WARREN 05-13-09 Lot 6 Block 1 RIDGEWOOD ADDN-WARREN 05-13-09 Lot 6 Block 1 RIDGEWOOD ADDN-WARREN 05-13-09 Lot 6 Block 2 RICHARDSON ADDN-WARREN 01-13-10 Lot W PT. 19 CITY ACREAGE 31-12-09 31-12-09 0.47 Acres Lot E Block 2 RICHARDSON ADDN-WARREN 01-13-10 0.52 Acres 35-13-09 0.36 Acres LOT 7 AT POTLATCH HUDSPETH BAY SUBDIVISION BEING A PART OF THE SW/4 OF THE NW/4 AND A PART OF THE SW/4 OF THE NW/4 AND A PART OF THE SW/4 OF THE NW/4 AND A PART OF THE SW/4 OF THE NW/4 AND A PART OF THE SW/4 Lot 15 Block 55 ORIGINAL TOWN 06-13-09 Lot 1-2 Block 181 BANKS Lot N133.1/2' 1 Block 34 ORIGINAL TOWN 05-13-09 CITY ACREAGE 35-12-10 35-12-10 2.6 Acres Lot PT S/2 1 Block 11 ORIGINAL TOWN 05-13-09 35-12-10 3 Acres NE/4 SE/4 NE CORNER Lot PT 1 CITY ACREAGE 01-13-10 01-13-10 PT LOT 1, S/D SE/4 NE/4 1 13 10 Lot S35.25' 12 Block 3 BLANKINSHIP ADDN 01-13-10 Lot 2 CITY ACREAGE 01-13-10 01-13-10 SUBDIVISION SE/4 NE/4 1-13-10 PT LOT 2 Lot 2 CITY ACREAGE 01-13-10 01-13-10 SUBDIVISION SE/4 NE/4 1-13-10 PT LOT 2 Lot 2 CITY ACREAGE 01-13-10 01-13-10 SUBDIVISION SE/4 NE/4 1-13-10 PT LOT 2 Lot 37 MITCHAM LANDING (IMP ONLY) 33-16-12 MOBILE HOME ONLY, LOT #37, MITCHAM LANDING (IMP ONLY) 33-16-12 MOBILE HOME ONLY, LOT #37, MITCHAM LANDING (IMP ONLY) 33-16-12 MOBILE HOME ONLY, LOT #37, MITCHAM LANDING (IMP ONLY) 33-16-12 MOBILE HOME ONLY, LOT #37, MITCHAM LANDING (IMP ONLY) 33-16-12 MOBILE HOME ONLY, LOT #37, MITCHAM LANDING (IMP ONLY) 33-16-12 MOBILE HOME ONLY, LOT #37, MITCHAM LANDING (IMP ONLY) 33-16-12 MOBILE HOME ONLY, LOT #37, MITCHAM LANDING (IMP ONLY) 33-16-12 MOBILE HOME ONLY, LOT #37, MITCHAM LANDING (I	57.91 69.75 57.25 452.49 271.27 113.11 111.87 106.01 57.25 57.25 1,261.66 88.23 777.29 207.28 20.09 166.78 619.76 13.10 703.49 686.75 230.71 8.83 132.22 38.67 20.09 218.42
DAVIS, PANSY DAVIS, SABRINA DAVIS, SALLY CAMPBELL ET AL DAVIS, SALLY ET VIR DAVIS, SANDRA GAIL DAVIS, TIMOTHY AND LAVONICA DAWKINS, DONNIE FRED & BARBARA LEE AND KEE, MICHAE DAWKINS, JEREMY DE ANDRADE, JHONATAN GOMES DE ARAUJO, HENRIQUE DE ARMOND, ELIZABETH CAROL DE ARMOND, SHARON ET AL DE LEON, ANGEL JR DEAL, ANDREW & ANGELA DEARMOND, STEPHEN DOUGLAS DENNING, STONE A DENSMORE, RUSTY AND ERICKA DENTON, CURTIS EDWARD ET UX DODDS, CHRISTOPHER DODDS, JONATHAN & COZETTA DODDS, JONATHAN ET UX	Lot 8 Block 2 BELAIRE SUB 01-13-10 Lot E47' OF 49 CITY ACREAGE 31-12-09 31-12-09 33-13-11 0.5 Acres SW COR NW/4 SW/4 WITH MOBILE HOME Lot PT 1 & 2 Block 49 ORIGINAL TOWN 06-13-09 S70' LOT 1 & 20'E& WX70' LOT 2 Lot 4 LESS N60' Block 4 RICHARDSON ADDN-WARREN 01-13-10 17-12-09 0.75 Acres PT OF NE/4 SE/4 Lot SE PT 1 Block 22 ORIGINAL TOWN 31-12-09 Lot 2 Block 2 SPLAWN ADDN-WARREN 05-13-09 Lot 5 Block 1 RIDGEWOOD ADDN-WARREN 05-13-09 Lot 6 Block 1 RIDGEWOOD ADDN-WARREN 05-13-09 28-12-09 10.16 Acres PT SE SW MPDA BEG SW N00* W213.86' N51*E329.36' N56* E318.60' S49*E367.22' S71* E135.87' S48*E222.26'W1049.81 Lot W PT. 19 CITY ACREAGE 31-12-09 31-12-09 0.47 Acres Lot E Block 2 RICHARDSON ADDN-WARREN 01-13-10 0.52 Acres 35-13-09 0.36 Acres LOT 7 AT POTLATCH HUDSPETH BAY SUBDIVISION BEING A PART OF THE SW/4 OF THE NW/4 AND A PART OF THE SW/4 OF THE NW/4 AND A PART OF THE SW/4 OF THE NW/4 AND A PART OF THE SW/4 OF THE NW/4 AND A PART OF THE SW/4 OF THE NW/4 AND A PART OF THE NW/4 OF THE NW/4 AND A PART OF THE NW/4 OF THE NW/4 AND A PART OF THE NW/4 OF THE NW/4 AND A PART OF THE NW/4 OF THE NW/4 AND A PART OF THE NW/4 OF THE NW/4 AND A PART OF THE NW/4 OF THE NW/4 AND A PART OF THE NW/4 OF THE NW/4 AND A PART OF THE NW/4 OF THE NW/4 AND A PART OF THE NW/4 OF THE NW/4 AND A PART OF THE NW/4 OF THE NW/4 AND A PART OF THE NW/4 OF THE NW/4 AND A PART OF THE NW/4 OF THE NW/4 AND A PART OF THE NW/4 OF THE NW/4 AND A PART OF THE NW/4 OF THE NW/4 AND A PART OF THE NW/4 AND A P	57.91 69.75 57.25 452.49 271.27 113.11 111.87 106.01 57.25 57.25 1,261.66 88.23 777.29 207.28 20.09 166.78 619.76 13.10 703.49 686.75 230.71 8.83 132.22 38.67 20.09 218.42 60.17
DAVIS, PANSY DAVIS, SABRINA DAVIS, SALLY CAMPBELL ET AL DAVIS, SALLY ET VIR DAVIS, SANDRA GAIL DAVIS, TIMOTHY AND LAVONICA DAWKINS, DONNIE FRED & BARBARA LEE AND KEE, MICHAE DAWKINS, JEREMY DE ANDRADE, JHONATAN GOMES DE ARAUJO, HENRIQUE DE ARMOND, ELIZABETH CAROL DE ARMOND, SHARON ET AL DE LEON, ANGEL JR DEAL, ANDREW & ANGELA DEARMOND, STEPHEN DOUGLAS DENNING, STONE A DENSMORE, RUSTY AND ERICKA DENTON, CURTIS EDWARD ET UX DODDS, CHRISTOPHER DODDS, JONATHAN & COZETTA DODDS, JONATHAN ET UX DODDS, JONATHAN ET UX DODDSON, AMY DOFFITT, JESSICA DOGGETT, GEORGE & MARY DOGGETT, GEORGE & MARY DOGGETT, KEVIN	Lot 8 Block 2 BELAIRE SUB 01-13-10 Lot E47' OF 49 CITY ACREAGE 31-12-09 31-12-09 33-13-11 0.5 Acres SW COR NW/4 SW/4 WITH MOBILE HOME Lot PT 1 & 2 Block 49 ORIGINAL TOWN 06-13-09 S70' LOT 1 & 20'E& WX70' LOT 2 Lot 4 LESS N60' Block 4 RICHARDSON ADDN-WARREN 01-13-10 17-12-09 0.75 Acres PT OF NE/4 SE/4 Lot SE PT 1 Block 22 ORIGINAL TOWN 31-12-09 Lot 2 Block 2 SPLAWN ADDN-WARREN 05-13-09 Lot 5 Block 1 RIDGEWOOD ADDN-WARREN 05-13-09 Lot 6 Block 1 RIDGEWOOD ADDN-WARREN 05-13-09 Lot 6 Block 1 RIDGEWOOD ADDN-WARREN 05-13-09 28-12-09 10.16 Acres PT SE SW MPDA BEG SW N00* W213.86' N51*E329.36' N56* E318.60' S49*E367.22' S71* E135.87' S48*E222.26'W1049.81 Lot W PT. 19 CITY ACREAGE 31-12-09 31-12-09 0.47 Acres Lot E Block 2 RICHARDSON ADDN-WARREN 01-13-10 0.52 Acres 35-13-09 0.36 Acres LOT 7 AT POTLATCH HUDSPETH BAY SUBDIVISION BEING A PART OF THE SE/4 OF THE NW/4 AND A PART OF THE SW/4 OF THE NW/4 AND A PART OF THE SW/4 OF THE NW/4 AND A PART OF THE SW/4 OF THE NW/4 AND A PART OF THE NB/4 OF THE NW/4 AND A PART OF THE NB/4 OF THE NW/4 AND A PART OF THE NB/4 OF THE NW/4 AND A PART OF THE NB/4 OF THE NW/4 AND A PART OF THE NB/4 OF THE NW/4 AND A PART OF THE NB/4	57.91 69.75 57.25 452.49 271.27 113.11 111.87 106.01 57.25 57.25 1,261.66 88.23 777.29 207.28 20.09 166.78 619.76 13.10 703.49 686.75 230.71 8.83 132.22 38.67 20.09 218.42 60.17 309.38 75.84 146.47
DAVIS, PANSY DAVIS, SABRINA DAVIS, SALLY CAMPBELL ET AL DAVIS, SALLY ET VIR DAVIS, SANDRA GAIL DAVIS, TIMOTHY AND LAVONICA DAWKINS, DONNIE FRED & BARBARA LEE AND KEE, MICHAE DAWKINS, JEREMY DE ANDRADE, JHONATAN GOMES DE ARAUJO, HENRIQUE DE ARMOND, ELIZABETH CAROL DE ARMOND, SHARON ET AL DE LEON, ANGEL JR DEAL, ANDREW & ANGELA DEARMOND, STEPHEN DOUGLAS DENNING, STONE A DENSMORE, RUSTY AND ERICKA DENTON, CURTIS EDWARD ET UX DODDS, CHRISTOPHER DODDS, JONATHAN & COZETTA DODDS, JONATHAN ET UX DODDS, JONATHAN ET UX DODDSON, AMY DOFFITT, JESSICA DOGGETT, GEORGE & MARY	Lot 8 Block 2 BELAIRE SUB 01-13-10 Lot E47' OF 49 CITY ACREAGE 31-12-09 31-12-09 33-13-11 0.5 Acres SW COR NW/4 SW/4 WITH MOBILE HOME Lot PT 1 & 2 Block 49 ORIGINAL TOWN 06-13-09 S70' LOT 1 & 20'E& WX70' LOT 2 Lot 4 LESS N60' Block 4 RICHARDSON ADDN-WARREN 01-13-10 17-12-09 0.75 Acres PT OF NE/4 SE/4 Lot SE PT 1 Block 22 ORIGINAL TOWN 31-12-09 Lot 2 Block 2 SPLAWN ADDN-WARREN 05-13-09 Lot 5 Block 1 RIDGEWOOD ADDN-WARREN 05-13-09 Lot 6 Block 1 RIDGEWOOD ADDN-WARREN 05-13-09 Lot 6 Block 1 RIDGEWOOD ADDN-WARREN 05-13-09 28-12-09 10.16 Acres PT SE SW MPDA BEG SW N00* W213.86' N51*E329.36' N56*E318.60' S49*E367.22' S71*E135.87' S48*E222.26'W1049.81 Lot W PT. 19 CITY ACREAGE 31-12-09 31-12-09 0.47 Acres Lot E Block 2 RICHARDSON ADDN-WARREN 01-13-10 0.52 Acres 35-13-09 0.36 Acres LOT 7 AT POTLATCH HUDSPETH BAY SUBDIVISION BEING A PART OF THE SE/4 OF THE NW/4 AND A PART OF THE SW/4 AND A PART OF THE NW/4 AND A PART OF THE	57.91 69.75 57.25 452.49 271.27 113.11 111.87 106.01 57.25 57.25 1,261.66 88.23 777.29 207.28 20.09 166.78 619.76 13.10 703.49 686.75 230.71 8.83 132.22 38.67 20.09 218.42 60.17 309.38 75.84
DAVIS, PANSY DAVIS, SABRINA DAVIS, SALLY CAMPBELL ET AL DAVIS, SALLY ET VIR DAVIS, SANDRA GAIL DAVIS, TIMOTHY AND LAVONICA DAWKINS, DONNIE FRED & BARBARA LEE AND KEE, MICHAE DAWKINS, JEREMY DE ANDRADE, JHONATAN GOMES DE ARAUJO, HENRIQUE DE ARMOND, ELIZABETH CAROL DE ARMOND, SHARON ET AL DE LEON, ANGEL JR DEAL, ANDREW & ANGELA DEARMOND, STEPHEN DOUGLAS DENNING, STONE A DENSMORE, RUSTY AND ERICKA DENTON, CURTIS EDWARD ET UX DODDS, CHRISTOPHER DODDS, CHRISTOPHER LYNN AND LAKEISHA DODDS, JONATHAN ET UX DODGGETT, GEORGE & MARY DOGGETT, KEVIN DOGGETT, KEVIN DOGGETT, KENNETH & BLAKE AND BRADEN DOMINECK, MONICA	Lot 8 Block 2 BELAIRE SUB 01-13-10 Lot E47' OF 49 CITY ACREAGE 31-12-09 31-12-09 33-13-11 0.5 Acres SW COR NW/4 SW/4 WITH MOBILE HOME Lot PT 1 & 2 Block 49 ORIGINAL TOWN 06-13-09 S70' LOT 1 & 20'E& WX70' LOT 2 Lot 4 LESS N60' Block 4 RICHARDSON ADDN-WARREN 01-13-10 17-12-09 0.75 Acres PT OF NE/4 SE/4 Lot 5E PT 1 Block 22 ORIGINAL TOWN 31-12-09 Lot 2 Block 2 SPLAWN ADDN-WARREN 05-13-09 Lot 5 Block 1 RIDGEWOOD ADDN-WARREN 05-13-09 Lot 6 Block 1 RIDGEWOOD ADDN-WARREN 05-13-09 Lot 6 Block 1 RIDGEWOOD ADDN-WARREN 05-13-09 28-12-09 10.16 Acres PT SE SW MPDA BEG SW N00* W213.86' N51*E329.36' N56* E318.60' S49*E367.22' S71* E135.87' S48*E222.26'W1049.81 Lot W PT. 19 CITY ACREAGE 31-12-09 31-12-09 0.47 Acres Lot E Block 2 RICHARDSON ADDN-WARREN 01-13-10 0.52 Acres 35-13-09 0.36 Acres LOT 7 AT POTLATCH HUDSPETH BAY SUBDIVISION BEING A PART OF THE SE/4 OF THE NW/4 AND A PART OF THE SW/4 OF THE NW/4 AND A PART OF THE SW/4 OF THE NW/4 AND A PART OF THE SW/4 OF THE NW/4 AND A PART OF THE SW/4 OF THE NW/4 AND A PART OF THE SW/4 OF THE NW/4 AND A PART OF THE SW/4 OF THE NW/4 AND A PART OF THE SW/4 Lot 15 Block 55 ORIGINAL TOWN 06-13-09 Lot 1-2 Block 181 BANKS Lot N133.1/2' 1 Block 34 ORIGINAL TOWN 05-13-09 CITY ACREAGE 35-12-10 35-12-10 2.6 Acres Lot PT S/2 1 Block 11 ORIGINAL TOWN 05-13-09 35-12-10 3 Acres NE/4 SE/4 NE CORNER Lot PT 1 CITY ACREAGE 01-13-10 01-13-10 SUBDIVISION SE/4 NE/4 1 13 10 Lot 2 CITY ACREAGE 01-13-10 01-13-10 SUBDIVISION SE/4 NE/4 1 13 10 Lot 2 CITY ACREAGE 01-13-10 01-13-10 SUBDIVISION SE/4 NE/4 1-13-10 PT LOT 2 Lot 37 MITCHAM LANDING (IMP ONLY) 33-16-12 MOBILE HOME ONLY, LOT #37, MITCHAM LANDING CITY ACREAGE 07-13-09 07-13-09 MOBILE HOME ONLY BRADCO MH PARK-LOT #31 Lot 47 Block 7 GANNAWAY ADDN 05-13-09 24-13-11 1.32 Acres SE 1/4 SW 1/4 19-13-09 3 Acres 3A E OF RD SW1/4 SE1/4	57.91 69.75 57.25 452.49 271.27 113.11 111.87 106.01 57.25 57.25 1,261.66 88.23 777.29 207.28 20.09 166.78 619.76 13.10 703.49 686.75 230.71 8.83 132.22 38.67 20.09 218.42 60.17 309.38 75.84 146.47 413.99
DAVIS, PANSY DAVIS, SABRINA DAVIS, SALLY CAMPBELL ET AL DAVIS, SALLY ET VIR DAVIS, SANDRA GAIL DAVIS, SANDRA GAIL DAVIS, TIMOTHY AND LAVONICA DAWKINS, DONNIE FRED & BARBARA LEE AND KEE, MICHAE DAWKINS, JEREMY DE ANDRADE, JHONATAN GOMES DE ARAUJO, HENRIQUE DE ARMOND, ELIZABETH CAROL DE ARMOND, SHARON ET AL DE LEON, ANGEL JR DEAL, ANDREW & ANGELA DEARMOND, STEPHEN DOUGLAS DENNING, STONE A DENSMORE, RUSTY AND ERICKA DENTON, CURTIS EDWARD ET UX DODDS, CHRISTOPHER LYNN AND LAKEISHA DODDS, JONATHAN ET UX DODDSON, AMY DOFFITT, JESSICA DOGGETT, GEORGE & MARY DOGGETT, KEVIN DOGGETT, KENNETH & BLAKE AND BRADEN DOMINECK, MONICA DOMINECK, MONICA DOMINECK, MONICA	Lot 8 Block 2 BELAIRE SUB 01-13-10 Lot E47' OF 49 CITY ACREAGE 31-12-09 31-12-09 Lot PT 6 CITY ACREAGE 31-12-09 31-12-09 33-13-11 0.5 Acres SW COR NW/4 SW/4 WITH MOBILE HOME Lot PT 1 & 2 Block 49 ORIGINAL TOWN 06-13-09 S70' LOT 1 & 20'E& WX70' LOT 2 Lot 4 LESS N60' Block 4 RICHARDSON ADDN-WARREN 01-13-10 17-12-09 0.75 Acres PT OF NE/4 SE/4 Lot SE PT 1 Block 22 ORIGINAL TOWN 31-12-09 Lot 2 Block 2 SPLAWN ADDN-WARREN 05-13-09 Lot 5 Block 1 RIDGEWOOD ADDN-WARREN 05-13-09 Lot 6 Block 1 RIDGEWOOD ADDN-WARREN 05-13-09 28-12-09 10.16 Acres PT SE SW MPDA BEG SW N00' W213.86' N51*2329.36' N56* E318.60' S49*E367.22' S71* E135.87' S48*E222.26'W1049.81 Lot W PT. 19 CITY ACREAGE 31-12-09 31-12-09 0.47 Acres Lot E Block 2 RICHARDSON ADDN-WARREN 01-13-10 0.52 Acres 35-13-09 0.36 Acres LOT 7 AT POTLATCH HUDSPETH BAY SUBDIVISION BEING A PART OF THE SE/4 OF THE NW/4 AND A PART OF THE SW/4 OF THE SW/4 AND A PART OF THE SW/	57.91 69.75 57.25 452.49 271.27 113.11 111.87 106.01 57.25 57.25 1,261.66 88.23 777.29 207.28 20.09 166.78 619.76 13.10 703.49 686.75 230.71 8.83 132.22 38.67 20.09 218.42 60.17 309.38 75.84 146.47 413.99 262.46 38.67 168.47
DAVIS, PANSY DAVIS, SABRINA DAVIS, SALLY CAMPBELL ET AL DAVIS, SALLY ET VIR DAVIS, SANDRA GAIL DAVIS, TIMOTHY AND LAVONICA DAWKINS, DONNIE FRED & BARBARA LEE AND KEE, MICHAE DAWKINS, JEREMY DE ANDRADE, JHONATAN GOMES DE ARAUJO, HENRIQUE DE ARMOND, ELIZABETH CAROL DE ARMOND, ELIZABETH CAROL DE ARMOND, SHARON ET AL DE LEON, ANGEL JR DEAL, ANDREW & ANGELA DEARMOND, STEPHEN DOUGLAS DENNING, STONE A DENSMORE, RUSTY AND ERICKA DENTON, CURTIS EDWARD ET UX DODDS, CHRISTOPHER DODDS, CHRISTOPHER LYNN AND LAKEISHA DODDS, JONATHAN ET UX DODDS, JONATHAN ET UX	Lot 8 Block 2 BELAIRE SUB 01-13-10 Lot E47' OF 49 CITY ACREAGE 31-12-09 31-12-09 33-13-11 0.5 Acres SW COR NW/4 SW/4 WITH MOBILE HOME Lot PT 1 & 2 Block 49 ORIGINAL TOWN 06-13-09 S70' LOT 1 & 20'E& WX70' LOT 2 Lot 4 LESS N60' Block 4 RICHARDSON ADDN-WARREN 01-13-10 17-12-09 0.75 Acres PT OF NE/4 SE/4 Lot SE PT 1 Block 22 ORIGINAL TOWN 31-12-09 Lot 2 Block 2 SPLAWN ADDN-WARREN 05-13-09 Lot 5 Block 1 RIDGEWOOD ADDN-WARREN 05-13-09 Lot 5 Block 1 RIDGEWOOD ADDN-WARREN 05-13-09 28-12-09 10.16 Acres PT SE SW MPDA BEG SW N00" W213.86' N51"E329.36' N56" E318.60' S49"E367.22' S71" E135.87' S48"E222.26'W1049.81 Lot W PT. 19 CITY ACREAGE 31-12-09 31-12-09 0.47 Acres Lot E Block 2 RICHARDSON ADDN-WARREN 01-13-10 0.52 Acres 35-13-09 0.36 Acres LOT 7 AT POTLATCH HUDSPETH BAY SUBDIVISION BEING A PART OF THE SE/4 OF THE NW/4 AND A PART OF THE NE/4 OF THE NW/4 AND A PART OF THE NW/4 AND A PART OF THE NE/4 OF THE NW/4 AND A PART OF THE NE/4 OF THE NW/4 AND A PART OF THE NE/4 OF THE NW/4 AND A PART OF THE NE/4 OF THE NW/4 AND A PART OF THE NE/4 OF THE NW/4 AND A PART OF THE NE/4 OF THE NW/4 AND A PART OF THE NE/4 OF THE NW/4 AND A PART OF THE NE/4 OF THE NW/4 AND A PART OF THE NE/4 OF THE NW/4 AND A PART OF THE NE/4 OF THE NW/4 AND A PART OF THE NE/4 OF THE NW/4 AND A PART OF THE NE/4 OF THE NW/4 AND A PART OF THE NE/4 OF THE NW/4 AND A PART OF THE NE/4 OF THE NW/4 AND A PART OF THE NE/4 OF THE NW/4 AND A PART OF THE NE/4 OF THE NW/4 AND A PART OF THE NE/4 OF THE NW/4 AND A PART OF THE NE/4 OF THE NW/4 AND A PART OF THE NW/4 AND	57.91 69.75 57.25 452.49 271.27 113.11 111.87 106.01 57.25 57.25 1,261.66 88.23 777.29 207.28 20.09 166.78 619.76 13.10 703.49 686.75 230.71 8.83 132.22 38.67 20.09 218.42 60.17 309.38 75.84 146.47 413.99 262.46 38.67
DAVIS, PANSY DAVIS, SABRINA DAVIS, SALLY CAMPBELL ET AL DAVIS, SALLY ET VIR DAVIS, SANDRA GAIL DAVIS, SANDRA GAIL DAVIS, TIMOTHY AND LAVONICA DAWKINS, DONNIE FRED & BARBARA LEE AND KEE, MICHAE DAWKINS, JEREMY DE ANDRADE, JHONATAN GOMES DE ARAUJO, HENRIQUE DE ARMOND, ELIZABETH CAROL DE ARMOND, SHARON ET AL DE LEON, ANGEL JR DEAL, ANDREW & ANGELA DEARMOND, STEPHEN DOUGLAS DELACRUZ, KIMBERLY AVALOS DENNING, STONE A DENSMORE, RUSTY AND ERICKA DENTON, CURTIS EDWARD ET UX DODDS, CHRISTOPHER LYNN AND LAKEISHA DODDS, JONATHAN & COZETTA DODDS, JONATHAN ET UX DODDSON, AMY DOFFITT, JESSICA DOGGETT, GEORGE & MARY DOGGETT, KEVIN DOGGETT, SHAWN DOHERTY, KENNETH & BLAKE AND BRADEN DOMINECK, MONICA DONALDSON, ROGER DOOLIN, JERRY LEE DORHAM, ANNIE MAE DORHAM, ANNIE MAE	Lot 8 Block 2 BELAIRE SUB 01-13-10 Lot E47' OF 49 CITY ACREAGE 31-12-09 31-12-09 Lot PT 6 CITY ACREAGE 31-12-09 31-12-09 33-13-11 0.5 Acres SW COR NW/4 SW/4 WITH MOBILE HOME Lot PT 1 & 2 Block 49 ORIGINAL TOWN 06-13-09 S70' LOT 1 & 20'E& WX70' LOT 2 Lot 4 LESS N60' Block 4 RICHARDSON ADDN-WARREN 01-13-10 17-12-09 0.75 Acres PT OF NE/4 SE/4 Lot SE PT 1 Block 22 ORIGINAL TOWN 31-12-09 Lot 2 Block 2 SPLAWN ADDN-WARREN 05-13-09 Lot 5 Block 1 RIDGEWOOD ADDN-WARREN 05-13-09 Lot 6 Block 2 RICHARDSON ADDN-WARREN 05-13-09 Lot 6 Block 2 RICHARDSON ADDN-WARREN 01-13-10 0.52 Acres 35-13-09 0.36 Acres LOT 7 AT POTLATCH HUDSPETH BAY SUBDIVISION BEING A PART OF THE SE/4 OF THE NE/4 OF THE SW/4 AND A PART OF THE SW/4 OF THE NW/4 AND A PART OF THE SW/4 OF THE NW/4 AND A PART OF THE SW/4 OF THE NW/4 AND A PART OF THE SW/4 OF THE NW/4 AND A PART OF THE SW/4 OF THE NW/4 AND A PART OF THE SW/4 OF THE NW/4 AND A PART OF THE SW/4 OF THE NW/4 AND A PART OF THE SW/4 OF THE NW/4 AND A PART OF THE SW/4 OF THE NW/4 AND A PART OF THE SW/4 OF THE NW/4 AND A PART OF THE SW/4 OF THE NW/4 AND A PART OF THE SW/4 OF THE NW/4 AND A PART OF THE SW/4 OF THE NW/4 AND A PART OF THE SW/4 OF THE NW/4 AND A PART OF THE SW/4 OF THE NW/4 AND A PART OF TH	57.91 69.75 57.25 452.49 271.27 113.11 111.87 106.01 57.25 57.25 1,261.66 88.23 777.29 207.28 20.09 166.78 619.76 13.10 703.49 686.75 230.71 8.83 132.22 38.67 20.09 218.42 60.17 309.38 75.84 146.47 413.99 262.46 38.67 226.71 57.25 36.19
DAVIS, PANSY DAVIS, SABRINA DAVIS, SALLY CAMPBELL ET AL DAVIS, SALLY ET VIR DAVIS, SANDRA GAIL DAVIS, TIMOTHY AND LAVONICA DAWKINS, DONNIE FRED & BARBARA LEE AND KEE, MICHAE DAWKINS, JEREMY DE ANDRADE, JHONATAN GOMES DE ARAUJO, HENRIQUE DE ARMOND, ELIZABETH CAROL DE ARMOND, SHARON ET AL DE LEON, ANGEL JR DEAL, ANDREW & ANGELA DEARMOND, STEPHEN DOUGLAS DELACRUZ, KIMBERLY AVALOS DENNING, STONE A DENSMORE, RUSTY AND ERICKA DENTON, CURTIS EDWARD ET UX DODDS, CHRISTOPHER DODDS, CHRISTOPHER LYNN AND LAKEISHA DODDS, JONATHAN ET UX DODDSON, AMY DOFFITT, JESSICA DOGGETT, GEORGE & MARY DOGGETT, KEVIN DOGGETT, KENNETH & BLAKE AND BRADEN DOMINECK, MONICA DONALDSON, ROGER DOOLIN, JERRY LEE DORHAM, ANNIE MAE	Lot 8 Block 2 BELAIRE SUB 01-13-10 Lot E47' OF 49 CITY ACREAGE 31-12-09 31-12-09 Lot PT 6 CITY ACREAGE 31-12-09 31-12-09 33-13-11 0.5 Acres SW COR NW/4 SW/4 WITH MOBILE HOME Lot PT 1 & 2 Block 49 ORIGINAL TOWN 06-13-09 S70' LOT 1 & 20'E& WX70' LOT 2 Lot 4 LESS N60' Block 4 RICHARDSON ADDN-WARREN 01-13-10 17-12-09 0.75 Acres PT OF NE/4 SE/4 Lot SE PT 1 Block 22 ORIGINAL TOWN 31-12-09 Lot 2 Block 2 SPLAWN ADDN-WARREN 05-13-09 Lot 5 Block 1 RIDGEWOOD ADDN-WARREN 05-13-09 Lot 6 Block 2 RICHARDSON ADDN-WARREN 01-13-10 0.52 Acres 35-12-09 10.16 Acres PT SE SW MPDA BEG SW N00* W213.86' N51*E329.36' N56" E318.60' S49*E367.22' S71* E135.87' S48*E222 26*U1049.81 Lot W PT. 19 CITY ACREAGE 31-12-09 31-12-09 0.47 Acres Lot E Block 2 RICHARDSON ADDN-WARREN 01-13-10 0.52 Acres 35-13-09 0.36 Acres LOT 7 AT POTLATCH HUDSPETH BAY SUBDIVISION BEING A PART OF THE SE/4 OF THE NW/4 AND A PART OF THE SW/4 OF THE NW/4 AND A PART OF THE SW/4 OF THE NW/4 AND A PART OF THE SW/4 OF THE NW/4 AND A PART OF THE SW/4 OF THE NW/4 AND A PART OF THE SW/4 OF THE NW/4 AND A PART OF THE SW/4 OF THE NW/4 AND A PART OF THE SW/4 OF THE NW/4 AND A PART OF THE SW/4 OF THE NW/4 AND A PART OF THE SW/4 OF THE NW/4 AND A PART OF THE SW/4 OF THE NW/4 AND A PART OF THE SW/4 OF THE NW/4 AND A PART OF THE SW/4 OF THE NW/4 AND A PART OF THE SW/4 AND A PART OF THE NW/4 AND A PART OF THE SW/4 OF THE NW/4 AND A PART OF THE SW/4 OF THE NW/4 AND A PART OF THE SW/4 AND A PART OF THE NW/4 AND A PART OF THE SW/4 OF THE NW/4 AND A PART OF THE SW/4 AND A PART OF THE NW/4 AND A PART OF THE SW/4 AND A PART OF THE NW/4 AND A PART OF THE SW/4 AND A PART OF THE NW/4 AND A PART OF THE SW/4 AND A PART OF THE NW/4 AND A PART OF THE SW/4 OF THE NW/4 AND A PART OF THE SW/4 OF THE NW/4 AND A PART OF THE SW/4 OF THE NW/4 AND A PART OF THE SW/4 AND A PART OF THE SW/4 OF THE NW/4 AND A PART OF THE SW/4 OF THE NW/4 AND A PART OF THE SW/4	57.91 69.75 57.25 452.49 271.27 113.11 111.87 106.01 57.25 57.25 1,261.66 88.23 777.29 207.28 20.09 166.78 619.76 13.10 703.49 686.75 230.71 8.83 132.22 38.67 20.09 218.42 60.17 309.38 75.84 146.47 413.99 262.46 38.67 168.47 226.71 57.25
DAVIS, PANSY DAVIS, SABRINA DAVIS, SALLY CAMPBELL ET AL DAVIS, SALLY ET VIR DAVIS, SANDRA GAIL DAVIS, TIMOTHY AND LAVONICA DAWKINS, DONNIE FRED & BARBARA LEE AND KEE, MICHAE DAWKINS, JEREMY DE ANDRADE, JHONATAN GOMES DE ARAUJO, HENRIQUE DE ARMOND, ELIZABETH CAROL DE ARMOND, SHARON ET AL DE LEON, ANGEL JR DEAL, ANDREW & ANGELA DEARMOND, STEPHEN DOUGLAS DENNING, STONE A DENSMORE, RUSTY AND ERICKA DENTON, CURTIS EDWARD ET UX DODDS, CHRISTOPHER DODDS, CHRISTOPHER DODDS, JONATHAN & COZETTA DODDS, JONATHAN ET UX DODDSON, AMY DOFFITT, JESSICA DOGGETT, GEORGE & MARY DOGGETT, KEVIN DOGGETT, KENNETH & BLAKE AND BRADEN DOMINECK, MONICA DONALDSON, ROGER DOOLIN, JERRY LEE DORHAM, ANNIE MAE DORHAM, ANNIE MAE	Lot 8 Block 2 BELAIRE SUB 01-13-10 Lot E47' OF 49 CITY ACREAGE 31-12-09 31-12-09 John Professor Cornell State St	57.91 69.75 57.25 452.49 271.27 113.11 111.87 106.01 57.25 57.25 1,261.66 88.23 777.29 207.28 20.09 166.78 619.76 13.10 703.49 686.75 230.71 8.83 132.22 38.67 20.09 218.42 60.17 309.38 75.84 146.47 413.99 262.46 38.67 168.47 226.71 57.25 36.19 136.55

Owner	Legal Description	Amoun
DOWDA, J.E. & BEVERLY	12-17-10 BLDG ONLY - PT SW/4 SE/4	12.7
DOWDA, JOE & BEVERLY (THE JOE & BEV- ERLY DOWDA FAMI	14-17-10 40 Acres SW/4 NW/4	748.4
DOWDA, JOE E & BEVERLY G (THE JOE & BEVERLY DOWDA	Lot PT LOTS 32 & 33 SYLVAN SUBD #2-WARREN 36-12-10	57.2
DOWDA, JOE E & BEVERLY G (THE JOE & BEVERLY DOWDA	Lot PT 33 SYLVAN SUBD #2-WARREN 36-12-10 PT LOT 33 30*81	57.2
DUCOTE, DILLON DUKE, DEBBIE ELLIS & EDWARDS, BRENDA	19-13-11 1.03 Acres NE 1/4 NE 1/4 08-12-09 7.46 Acres PT E/2 SW/4 NE/4 - PT NW COR SE/4 NE/4 -	3.3 13.3
ELLIS & PHILL DUKES, DEBBIE ELLIS	08-12-09 4.33 Acres PT N/2 SE/4 NE/4	155.5
DUNCAN, ALLAN TAYLOR	34-13-10 30 Acres W/2 NW SE; NW/4 SW SE	1,388.6
DUNCAN, FANESHIA DURDEN, DOROTHY JANE	CITY ACREAGE 07-13-09 07-13-09 MOBILE HOME ONLY Lot ALL Block 73 CITY OF HERMITAGE 31-14-10 MOBILE HOME	20.0 259.3
DYER, PERRY	Lot PT 7 CITY ACREAGE 07-13-09 07-13-09	38.6
EARNEST, STEVEN WAYNE EARNEST, STEVEN WAYNE	03-14-11 2 Acres NE COR SW/4 NW/4 Lot PT 7-A CITY ACREAGE 31-12-09 31-12-09 0.49 Acres	57.9 35.5
EDERINGTON, MARY ELIZABETH & CHARLES DIXON	18-14-11 20 Acres S/2 SW/4 NE/4	31.2
EDNGTON, ARNESHA	Lot 10 Block 52 CITY OF HERMITAGE 31-14-10	13.8
EDWARDS, BARBARA J. HEMPHILL EDWARDS, BILLY	Lot 7 & 8 RHINEHART ADDN-WARREN 36-12-10 MOBILE HOME 04-16-11 IMP ONLY ON 2 AC IN SE4 NE4	173.8
EDWARDS, MAX	13-13-11 BUILDING ON LATHAN HAIRSTON LAND	241.7
ELLIS, DWAYNE AND SHERYL	08-12-09 3.18 Acres COMMENCING AT THE NE CORNER OF THE SW1/4 OF THE NE1/4	129.5
ELLIS, GREGORY ELLIS, ROBERT CHASE AND ROSALYNDA	08-12-09 1 Acres PT SE/4 NE/4 12-13-11 5 Acres SOUTH HALF OF THE NE/4	302.8 725.9
ENGLAND, CHRIS	Lot 18 MITCHAM LANDING (IMP ONLY) 33-16-12 MOBILE HOME ONLY MITCHAM LANDING - LOT #18	111.4
ENGLAND, CHRIS & AMANDA	34-14-11 20 Acres MOBILE HOME N/2 SE/4 SE/4-W/MH	176.4
ENGLISH, LA'BERTHA & GRIER	Lot PT 3 CITY ACREAGE 01-13-10 01-13-10 LOT; PT 3, SW SE, 01-13-10	38.6
ESKRIDGE, SONJA L ETAL	Lot PT 6 Block 5 WATKINS ADDN - WARREN 06-13-09 E90' S68 1/3' OF LOT 6	337.2
EVERETT BEASLEY III	18-14-09 49 Acres E/2 NW/4 SW/4-20A; E 29A SW SW	85.6
EVERETT, PHILLIP J. M. & PATRICIA A. EVERETTE, FREDDIE & ALMA LEE	Lot 11 BRADLEY SUB 06-13-09 0.21 Acres NE/4 SE/4 & SE/4 SE/4 Lot PT 6 CITY ACREAGE 01-13-10 01-13-10 0.49 Acres LOT; PT6,	111.7
EVERETTE, FREDDIE ALMA LEE	SUB'D SE SE, 01-13-10 Lot 9 Block 3 BUTLERS ADDN 06-13-09 1 Acres (LIFE ESTATE TO	38.6
EZELL, BILLY AND BRENDA KAY	JERRY DOOLIN) Lot PT 3 Block 54 ORIGINAL TOWN 05-13-09	70.8
EZELL, BILLY WAYNE AND BRENDA KAY	Lot S34' 2 Block 54 ORIGINAL TOWN 05-13-09	254.8
EZELL, BRENDA K ETAL EZELL, GLORIA	Lot 3-12 & 3-13 Block 44 ORIGINAL TOWN 05-13-09 05-14-11 15.33 Acres SE 1/4 SE 1/4	195.5 24.8
FAMILY LEGACY VENTURE I, LLC	Lot 29 & PT 26-28 Block 3 MEEK ADDN-WARREN 05-13-09	23.8
FAMILY TREE LAND & TIMBER LLC FAMILY TREE LAND & TIMBER LLC	34-12-09 12 Acres SE COR SE1/4 SW1/4 10-13-09 10.45 Acres PT SW/4 SW/4	16.5 19.0
FAMILY TREE LAND & TIMBER LLC	26-14-11 2 Acres W RD NW/4 NW/4	4.2
FAMILY TREE LAND & TIMBER LLC FARMER, DAVID	27-14-11 38 Acres N CRK NE/4 NE/4 Lot E64' N100' OF 1 BELLS SUB OF WILSON ADDN 06-13-09	60.5 20.0
FARMER, DAVID	Lot M63' N100' OF 1 BELLS SUB OF WILSON ADDN 06-13-09	20.0
FARMER, DAVID	Lot NW COR 1 BELLS SUB OF WILSON ADDN 06-13-09	38.6
FARMER, DAVID	WATKINS ADDN - WARREN 06-13-09 MH ONLY SITING ON THE CHURCH'S LAND PARCEL #723-00056-000E	100.6
FARMER, DAVID RONALD FELLOWS, BEVERLY	Lot N 70' OF 1 E.N. WILSON ADDN 06-13-09 Lot PT 6-A CITY ACREAGE 31-12-09 31-12-09 0.66 Acres	38.6 47.3
FENISON, TRACY	Lot PT 1 CITY ACREAGE 01-13-10 01-13-10 0.3 Acres SUB'D SE/4 NE/4 1-13-10 PT LOT 1 75'X175'	189.8
FENISON, TRACY	Lot PT 1 CITY ACREAGE 01-13-10 01-13-10 0.2 Acres SUB'D SE/4 NE/4 1-13-10 PT LOT 1 50' X 175'	20.0
FENISON, TRACY A	Lot PT. 1 & 2 CITY ACREAGE 31-12-09 31-12-09	579.5
FERGUSON, JORDAN CARL FERGUSON, RENAY ET AL	03-15-10 13.2 Acres A PART OF THE SW1/4 OF THE SW1/4 OF SW1/4 Lot 8 Block 2 RICHARDSON ADDN-WARREN 01-13-10	202.3
FERRANDO, DANIEL & MARIBEL MERIDA	10-16-09 3.75 Acres PT W/4 SE/4 NE/4	506.3
FERRELL, LANCE & CARLA FILOGONIO, ROSSI MORALES	27-15-09 2.31 Acres PT FRL NW/4 SE/4 MEEK ADDN-WARREN 05-13-09 MOBILE HOME ONLY LOT #28	1,556.6
FISHER, JOHNNY & DEBRA	Lot 3 & S/2 OF 2 Block 4 SOUTHERN ADDN-WARREN 01-13-10	131.7
FISHER, JOHNNY RAY & CHRISTINE L MCDONALD	Lot PT 2 & ALL 2-A CITY ACREAGE 06-13-09 06-13-09 0.27 Acres LOT 2-A & NE COR OF LOT 2	38.6
FLEMING, DEBRA FLEMING, DEBRA	29-14-10 40 Acres S/2 N/2 NW W OF RD-20AC; E/2 SW/4 NW/4-20AC 14-15-11 39.3 Acres SW/4 SW1/4	63.3
FLEMING, DEBRA	22-15-11 118.12 Acres E/2 NE/4-79.61AC; SW/4 NE/4- 38.51AC	197.6
FLEMING, DEBRA	22-15-11 39.16 Acres ALL PT NW/4 SE/4 NORTH BEECH CREEK- 39.16AC	53.3
FORREST CITY & WYNNE SPORTSMAN CLUB, INC	31-14-09 5 Acres 5A NE COR NE1/4 SE1/4	903.4
FORREST, ALTON J. & BETTY	25-14-10 7 Acres PT W1/2 E1/2 NW1/4 NW1/4	13.7
FORREST, BETTY & JOHNSON, GERALD R JR	25-14-10 20 Acres W1/2 NW1/4 NW1/4	35.8
FORREST, MARTY & CHRISTINE FOSCUE, DAVID	Lot W 90' OF 17 H.L. TURNER ADDN 06-13-09 02-13-11 2 Acres 2A SW COR SW/4 SW/4	1,147.5 456.7
FOSCUE, DAVID & SHELIA	02-13-11 0.2 Acres PT SE COR SW/4 SW/4	15.0
FOSTER, SCHERRY FOSTER, SCHERRY	Lot N PT 1 Block 37 ORIGINAL TOWN 05-13-09 N PT LOT 1 (65'X420') Lot 4 Block 4 VAN VALKENBURG ADDN-WARREN 05-13-09	453.7 1,127.1
FOSTER, SCHERRY	Lot S PT 30' X 100' Block 5 VAN VALKENBURG ADDN-WARREN 05-13- 09	253.0
FOSTER, SCHERRY E.	27-13-10 8 Acres E 8A SE/4 SW/4	643.2
FOX, VICKY AND JAMIE FRAZIER, JAMES,WILLIE &GEORGIA	16-12-09 MOBILE HOME ONLY LATHAN STEDMAN LAND Lot E/2 16 & E/2 17 CITY ACREAGE 01-13-10 01-13-10 0.25 Acres LOT;	105.8 20.0
	E/2 16 & E/2 17, SUB'D SE SE, 01-13-10 01-13-10 0.25 ACRES LOT; E/2 16 & E/2 17, SUB'D SE SE, 01-13-10	51.
FULLER, MICHAEL FULLER, MICHAEL L	21-15-10 2 Acres PT SW1/4 NW1/4	109.0
FUNDERBURG, SHERRY	09-14-11 16.38 Acres N 1/2 OF THE N 1/2 OF THE NW 1/4 16.38 ACRES	144.2
GANNAWAY, EARNESTINE GANT, GLORIA	Lot 40 Block 3 CLOVERDALE 04-13-09 Lot 12 & S1/2 10 Block 2 BLANKINSHIP ADDN 01-13-10	282.8 560.9
GARAY, NORMA	Lot N1/2 3 Block 26 ORIGINAL TOWN 31-12-09	181.2
GARCIA, ERNESTO & RAMIREZ, MARIA CASTILLO	Lot PT 1 & 2 Block 2 VAN VALKENBURG ADDN-WARREN 05-13-09 S 20' LOT 1 & 50' LOT 2 BLOCK 2	179.3
GARCIA, MANRIQUE & PEDROZA, MARIA GARCIA, MANRIQUE & PEDROZA, MARIA G	Lot PT 6 CITY ACREAGE 31-12-09 31-12-09 155' X 420' PT LOT 6 Lot PT 6 CITY ACREAGE 31-12-09 31-12-09 420' X 90' PT LOT 6	123.5 676.7
GARCIA, MANRIQUE ***VOID***	CITY ACREAGE 07-13-09 07-13-09 This parcel was also on Yeni Charicata CAMERON MH PARK LOT 7 S/D SE/4 NE/4 7-13-9 PT LOTS	46.1
GARCIA, MARK ALEJANDRO	1C& 1D Lot 6 Block 50 CITY ACREAGE 06-13-09 06-13-09 LOT 6 BLK 50 MO-	283.3
GARDNER, MARY DEAN	BILE HOME NE/4 SW/4 6-13-9 (SUB'D LOT 9 & 10) 02-15-11 5 Acres PT N/2 NW/4 SE/4	12.8
GARDNER, MARY DEAN	02-15-11 5 Acres PT N/2 NW/4 SE/4 PT N/2 NW/4 SE/4 02-15-11 5 Acres PT N/2 NW/4 SE/4 PT N/2 NW/4 SE/4	125.6
GARSEE, DENNIS J	15-14-11 BUILDING ONLY (SPRINGHILL COMMUNITY HUNTING CLUB)	24.0
GATES, GLENN (CONTRACT TO MIGUEL & WARIA GONZALEZ)	29-13-09 5.01 Acres PT SW/4 SW/4 & PT NW/4 SW/4	138.7
GATES, KEITH	11-16-11 5.75 Acres BEG AT THE SW CORNER OF THE NE 1/4 OF THE NW1/4 THENCE EAST 565.7FT TO POB THENCE EAST 188.57FT	8.8
	THENCE NORTH PARALLEL TO THE WEST LINE OF THE NE 1/4 OF THE NW 1/4 1320FT TO THE NORTH LINE OF SAID FORTY THENCE	
GATHRIGHT, DUSTIN	WEST 188.57FT TO THE NE CORNER OF THE TRACT A 03-17-12 HOME ONLY HERE ON SAM FAIRRIS LAND	29.7
GAVIN, MACK & BONNIE	Lot 54 GODFREY LANDING (RIVER) 12-17-10 PT SW SE & PT NW NE SEC 12 & 13-17-10	69.1
GIBBS, KRESTON	Lot PT 10 & 18 CITY ACREAGE 01-13-10 01-13-10 1 Acres	518.1
·	12-15-12 2 Acres MOBILE HOME PT NE1/4 NE1/4 SE1/4	125.6

ember 22, 2023	Pa	age 3B
Owner	Legal Description	Amount
GILBERT, CARNICE GILBERT, CARNICE ET UX	12-15-12 1 Acres PT NW1/4 NE1/4 SE1/4 12-15-12 1 Acres NE COR NE1/4 SE1/4	35.34 8.99
GILBERT, DORRIS	12-15-12 MOBILE HOME ONLY-CORNICE GILBERT LAND-NE SE	12.78
GILBERT, NORMA SUE GILL, FRANCINE & BUTLER, RUFUS SR	12-15-12 1 Acres PT NE1/4 NE1/4 SE1/4 CITY ACREAGE 06-13-09 06-13-09	35.34 460.03
GILMORE, HELEN	Lot 2 Block 3 LINCOLN PARK ADDN-WARREN 08-13-09 LINCOLN PARK	26.28
GIRTMAN, AVISTINE	ADDN LOT 2 BLK3 Lot W/2 LOT 1 CITY ACREAGE 01-13-10 01-13-10 0.21 Acres	156.38
GIRTMAN, ELLEN (RICHARD)	30-14-10 0.5 Acres PT W1/2 SE1/4 SW1/4	22.93
GLOSSON, TERRELL AND MERCEDES GOINS, LEMMIE C/O LUCILLE BLUEFORD	Lot 17 CITY ACREAGE 31-12-09 31-12-09 0.5 Acres Lot N/2 31 CITY ACREAGE 32-12-09 32-12-09	36.19 57.25
GOLD DIGGER LAND CO LLC	10-13-11 19.47 Acres PT W/2 NW/4	31.16
GOLD DIGGER LAND CO. LLC GOMEZ. GERARDO	09-13-11 0.81 Acres NW 1/4 NE 1/4 SW CORNER NW 1/4 SW 1/4 GANNAWAY ADDN 05-13-09 MOBILE HOME ONLY - #6 GANNAWAY	2.81 32.48
GONZALES, SALVADOR	ADDN LAURA LEA LANE	20.09
,	MEEK ADDN-WARREN 05-13-09 MOBILE HOME ONLY SPACE #9B- MYRTLE TR PARK MEEK ADDN	
GONZALEX, MIQUEL	GANNAWAY ADDN 05-13-09 MOBILE HOME ONLY - #18 GANNAWAY ADDN LAURA LEA LANE	36.19
GONZALEZ, DELFINO & EVA GONZALEZ, FRANCISCO & RINCON, M.	Lot 5 Block 1 CLOVERDALE 04-13-09 Lot S 10' 16 & 17 BRADLEY SUB 06-13-09 0.55 Acres	612.42 404.79
JOSEFINA DE LA GONZALEZ, HUGO & DANIELLE	22-12-10 8 Acres SE 1/4 SE 1/4	436.98
GONZALEZ, HUGO & DANIELLE	23-12-10 8 Addes SE 1/4 SE 1/4 23-12-10 8.73 Acres W/2 SW/4 SW/4	24.49
GONZALEZ, JUAN JOSE DELA FUENTE	Lot 1 & N1/2 3 Block 2 BLANKINSHIP ADDN 01-13-10	147.17
GOODMAN, MORRIS GORMAN, CHARLES ET UX	15-13-10 RV AND SHED SITTING ON J BURKS LAND Lot 6 & S/2 OF 5 Block 4 WATKINS ADDN - WARREN 06-13-09	9.40 9.04
GOULD, IDA	Lot 6 CITY ACREAGE 01-13-10 01-13-10 2.5 Acres LOT 6, SW SE, 01-13-10	38.67
GRANADOS, LUIS AND DEANDA, KIIARA	Lot 15 Block 29 ORIGINAL TOWN 06-13-09	379.39
GRANODOS, ORLANDO	GANNAWAY ADDN 05-13-09 MOBILE HOME ONLY - #13 GANAWAY ADDN LAURA LEA LANE	39.91
GREEN, EARNEST JAMES	20-16-09 25 Acres PT SW1/4 SE1/4	36.90
GREEN, ERNEST ETAL GREEN, OTIS	34-15-09 40 Acres NW/4 NE/4 23-14-11 BLDG ONLY ON SE/4 NW/4	529.71 40.98
GREEN, OTIS & SAMELLO	Lot 14-17 Block 18 ORIGINAL TOWN 32-12-09	308.77
GREEN, OTIS & SAMELLO	Block 18 ORIGINAL TOWN 32-12-09 BLDG.ONLY BLK 18 - LOT 17 ORIGINAL TOWN	190.45
GREENWOOD, EBONY	Lot PT 5 CITY ACREAGE 06-13-09 06-13-09 PT N1/2 5 & S1/2 L5 (160'X80')	20.09
GREENWOOD, EBONY	Lot PT 6 CITY ACREAGE 06-13-09 06-13-09 S80' LOT 6	20.09
GREENWOOD, JASON D & AMANDA S	01-13-10 0.93 Acres PT NE1/4 NW1/4	51.14
GRICE, FRANCES J GRICE, JAMES L ETAL	04-14-11 4 Acres PT SE COR SE/4 SW/4 08-14-11 20 Acres N/2 NE/4 NE/4	278.04 46.12
GRICE, JAMES L ETAL	09-14-11 16.38 Acres N/2 N/2 NW/4	8.27
GRICE, MARTHA V.	15-14-11 6.5 Acres PT S/2 SE/4 SW/4	16.37
GRICE, MARTHA V. GRICE, ROY & MARTHA KATE	15-14-11 10 Acres S/2 S/2 SW/4 SE/4 15-14-11 1 Acres PT SE/4 SW/4	30.57 35.34
GRICE, ROY JR.	15-14-11 MH ONLY ON MARTHA V. GRICE LAND-PT SE/4 SW/4	58.47
GRICE, ROY JR.	15-14-11 MH ONLY ON MARTHA V. GRICE LAND-PT SE/4 SW/4	106.42
GRICE, SUSAN GRIDER, MICHAEL S	18-13-11 1.9 Acres PT N/2 SE/4 SE/4 19-14-11 MH ONLY	197.23 102.47
GRIDER, MICHAEL S	Lot 53, 54 MITCHAM LANDING (IMP ONLY) 34-16-12 CAMP HOUSE ONLY, LOT # 53 & 54 MITCHAM LANDING	79.91
GUICE, WILLIAM H. & PAUL N.	0NLY,L01 # 53 & 54 MITCHAM LANDING 16-12-09 60 Acres NW/4 NE/4-40.00AC; W/2 SW/4 NE/4-20.00AC	100.45
GUTA LANDS USA	Lot 12 & 13 Block 3 LINCOLN PARK ADDN-WARREN 08-13-09	193.54
HAAS, EUGENE HALCLAY INC.	27-15-09 3.09 Acres PT NE NE, LOT 4, JOHNSVILLE ACRES Lot 1 & 2 Block 9 ORIGINAL TOWN 05-13-09	82.73
HALCLAY INC.	Block 9 ORIGINAL TOWN 05-13-09 Block 9 ORIGINAL TOWN 05-13-09 BLDG ONLY ON LOTS 1 & 2	1,303.06 287.71
HALES, DORA	24-14-10 2.26 Acres PT NW/4 NW/4	208.71
HALES, DORA HAMAKER FAMILY TRUST & BOWMAN, JANE	24-14-10 3.64 Acres PT NW/4 NW/4 07-13-11 40 Acres NE/4 SE/4	7.94 372.23
HAMAKER FAMILY TRUST & BOWMAN, JANE	08-13-11 1 Acres W RD NW/4 SW/4	46.62
HAMAKER, GARY DUANE	35-14-11 3.99 Acres PT NE/4 NE/4 SW/4	103.03
HAMAKER, JOHN HAMAKER, KELLY RENEE	29-13-10 5.54 Acres A STRIP OFF N SIDE NW1/4 NW1/4 Lot 7 BRADLEY SUB 06-13-09 0.63 Acres	993.00 192.31
HAMAKER, KEVIN LLOYD & WILLIAMS,	35-14-11 40 Acres SW/4 SW/4	63.68
CHRISTINA HAMAKER HAMAKER, NATHAN	35-14-11 1.5 Acres SE COR SE/4 NW/4	46.62
HAMAKER, ODIS	35-14-11 MOBILE HOME ONLY ON NATHAN HAMAKER LAND	22.36
HAMILTON, JULIE & HOGAN, ANGELA & STEPHENS, DONALD	Lot 10 EARL REYNOLDS LONGVIEW #4 30-15-08 PT N/2 NW	46.62
HAMILTON, SUNNI	13-14-12 11.44 Acres W/2 OF W 11.43A NW/4 SW/4 - 5.72AC; E/2 OF W 11.43AC NW/4 SW/4-5.72AC	19.24
HAMILTON, SUNNI & GREEN, THOMAS	Lot PT 1 & 2, 3-6 Block 118 CITY OF HERMITAGE 31-14-10 LOT 1 & 2,	240.01
HAMMOCK, RONNIE ETAL	LESS N 20' LOTS 3-6 02-13-10 0.5 Acres PT FRL NE/4 NE/4	34.21
HAMMOCK, TIMMY & DENISA	Lot 16 CITY ACREAGE 31-12-09 31-12-09	251.26
HAMMOCK, TIMMY & DENISA HAMMONS. MARY	Lot W/2 OF 17 CITY ACREAGE 31-12-09 31-12-09 Lot PT 1 CITY ACREAGE 36-12-10 36-12-10 0.75 Acres E/2 LOT 1. LESS	57.25
,	NW/4	43.62
HAMPTON, ANTHONY AND MARCELLE HAMPTON, BRIAN	30-14-11 MH ONLY PT FRL W/4 S/2 NW/4 Lot W 90' 22 BRADLEY SUB 06-13-09	94.57 38.67
HAMPTON, BRIAN	Lot 3 Block 5 SOUTHERN ADDN-WARREN 06-13-09	454.97
HAMPTON, CARLA	Lot 7 Block 3 O.F. BUTLER ESTATE 06-13-09 MOBILE HOME	38.67
HAMPTON, CHARLIE LEE	Lot PT 2 CITY ACREAGE 01-13-10 01-13-10 LOT; PT 2, SE/4 SE/4, 01-13-10	247.43
HAMPTON, CHARLIE LEE ET AL HAMPTON, DESTINY	29-16-09 5.8 Acres PT NW1/4 NW1/4 CITY OF HERMITAGE 31-14-10 MOBILE HOME ONLY ON PRETRES-	10.05 82.04
	CIA WALKER'S LAND.	
HAMPTON, ESTERLEAN	Lot 21 CITY ACREAGE 01-13-10 01-13-10 1.02 Acres LOT 21, SUB'D SE SE, 01-13-10	38.67
HAMPTON, ESTERLEAN	Lot PT 21 CITY ACREAGE 01-13-10 01-13-10 LOT; PT 21, SUB'D SE SE, 01-13-10	38.67
HAMPTON, GAIL	Lot PT 2 CITY ACREAGE 01-13-10 01-13-10 0.66 Acres LOT; PT 2, SE/4 SE/4, 01-13-10 MOBILE HOME	38.67
HAMPTON, GOODLOW & FRANCES	PT SE NW 01-13-10 0.9 Acres	51.70
HAMPTON, JOHNNIE	12-15-12 2 Acres PT NW/4 NE/4 SE/4	57.91
HAMPTON, KENNETH K & CAMBRI HAMPTON, KETRA	Lot PT 9 CITY ACREAGE 07-13-09 07-13-09 S PT OF W/2 LOT 9 Lot 1 & 2 Block 3 O.F. BUTLER ESTATE 06-13-09	38.67 75.84
HAMPTON, LEFUNGA	CITY OF HERMITAGE 31-14-10 SITE FOR RV/SHED	26.28
HAMPTON, LEFUNGA K.	28-16-09 PT NW NW	34.21
HAMPTON, LINDA HAMPTON, NANCY OR THEODORE	Lot E 70' 14 BELLS SUB OF WILSON ADDN 06-13-09 Lot 4 NEWMAN ADDN-WARREN 06-13-09	38.67 38.67
HAMPTON, NATASHA	Lot 6 BELLS SUB OF WILSON ADDN 06-13-09	78.32
HAMPTON, NATASHA	Lot 16 HERRING ADDN 01-13-10 SE/4 SE/4	38.67
HAMPTON, RODRICK LAQUINN HAMPTON, TERICA LA'SHUNN	Lot 3 Block 3 O.F. BUTLER ESTATE 06-13-09 Lot 16 Block 3 SOUTHERN ADDN-WARREN 01-13-10	195.41 739.32
HANCOCK, JOHN D & NICOLE	09-12-10 1 Acres SW COR SE/4 NE/4	1,112.33
HANCOCK, LOGAN AND SARA JANE	26-16-09 0.53 Acres A PART OF THE S1/2 OF THE NW1/4 COMMENCING AT THE SW CORNER OF SADI S1/2 NW 1/4	617.48
HANDLEY, JENNIFER L	08-14-09 20 Acres S/2 NW/4 SW/4	489.62
HANDS OF LOVE INC	Lot PT 2 & PT 3 PRIMMS ADDN 07-13-09 S1/2 E104' LOT 2; 14'X 104' LOT 3	244.34
HANDS OF LOVE, INC.	Lot PT 9 C Block 40 ORIGINAL TOWN 06-13-09	305.05
HANDS OF LOVE, INC.	Lot 9 Block 50 CITY ACREAGE 06-13-09 06-13-09 LOT 9 BLK 50 NE/4 SW/4 6-13-9 (SUB'D LOT 9 & 10)	117.34
HARDGRAVE, KENDRICK HARDING, MICHAEL	13-14-12 IMP ONLY (SITS ON 024-13003-004) Lot 14 & N/2 16 Block 2 BLANKINSHIP ADDN 01-13-10	28.01 127.36

Owner	Legal Description	Amoun
HARDING, OBIE HARDING, OBIE	Lot 4 & 5 Block 9 LINCOLN PARK ADDN-WARREN 08-13-09 Lot 13 & 14 Block 9 LINCOLN PARK ADDN-WARREN 08-13-09	51.00 192.3
HARDING, OBIE J & LONG, REGINA LEE	Lot 13 & 14 Block 9 LINCOLN PARK ADDN-WARREN 08-13-09 Lot 12 Block 9 LINCOLN PARK ADDN-WARREN 08-13-09	187.9
HARGIS, BARTON W	14-13-10 2.66 Acres PT SE SW BEG NE COR W210' S420' E210' N410' TO POB	1,762.7
HARGRAVES, BRANDON	13-14-12 MOBILE HOME ONLY ON NAKENA HARGRAVES LAND	72.5
HARGRAVES, NAKENA	13-14-12 1 Acres MOBILE HOME PT SE NE NE SEC 13 T14 R12 W/MH	104.88
HARPER, JAMES & KAMI	CITY ACREAGE 36-12-10 36-12-10 1.23 Acres MOBILE HOME	265.40
HARRIS, ANGELE & MITCHELL, RENEE (JACKIE)	Lot PT 38 CITY ACREAGE 32-12-09 32-12-09 S PT LOT 38 LESS E.83'	166.90
HARRIS, APRIL	11-13-10 2.75 Acres PT SE1/4 SE1/4	63.5
HARRIS, APRIL HARRIS, BRENDA H.	Lot W75' 19-1 Block 45 ORIGINAL TOWN 05-13-09 Lot N1/2 OF 1C CITY ACREAGE 01-13-10 01-13-10	436.39
HARRIS, BROOKE R	Lot PT 26 CITY ACREAGE 31-12-09 31-12-09	279.0
HARRIS, JOHN JR.	Lot PT 1 CITY ACREAGE 01-13-10 01-13-10	38.6
HARRIS, JOHN W.	Lot PT 1 CITY ACREAGE 01-13-10 01-13-10 SUB'D SE/4 NE/4 1-13-10 PT LOT 1	42.38
HARRIS, JOHN W. JR	Lot PT 1 CITY ACREAGE 01-13-10 01-13-10 0.34 Acres SUB'D SE/4 NE/4 1-13-10 PT LOT 1 75' X 195'	38.6
HARRIS, JOHN WILLIE JR. ET UX	Lot PT 1 CITY ACREAGE 01-13-10 01-13-10 0.15 Acres SUB'D SE/4	715.78
HARRIS, SANDRA & HARRIS, BOBBY &	NE/4 1-13-10 PT LOT 1 65' X 100' HERMITAGE CITY 31-14-10 31-14-10 0.75 Acres PT NE/4 NW/4	145.23
HARRIS, SHARON & HARRIS, VIVIAN	Lot S/2 OF 13 CITY ACREAGE 01-13-10 01-13-10 0.5 Acres LOT; S/2 OF	275.9
	13, NE SE, 01-13-10	
HARROD, CHARLES R AND ALMA HARTON, JASE	09-14-11 59.87 Acres SW/4 NW/4-; N/4 NW/4 SW/4- 30-12-09 47.36 Acres PART OF FRACTIONAL NW 1/4. NW CORNER OF	397.64 1,729.52
,	FRACTIONAL NW 1/4	
HARVEST OIL LIMITED PARTNERSHIP HARVEST OIL LIMITED PARTNERSHIP	34-16-12 10 Acres S/2 S/2 SE NW 34-16-12 20 Acres S/2 NW1/4 NW1/4	15.55 23.95
HATLEY, GREG	Lot 4 PINE ACRES SUB 01-13-10 MOBILE HOME	397.98
HAYES, JOHN M. ET UX	13-14-12 10.41 Acres PT S/2 SW/4	235.93
HAYES, JOHN M. ET UX	13-14-12 1.17 Acres PT E/2 NE/4 SE/4	39.29
HAYES, JONNIE M. HAYES, JONNIE M.	13-14-12 10.41 Acres PT S/2 SW/4 13-14-12 10.41 Acres PT S/2 SW/4	16.7
HAYES, JONNIE M.	13-14-12 1.17 Acres PT E/2 NE/4 SE/4	39.29
HAYES, MARTIN	Lot 9 Block 42 ORIGINAL TOWN 06-13-09	297.72
HAYES, RALPH	Lot PT 37 BRADLEY SUB 06-13-09 1 Acres 1A IN BRADLEY SUB'D (NE SE & SE SE) LOT 37 LESS E .5A	691.00
HAYES, RALPH W.	Lot 38 BRADLEY SUB 06-13-09 0.5 Acres NE SE & SE SE	38.6
HAYES, SALLY HAYS, DALLAS	Lot 5 HERRING ADDN 01-13-10 SE SE Lot 7-8 Block 88 BANKS	193.54 204.3
HAYS, JIMMY AND GAIL	35-13-09 1.31 Acres SE COR SW NW - 1.85AC; PT NE SW - 5.16AC; PT NW SW- 4.78AC	297.08
HAYS, JIMMY T.	35-13-09 BLDG ONLY LOT 4 POT'L HUDSPETH	105.30
HEGLER, ELIZABETH	Lot E/2 OF 4 Block 1 J.E. MARTIN 31-12-09 MOBILE HOME	166.38
HEMPHILL, CLYDE & CARLEAN	21-16-09 16 Acres S 16A NW1/4 SE1/4 22-16-09 3.33 Acres PT NW 1/4 SW NE MPDA BEG SW COR	27.59
HEMPHILL, CLYDE & CARLEAN	22-16-09 3.33 Acres PT NW 1/4 SW NE MPDA BEG SW COR N00*E21.68'N37*E52.49'N47* E61.81'N55*E54.56'N63*E63.87 N68*E121.24'N69*E65.83'N69*	11.08
HEMPHILL, CLYDE W.	22-16-09 1 Acres PT SW/4 SW/4 NE/4	56.92
HENDERSON, JOHN	Lot PT CHURCH LOT WOMBLE ADDN 32-12-09 56' X 159' OF CHURCH LOT	160.09
HENDERSON, MILLIE ESTATE	Lot PT 11 CITY ACREAGE 32-12-09 32-12-09	57.2
HENRY, BARBARA	31-12-10 0.25 Acres PT NE COR NE/4 NE/4	276.2
HENRY, BARBARA HENRY, BARBARA N	32-12-10 0.3 Acres PT NW1/4 NW1/4 Lot S/2 OF 17 CITY ACREAGE 32-12-09 32-12-09 80 X 150	156.99
HENRY, ELIZABETH ET AL	08-12-09 8.82 Acres PT W/4 SW/4 NE/4 AND PT SW/4 NE/4	16.98
HENRY, JOHN	31-12-10 0.75 Acres MOBILE HOME NE COR NE1/4 NE1/4	48.8
HENRY, JOHN HENRY, JOHN	32-12-10 0.74 Acres S RD NW/4 NW/4 Lot W PT 11 CITY ACREAGE 06-13-09 06-13-09 0.3 Acres	234.4
HENRY, JOHN AND BARBARA	Lot 13 Block 49 ORIGINAL TOWN 06-13-09	285.2
HENRY, JOHN R AND BARBARA	Lot PT 4 (NW COR) CITY ACREAGE 07-13-09 07-13-09	537.9
HENRY, JOHN R AND BARBARA N	Lot 13 & N1/2 15 Block 1 BLANKINSHIP ADDN 01-13-10 Lot 17 & S1/2 15 Block 1 BLANKINSHIP ADDN 01-13-10	635.2
HENRY, JOHN R AND BARBARA N HENRY, JOHN R AND BARBARA N	Lot 7 & 51/2 13 Block 1 BLANKINSHIP ADDIN 01-13-10 Lot 7 & 7-A Block 3 RICHARDSON ADDN-WARREN 01-13-10	668.69
HENRY, JOHN R.	Lot 4 Block 4 SOUTHERN ADDN-WARREN 01-13-10	191.00
HENRY, JOHN R.	Lot 24 CITY ACREAGE 06-13-09 06-13-09 LOT 24 SUB'D NE SE	376.29
HERMAN, CHAD	Lot 38 MITCHAM LANDING (IMP ONLY) 33-16-12 MOBILE HOME ONLY MITCHAM LANDING - LOT #38	21.2
HERMAN, CHAD	Lot 76 MITCHAM LANDING (IMP ONLY) 33-16-12 IMP ONLY LOT 76	28.5
HERNANDEZ, AMICAR MORALES AND ROMERO, FRANCISCA JU	Lot 11 BELLS SUB OF WILSON ADDN 06-13-09	320.5
HERNANDEZ, GUSTAVO	07-13-09 2.5 Acres N 5 acres East 1/2 of center 440 feet less SE 1/4 NE 1/4	2.0
HERNANDEZ, JOSE LUIS	Lot M 74' OF 2 CITY ACREAGE 31-12-09 31-12-09	267.99
HERRING, DANIEL LEE HERRING, DANIEL LEE	Lot E 80' 2 Block 29 ORIGINAL TOWN 06-13-09 Lot 7 Block 9 GANNAWAY ADDN 05-13-09	512.00 348.4
HERRING, DOUG	26-13-10 39.37 Acres PT SW/4 SW/4	81.8
HERRING, DOUG	26-13-10 0.63 Acres PT SW SW	878.23
HERRING, DOUG HERRING. TED DOUGLAS & PAULA	35-13-10 0.38 Acres PT NW NW 35-13-10 39.62 Acres PT NW1/4 NW1/4	28.0° 65.7°
HGW INVESTMENTS LLC	03-16-09 60.24 Acres TRACT 1 NW 1/4 OF THE SE 1/4 13.52 AC	110.64
	TRACT 2 PART OF THE WEST HALF OF THE SE 1/4 AND PART OF THE SE 1/4 OF THE SW 1/4 23.36 AC TRACT 3 PART OF THE SE 1/4 OF THE SW 1/4 AND PART OF THE SW 1/4 OF THE SE 1/4 23.36 AC	
HICKS, JEFFERY A	12-15-12 PT NE1/4 NW1/4 SE1/4 IMP ONLY OFF OF 025-12035-000	68.1
HILL, AMANDA CAROLYNE	Lot 18 FIKE & HOLLINGSWORTH 06-13-09	798.1
HILL, DANA MARIE	Lot 23 & PT 15 & 16 Block 26 ORIGINAL TOWN 31-12-09 LOT 23 & W 15' LOT 16 & E 16'10" FRT 216' LOT 15	894.2
HILL, ED	MEEK ADDN-WARREN 05-13-09 MOBILE HOME ONLY SPACE #17-MYRTLE TR PARK MEEK ADDN	20.0
HILL, EDGAR	MEEK ADDN-WARREN 05-13-09 MOBILE HOME ONLY MYRLE TRAIL-	20.0
HILL, EDGAR D & DAINA L	ER PARK- LOT #35 MEED ADDN 07-13-11 1 Acres NE COR SE/4 NE/4	46.6
HILL, EDGAR D. & DAINA L.	07-13-11 MH ONLY SITS ON 017-07001-000	27.4
HILL, EDGAR D. & DAINA L.	08-13-11 1.5 Acres NW COR W/2 SW/4 NW/4	74.8
HILL, KATHY ANN HILL, MARY	Lot ALL Block 56 CITY OF HERMITAGE 31-14-10 Lot 4 & W PT 5 Block 3 MEEK ADDN-WARREN 05-13-09	23.8
HILLSBORO INLET LLC	Lot 10 CITY ACREAGE 31-12-09 31-12-09 0.25 Acres	22.5
HINDS, CAMERON	Lot 12 Block 7 HAMILTON ESTATE 06-13-09	63.4
HINES, EDWARD E & BOBBIE	Lot PT 1 LASITER - WARREN 07-13-09 0.42 Acres PT SW/4 NE/4 CITY ACREAGE 07-13-09 07-13-09 0.67 Acres SUB'D SW NW 07-13-09	38.6°
HINES, EDWARD EARL & BOBBIE HINES, LENCHESTER & GEORGIA	36-15-11 10 Acres (2) HOUSES ON THIS PARCEL. PT NW1/4 SE1/4	34.19
HINES, STEVEN & SUSANNE	CITY ACREAGE 12-13-10 12-13-10 1.41 Acres PT NE SE	421.62
HINES, WILLIAM L & KYWANDA	14-12-10 5.84 Acres PT SE/4 NE/4	3,970.74
HOLLINGSWORTH, JASON L & BRANDY HOLLINGSWORTH, LACEY	31-13-11 20.33 Acres MOBILE HOME ONLY ROBERT FRANKLIN LAND 23-14-11 6.25 Acres PT N/2 SW/4 SW/4	152.59 16.2
HOLLINGSWORTH, LACEY	23-14-11 MOBLE HOME ONLY ON LINDA BOYETTE LAND	39.2
,	Lot 8-A CITY ACREAGE 31-12-09 31-12-09 0.63 Acres	482.84
	03-12-10 1.86 Acres PT OF FRL NE NW	95.70
	09-12-10 0.5 Acres SE 1/4 NE 1/4 25-14-10 5 Acres PT E1/2 NW NW MH	129.86
.	Lot PT 7, 8 & 9 Block 6 CULBREATH & PIERCE 01-13-10 W40' LOT 7;	49.82
	LOT 8; & E49' LOT 9 Block 6 CULBREATH & PIERCE 01-13-10 MOBILE HOME ONLY	48.00
HOOPER CHANEL	T DROWN OF A COUNTY OF THE COU	40.0
HOLLINGSWORTH, PAULA K ET VIR HOOD, JESSE & AMY HOOD, JESSE ELLIS & AMY MARIE HOOKS, RUSSELL & REBECCA HOOPER, CHANEL	Lot 8-A CITY ACREAGE 31-12-09 31-12-09 0.63 Acres 03-12-10 1.86 Acres PT OF FRL NE NW 09-12-10 0.5 Acres SE 1/4 NE 1/4 25-14-10 5 Acres PT E1/2 NW NW MH Lot PT 7, 8 & 9 Block 6 CULBREATH & PIERCE 01-13-10 W40' LOT 7;	48
	Block 6 CUI BREATH & DIEDCE 01-13-10 MOBILE HOME ONLY	48.0
HOOPER, CHANEL HOOPER, JAMES L. ET UX	Lot NW PT 11 Block 22 ORIGINAL TOWN 31-12-09	59.7

ember 22, 2023	The Eagle Den	nocrat
Owner	Legal Description	Amount
HOOPER, JAMES R. HOOPER, VERDA	Lot PT 11 Block 22 ORIGINAL TOWN 31-12-09 Lot PT 13 CITY ACREAGE 31-12-09 31-12-09	1,077.56 57.25
HOOPER, VERDA MAE	Lot 48 CITY ACREAGE 31-12-09 31-12-09	57.25
HOPPER, ALISA K	02-13-10 2 Acres PT NE/4 SE/4	914.19
HOSKINS, RONALD L. JR. HOYLE, JOHN M.	15-14-11 MH ONLY ON PT E/4 NW/4 SW/4	105.85 118.68
,	Lot PT 21 Block 38 ORIGINAL TOWN 06-13-09 PT LOT 21; (S72' E165.66' N68.6' & NW171') BLOCK 38	
HUDSON, LONDA C.	Lot PT 11 & PT 12 Block 4 WATKINS ADDN - WARREN 06-13-09 26 2/3' LOT 11 & S33 1/3' LOT 12	38.67
HUDSON, LONDA C.	Lot S76 2/3' OF 11 Block 4 WATKINS ADDN - WARREN 06-13-09	46.73
HUERTA, MARIA O HUNTER, STACY ROSS & COURTLAND	Lot 1 Block 45 SUBD OF LOT 1 05-13-09 Lot 17 Block 26 ORIGINAL TOWN 31-12-09	437.01 812.51
HURTADO, ISRAEL	CITY OF HERMITAGE 31-14-10 MOBILE HOME ONLY SITS ON -800-	49.19
IVEY, DESHAY	00188-000 Lot 10 Block 46 ORIGINAL TOWN 05-13-09	298.24
IVEY, DORINDA D & RYAN, DAN W	08-15-10 40 Acres SE1/4 NE1/4	59.94
J & H LOGGING COMPANY	30-12-09 BUILDING ONLY NW/4 NW/4	9.40
JACINTO, JOSE & VALDEZ, MAGDALENA JACINTO, JOSE & VALDEZ, MAGDALENA	Lot 4-A Block 47 ORIGINAL TOWN 06-13-09 Lot S1/2 4 Block 47 ORIGINAL TOWN 06-13-09	519.39 57.25
JACKSON, CHARLIE	Lot PT 2 (48'X124') CITY ACREAGE 01-13-10 01-13-10	38.67
JACKSON, GARRICK & BESS, ASIA	Lot PT 20 CITY ACREAGE 06-13-09 06-13-09 0.23 Acres N PT OF LOT 20	38.67
JACKSON, LARRY	13-14-12 MH ONLY ON TERRY GOLDEN LAND	62.99
JACKSON, TERRENCE JR.	CITY ACREAGE 01-13-10 01-13-10 BLDG ONLY; SUB'D SW/4 SE/4 S PT LOT 13 (LEE LOWE)	12.65
JAIMES, BENIT AND PERALTA, DAVID	01-14-10 10.4 Acres NW1/4 NE1/4	19.58
JANKOWSKI, PAUL & DORIS	05-14-11 0.34 Acres NE COR FRL NW/4 NW/4	18.99
JARVIS, HARRY DANIEL AND JENNIFER JARVIS, HARRY DANIEL AND JENNIFER	22-12-11 36.18 Acres W1/2 NW EXC PT SW NW & EXC N786' NW NW 22-12-11 20 Acres MOBILE HOME PT SW NW	345.44 89.87
JASINTO, JOSE HAISON MENDES	MEEK ADDN-WARREN 05-13-09 MOBILE HOME ONLY ON CORNER-	35.56
JENKINS, ANNIE	STONE PROPERTIES LOT # 7 36-14-12 1 Acres PT N1/2 NW SW	35.34
JENKINS, DOLLINE	Lot 5 Block 3 BLANKINSHIP ADDN 01-13-10	56.12
JENKINS, LANELL R. & JENKINS, DOLLINE	Lot 6 & 7 Block 3 BLANKINSHIP ADDN 01-13-10	57.25
JERONIMO, CARLOS	CITY ACREAGE 07-13-09 07-13-09 MOBILE HOME ONLY, BRADCO CT 7 13 9	49.19
JESTER, JEFF	10-13-10 30 Acres PT NW1/4 SE1/4 30AC	430.95
JH BAR W, LLC JH BAR W, LLC	11-16-12 39.87 Acres SE/4 SW/4 14-16-12 79.39 Acres NW/4 NE/4; NE/4 NW/4 - LESS .61AC TO ASHC	251.93 129.82
JOHNSON, CINDY	16-14-09 MH ONLY SITS ON 005-16010-003	42.11
JOHNSON, ELLA MITTIE	Lot 9-12 Block 193 BANKS	24.68
JOHNSON, JEWEL ET UX JOHNSON, JEWEL ET UX	Lot 2 Block 1 J.E. MARTIN 31-12-09 Lot 3 Block 1 J.E. MARTIN 31-12-09	36.81 38.67
JOHNSON, MARGARET	19-13-10 MH ONLY SW COR NW1/4 NW1/4	79.91
JOHNSON, PATTY ELAINE	22-14-11 40 Acres SE/4 SE/4	120.81
JOHNSON, PATTY ELAINE	23-14-11 7 Acres PT E/4 NW/4 SW/4 SW/4-3.87AC; W PT S/2 SW/4 SW/4-3.13AC	9.34
JOHNSON, TYRAH	12-15-12 MOBILE HOME ONLY NW COR NW SW	140.82
JOHNSON, VALERIE	Lot 8 & N1/2 10 Block 2 BLANKINSHIP ADDN 01-13-10	59.22
JONES, BILLY JONES, CALVIN & CANNON, FRANCINE D	10-17-11 BLDG ONLY POTLATCH LEASE (WITS END CAMP) Lot PT 14 BRADLEY SUB 06-13-09 0.91 Acres PT LT 14	153.24 180.54
JONES, CALVIN & EUPHEMIA	Lot PT 14 BRADLEY SUB 06-13-09 0.44 Acres PT LT 14	38.67
JONES, CASEY DALE SR AND JAQUELINE	01-13-10 1.42 Acres SE NW	43.80
JONES, ERIC JONES, JESSICA E	Lot W PT 25 CITY ACREAGE 31-12-09 31-12-09 PT LOT 25 - 10' X 80' Lot PT 15C & 15D Block 26 ORIGINAL TOWN 31-12-09 PT 15-C & PT	4.59 271.69
	15-D LESS 90'	
JONES, JESSICA E JONES. MARSHA	Lot 5 & 6 Block 1 WARREN O.F. BUTLER ESTATE 06-13-09 Lot 2 & 4 Block 5 GANNAWAY ADDN 05-13-09 LOTS 2 & 4 & ALL	318.06 150.18
IONES DICKA & DICKA ID	STREET S LOTS 2 & 4 Lot PT 3 CITY ACREAGE 36-12-10 36-12-10 1 Acres MOBILE HOME	88.23
JONES, RICKY & RICKY JR JONES, RICKY & RICKY JR	Lot PT 5 CITY ACREAGE 36-12-10 36-12-10 1 Acres	57.25
JONES, SHOUNDAR AND BROADWAY,	24-14-12 5 Acres PT SE COR SW NE-5A;	580.24
JONES, THOMAS AND ICEPHINE	Lot PT 1, 3 & 5 PT SE NW 01-13-10 2.83 Acres	121.65
JONES, TRAVIS	Lot N/2 LOTS 11,12 Block 103 CITY OF HERMITAGE 31-14-10	136.65
JONES, WANNETTA BENTON	Lot 7 Block 55 ORIGINAL TOWN LOT 7 BLK 55	455.60
JONES, WANNETTA BENTON JONES, WILLIS	Lot 3 & LOT 2 Block 2 RICHARDSON ADDN-WARREN 01-13-10 22-16-12 MOBILE HOME ONLY	269.84 39.29
JONIO, JUSTUS	02-13-11 2 Acres PT SW COR SW/4 SW/4	90.78
JORDAN, STEVE	26-15-09 5.05 Acres PT SE1/4 NW1/4	675.59
JORDAN, WANDA S. JORGE, ISMAEL GOMEZ & CANSINO,	Lot E PT 3 Block 31 ORIGINAL TOWN 05-13-09 Lot 9 Block 1 CLOVERDALE 04-13-09	658.78 793.84
ASHLEÝ		
KAFFENBERGER, JOHN S. KANE, JAMES P JR.	Lot 54 FELSENTHAL EST PHASE IV 12-17-10 27-15-11 2.24 Acres PT W1/2 NE	259.85 4.25
KELLEY, DANA & GRIFFIN, BRAD	Lot PT 1 CITY ACREAGE 31-12-09 31-12-09 80' X 168' PT LOT 1	254.36
KELLEY, JAMES BRIAN & DANYELLE LYNN	Lot 3 Block 49 ORIGINAL TOWN	364.52
KELLEY, JESSE & SANDY KENDRIX, TYSON	CITY ACREAGE 04-13-09 04-13-09 0.53 Acres PT NW/4 SW/4 Lot 9-10 Block 67 CITY OF HERMITAGE 31-14-10	81.70 26.28
KING, WILLIE M.	Lot 5 & S1/2 3 Block 2 BLANKINSHIP ADDN 01-13-10	60.45
KINNIARD, PAULA & HOWARD, PENNY AND MCMILLAN, PAIG	03-12-10 15.96 Acres N OF RD NE/4 SE/4	153.32
KNIGHT, TAMMY DIANN JOHNSON	04-16-10 11.93 Acres FRL NE/4 NW/4	64.72
KNIGHTEN, SAMUEL JOESPH III & KRISTY	15-13-09 2 Acres MOBILE HOME PT LOT 1, SW/4 NW/4 - W/MH	113.19
KOLEN, ALVIN	Lot 5 NEWMAN ADDN-WARREN 06-13-09	127.26
KUOH, WILLIAM J	Lot W/2 15 CITY ACREAGE 01-13-10 01-13-10 0.5 Acres LOT; W/2 15, SUB'D SE SE, 01-13-10	44.86
LAMB, TYLER	30-13-09 IMP ONLY-CARMAL DEER CLUB LAND	44.37
LAMBERT, WINFRED LAND, JAMES DERRELL	Lot NW/4 E/2 LOT 1 CITY ACREAGE 36-12-10 36-12-10 0.25 Acres 13-14-10 3 Acres MOBILE HOME S PT SW1/4 SW1/4 WITH MOBILE	101.24 105.32
LAND, JAMES DERRELL	HOME 24-14-10 5.41 Acres N PT NW1/4 NW1/4	11.71
LAND, JAMES DERRELL AND SARAH ELLEN	Lot S/2 8 & ALL 9 PRIMMS ADDN 07-13-09	606.74
AND JAMES HENR LAND, JAMES DERRELL AND SARAH ELLEN	PRIMMS ADDN 07-13-09 BUILDING ONLY \$1/2 LOT 8 PRIMMS ADDN	48.58
AND JAMES HENR	PRIMING ADDIN 07-13-09 BUILDING ONLT 31/2 LOT 6 PRIMING ADDIN	40.00
LAND4LESS, LLC LANDMARK HIGHWAY 189 LLC	Lot 6 Block 3 J.E. MARTIN 31-12-09 CITY ACREAGE 32-12-09 32-12-09 1.41 Acres PT NW/4 NW/4 EXC.36A	38.67 4,011.57
	HWY RW	,
LARA, PEDRO BEDOLLA & JUAREZ, ANA LAURA	Lot 14-16 & W 30'17 FIKE & HOLLINGSWORTH 06-13-09	730.64
LARA, PEDRO BEDOLLA & JUAREZ, ANA LAURA	Lot PT 17 FIKE & HOLLINGSWORTH 06-13-09	29.39
LARRY, BEATRICE	Lot 29 CITY ACREAGE 32-12-09 32-12-09	155.13
LARRY, WILL	32-14-09 2 Acres PT SW1/4 SW1/4	57.91
LAWSON, CONSTANCE AND BULLARD, DERRICK	Lot NE COR 27 CITY ACREAGE 32-12-09 32-12-09	97.51
LAWSON, GENNICE (ESTATE)	Lot W/2 LOTS 4 & 5 Block 102 CITY OF HERMITAGE 31-14-10	13.89
LAWSON, OTIS J LAWSON, RODNEY	Lot PT 17 FIKE & HOLLINGSWORTH 06-13-09 PT 17 Lot E/2 LOTS 4 & 5 Block 102 CITY OF HERMITAGE 31-14-10	325.50 13.89
LAZARO, ERICK & CARRILLO, ROSA	Lot PT 5 Block 32 ORIGINAL TOWN 05-13-09 E PT LOT 5 (70'X140'); W	163.91
LEDBETTER, RICHARD	PT LOT 5 (70'X75') NW COR. 32-12-10 15 Acres S/2 S 3/4 NW/4 SW/4	24.55
LEE, KEITH	29-13-11 6 Acres NE 1/4 NW 1/4 NE CORNER	12.62
LEPHIEW, CHARLOTTE	13-14-11 40 Acres NE/4 NE/4	532.01
LESLIE, JAMES D & NYLA DENISE	Lot PT 2 & PT 3 Block 3 W.B. BROOKS ADDN 05-13-09 W35.21' LOT 2 & E35' OF LOT 3	394.36
LEWIS, PAULA	Lot PT 11 CITY ACREAGE 07-13-09 07-13-09 PT LOT 11	136.65

The Eagle Democrat	Wednesda	y, No
Owner LEWIS, PAULA ANN, EDDIE RANDALL &	Legal Description Lot PT 11 CITY ACREAGE 07-13-09 07-13-09	Amoun
HALEY B	Lot PT 10 CITY ACREAGE 07-13-09 07-13-09 W 67' OF E 225' LOT 10	38.67
LICCIARDI, LISA A	Lot 42 Block 2 CLOVERDALE 04-13-09	224.9
LIGHT, DENNIS W & PEGGY S (CERTIFIED)	Lot 5-A Block 18 ORIGINAL TOWN 31-12-09	103.8
LIGHT, PEGGY	Lot PT 43 Block 7 GANNAWAY ADDN 05-13-09 LOT 43 LESS 24.5' W1/2	93.80
LINDA STUCKS PROPERTIES, LLC (SELL ON CONTRACT HAR	Lot 5 Block 30 ORIGINAL TOWN 06-13-09	494.09
LIVINGSTON, JESSICA	Lot 5 EARL REYNOLDS LONGVIEW #3 24-15-09 0.5 Acres MOBILE HOME PT SE/4 SE/4	154.36
LOCAL 5-484	Lot PT 28 & 29 CITY ACREAGE 06-13-09 06-13-09	1,031.72
LONG, DAVID B JR TRUST	07-14-10 40 Acres NE1/4 NE1/4	71.22
LONG, DAVID B JR TRUST	08-14-10 60 Acres NW1/4 NW1/4; N1/2 SW1/4 NW1/4	106.6
LOOMIS, KEVIN LOPEZ, GABRIELLA (CONTRACT)	09-13-11 MOBILE HOME ONLY ON HORACE LOOMIS LAND Lot PT 8 Block 55 ORIGINAL TOWN N PT 8(27'X150')&PT 8(18'X46')	138.72 384.35
LOPEZ, RIVELINO CORTEZ	MEEK ADDN-WARREN 05-13-09 MOBILE HOME ONLY SPACE #23 -	22.57
LODEZ DODEDTO CANCLIEZ	MYRTLE TR PARK MEEK ADDN - BLK 3	00.01
LOPEZ, ROBERTO SANCHEZ LOPEZ, ROBERTO SANCHEZ	Lot 8 Block 148 BANKS Lot 10-11 Block 148 BANKS	62.35 71.65
LORRAINE CATHERINE PRITT FAMILY	Lot 32 Block 3 CLOVERDALE 04-13-09	144.70
REVOCABLE TRUST LORRAINE CATHERINE PRITT FAMILY	Lot 33 Block 3 CLOVERDALE 04-13-09	57.25
REVOCABLE TRUST	LOUGS BIOUR'S CLOVERDALE 04-13-09	37.20
LOVE, JIMMY DALE	11-15-12 15.76 Acres SW CORNER N 1/2 OF SW 1/4 NW 1/4	36.83
LOVETT, J. M. LOWRY, CLAY	36-13-12 2 Acres 2A PT SE COR NW1/4 NE1/4 27-15-09 16.71 Acres PT S/2 NE-9.94AC & PT SE NW42AC & PT NW	91.75
LOWICI, OLAI	NE-6.35AC	2,304.40
LOWRY, CLAY (FORESTRY, INC.)	27-15-09 0.75 Acres SW/4 SE/4	404.82
MACDONALD, ADAM MADISON DEVELOPMENT PROPERTIES INC	CITY ACREAGE 31-12-09 31-12-09 0.52 Acres NW1/4 NE1/4 Lot PT 8 Block 19 ORIGINAL TOWN 31-12-09 53 X 98	596.2° 57.2
MADRAY, CHRISTY DOGGETT	Lot 8 1ST ADDN PONDEROSA PINES 10-13-10 PT NE NW	33.24
MALONE, LORRAINE HUDSON	Lot 1 Block 4 BELAIRE SUB 01-13-10	126.1
MANDEZ, ALEXANDER	CITY ACREAGE 07-13-09 07-13-09 MH ONLY LOT #26	156.99
MARKS, MELASSIA MARKS, ROBRIEZINE	19-13-11 3 Acres PT S/2 NW/4 SE/4	75.83
MARKS, ROBBIEZINE MARTIN, ARIEOUS	Lot 2, 3, 10 & 11 Block 1 LINCOLN PARK ADDN-WARREN 08-13-09 Lot 44 CITY ACREAGE 32-12-09 32-12-09	100.62
MARTIN, CALEB	27-15-09 6.18 Acres PT NE NE, JOHNSVILLE ACRES LOTS 2 & 3	18.54
MARTIN, CHARLES JR.	Lot 26 Block 2 BELAIRE SUB 01-13-10	608.60
MARTIN, ETHEL	Lot PT 31 Block 7 GANNAWAY ADDN 05-13-09 N1/2 LOT 31 LESS W 46.1'	26.28
MARTIN, HEATHER FREAD	34-12-10 2 Acres NW COR NE/4 NE/4 (TRACT #3)	1,125.30
MARTIN, HENRY & EMMA MAE	Lot S PT 10 CITY ACREAGE 01-13-10 01-13-10 0.64 Acres	615.4
MARTIN, JOHNNIE JR	Lot 3 Block 2 LINCOLN PARK ADDN-WARREN 08-13-09	26.2
MARTIN, STEPHANIE FARMER	Lot PT 12 CITY ACREAGE 06-13-09 06-13-09 0.2 Acres LOT; PT 12 SUB NW SW	138.4
MASHBURN, JAMES	03-16-09 13.44 Acres NW 1/4 OF THE SE 1/4 13.44 ACRES	27.6
MASHBURN, JAMES E.	Lot 9 EARL REYNOLDS LONGVIEW #4 30-15-08 MOBILE HOME PT N/2 NW	132.9
MASHBURN, JIMMY (CONTRACT TO SELL TO BOOK, CLINT)	Lot 13 EARL REYNOLDS LONGVIEW #2 24-15-09 PT SE SE & .07 AC SW SE	626.5
MASHBURN, JIMMY(CONTRACT TO SELL TO	Lot 73 EARL REYNOLDS LONGVIEW #3 24-15-09 PT SE/4 SE/4 .05 AC	320.7
BOOK, CLINT)	SW/4 SE/4	04.5
MASON, CHESTER MASS, JUAN CARLOS GONZALEZ	Lot 1-6 Block 163 BANKS Lot 7-9 LESS N 4' Block 9 ORIGINAL TOWN 05-13-09	1,208.89
MATAMOROS, CERAFIN	HERMITAGE 32-14-10 32-14-10 1.68 Acres PT S/2 SW/4 NW/4	182.4
MAY, SHAUN & LAKEN	13-14-10 25.4 Acres NE 1/4 SE 1/4	660.99
MCCOLLISTER, ADAM & PA'TERESA	33-13-11 0.5 Acres A PART OF THE NW/4 OF THE SE/4 COMMENCING AT THE SW CORNER OF SAID NW/4 SW/4	29.7
MCCOY, DANNY KENNETH	Lot 20 CITY ACREAGE 01-13-10 01-13-10 LOT 20, SUB'D SW/4	59.7
MCCOY, LAWANA R	NE/4-WARREN, 01-13-10 Lot 4 & 5 Block 3 O.F. BUTLER ESTATE 06-13-09	75.8
MCCRAY, PORTER & ETHERLENE	Lot 2 Block 3 BLANKINSHIP ADDN 01-13-10	477.89
MCDANIEL, BILLY JR.	03-13-11 MOBILE HOME ONLY ON PT SE/4 SE/4	30.84
MCDOUGALD, JOSEPH WILLIAM AND TAMMIE	20-14-09 9 Acres 9A SE COR SE1/4 NE1/4	328.8
MCDOWELL, JENNIFER	Lot 17 MITCHAM LANDING (IMP ONLY) 33-16-12 CAMP BUILDING	140.26
MCELROY, MACY	ONLY MITCHAM LANDING - LOT #17 Lot W94' 1 Block 32 ORIGINAL TOWN 05-13-09	681.70
MCEOWEN, PAMELA AND CARTER, JESSICA	12-14-10 5 Acres PT W/2 NE/4 NW/4-5.0;	7.68
BENITA EULALIA MCEOWEN. PAMELA AND CARTER. JESSICA	12-14-10 6.01 Acres NORTH HALF OF NW1/4	43.2
BENITA EULALIA	12-14-10 0.01 AGES NORTH HALL OF NW 1/4	45.2
MCEWEN, MARCUS D	Lot 3,4,11, 12 Block 88 BANKS	24.6
MCEWEN, MARCUS D MCKINLEY, EMMITT AND FELICIA	Lot 1-B CITY ACREAGE 01-13-10 01-13-10 2 Acres	13.10 38.6
MCKINNEY, BRYCE B & RUBY B	HERMITAGE CITY 06-15-10 06-15-10 1.5 Acres PT NW COR NW/4 SE/4	51.0
MCKINNEY, BRYCE B ETUX	Lot E96' 9 Block 30 ORIGINAL TOWN 06-13-09	231.9
MCKINNEY, BRYCE BAKER SR	Lot PT2,4 ALL6,8,10 Block 4 GANNAWAY ADDN 05-13-09 S144' OF 2, 4 & ALL OF LOT 6, 8 & 10	509.5
MCKINNEY, JIMMIE LAND DUNAWAY, REEC-	17-14-09 5 Acres 5A N1/2 SW1/4 SE1/4 SE1/4	63.2
IA (LIFE ESTAT	16.12.00 0 0 Acros PT NIMI/A SIAI/A	
MCKINNEY, TASHA MCKINNEY, TASHA	16-12-09 0.9 Acres PT NW/4 SW/4 17-12-09 3.1 Acres MOBILE HOME PT NE/4 SE/4	638.3
MCKINNEY, TASHA	17-12-09 0.99 Acres PT NE/4 SE/4-W/MH	54.5
MCKINSTRY, CARLTON	13-13-09 MH ONLY	138.5
MCKINSTRY, JESSICA RENEE	13-13-09 MOBILE HOME ONLY ON CHARLES MCKINSTRY LAND	26.3
MCLEOD, WILLIAM R III MCMILLAN, EDWARD & PAIGE	01-14-12 40 Acres NE1/4 SE1/4 03-12-10 1.5 Acres PT NE/4 SE/4	77.6
MCMILLAN, PAIGE	03-12-10 1.3 ACIES PT NE/4 SE/4 03-12-10 1.25 ACIES PT NE COR NE1/4 SE1/4	510.8
MCMURRY, DAKOTA C.	08-13-11 2 Acres PT SE/4 NE/4	127.2
MCMURRY, SAMUEL L & JOHNNA	08-13-11 3 Acres MOBLE HOME PT SE/4 NE/4 08-13-11	59.7
MCNULTY, JOHN N & PHILIP A MEADOWS APRIL R	02-12-10 80.38 Acres FRL W/2 NW/4 08-13-11 5 Acres 5AC E RD NW/4 SW/4	115.6 159.4
MEADOWS, APRIL R. MEADOWS, VIRGINIA	08-13-11 5 Acres 5AC E RD NW/4 SW/4 Lot PT OF 1 Block 4 MEEK ADDN-WARREN 05-13-09	159.4
MEDINA, LUIS	CITY ACREAGE 36-12-10 36-12-10 2.53 Acres PT N1/4 E1/2 NE SW	135.9
MEEK, S. B. MRS. (ESTATE)	Lot PT 3 CITY ACREAGE 31-12-09 31-12-09	57.2
MEEK, S. B. MRS. (ESTATE)	Lot 4 Block 189 VICK 14-16-10 0.17 Acres	2.09
MEEK C D MDC (CCTATC)	Lot ALL Block 101 \/ICK 12 16 10 2 07 A	5.3
. ,	Lot ALL Block 191 VICK 13-16-10 2.07 Acres Lot 1-7 Block 192 VICK 13-16-10 1.21 Acres	
MEEK, S. B. MRS. (ESTATE)	Lot ALL Block 191 VICK 13-16-10 2.07 Acres Lot 1-7 Block 192 VICK 13-16-10 1.21 Acres 10-16-09 11 Acres S 11A NW1/4 SE1/4	
MEEK, S. B. MRS. (ESTATE) MEEKS, ANGELA	Lot 1-7 Block 192 VICK 13-16-10 1.21 Acres	57.5
MEEK, S. B. MRS. (ESTATE) MEEKS, ANGELA MEEKS, ANGELA J	Lot 1-7 Block 192 VICK 13-16-10 1.21 Acres 10-16-09 11 Acres S 11A NW1/4 SE1/4	57.55 32.1 38.09
MEEK, S. B. MRS. (ESTATE) MEEKS, ANGELA MEEKS, ANGELA J MENDEZ, JOSE	Lot 1-7 Block 192 VICK 13-16-10 1.21 Acres 10-16-09 11 Acres S 11A NW1/4 SE1/4 10-16-09 1 Acres PT S/2 NW/4 SE/4 MEEK ADDN-WARREN 05-13-09 MOBILE HOME ONLY SPACE #3-	57.5 32.1 38.0
MEEK, S. B. MRS. (ESTATE) MEEKS, ANGELA MEEKS, ANGELA J MENDEZ, JOSE MENDEZ, MICHELLE AND VICTOR	Lot 1-7 Block 192 VICK 13-16-10 1.21 Acres 10-16-09 11 Acres S 11A NW1/4 SE1/4 10-16-09 1 Acres PT S/2 NW/4 SE/4 MEEK ADDN-WARREN 05-13-09 MOBILE HOME ONLY SPACE #3-MYRTLE TR PARK MEED ADDN	57.5 32.1 38.0 196.2
MEEK, S. B. MRS. (ESTATE) MEEKS, ANGELA MEEKS, ANGELA J MENDEZ, JOSE MENDEZ, MICHELLE AND VICTOR MERCER, BROOKS & MIRANDA MERRIETT, JOYCE & LEE, DORTHY W &	Lot 1-7 Block 192 VICK 13-16-10 1.21 Acres 10-16-09 11 Acres S 11A NW1/4 SE1/4 10-16-09 1 Acres PT S/2 NW/4 SE/4 MEEK ADDN-WARREN 05-13-09 MOBILE HOME ONLY SPACE #3-MYRTLE TR PARK MEED ADDN 06-12-10 2 Acres PT NE NE	57.5 32.1 38.0 196.2 804.3
MEEK, S. B. MRS. (ESTATE) MEEKS, ANGELA MEEKS, ANGELA J MENDEZ, JOSE MENDEZ, MICHELLE AND VICTOR MERCER, BROOKS & MIRANDA MERRIETT, JOYCE & LEE, DORTHY W & JAMMERSON, PHOND	Lot 1-7 Block 192 VICK 13-16-10 1.21 Acres 10-16-09 11 Acres S 11A NW1/4 SE1/4 10-16-09 1 Acres PT S/2 NW/4 SE/4 MEEK ADDN-WARREN 05-13-09 MOBILE HOME ONLY SPACE #3-MYRTLE TR PARK MEED ADDN 06-12-10 2 Acres PT NE NE 10-13-09 6.59 Acres PT NW/4 SW/4	57.5 32.1 38.0 196.2 804.3 105.1
MEEK, S. B. MRS. (ESTATE) MEEKS, ANGELA MEEKS, ANGELA J MENDEZ, JOSE MENDEZ, MICHELLE AND VICTOR MERCER, BROOKS & MIRANDA MERRIETT, JOYCE & LEE, DORTHY W & JAMMERSON, PHOND MEYERS, STACY & HERRON, DENNIS	Lot 1-7 Block 192 VICK 13-16-10 1.21 Acres 10-16-09 11 Acres S 11A NW1/4 SE1/4 10-16-09 1 Acres PT S/2 NW/4 SE/4 MEEK ADDN-WARREN 05-13-09 MOBILE HOME ONLY SPACE #3-MYRTLE TR PARK MEED ADDN 06-12-10 2 Acres PT NE NE 10-13-09 6.59 Acres PT NW/4 SW/4 21-15-09 10 Acres E 10A NW1/4 NE1/4	57.5 32.1 38.0 196.2 804.3 105.1
MEEK, S. B. MRS. (ESTATE) MEEKS, ANGELA MEEKS, ANGELA J MENDEZ, JOSE MENDEZ, MICHELLE AND VICTOR MERCER, BROOKS & MIRANDA MERRIETT, JOYCE & LEE, DORTHY W & JAMMERSON, PHOND MEYERS, STACY & HERRON, DENNIS MF, MUMTAZ	Lot 1-7 Block 192 VICK 13-16-10 1.21 Acres 10-16-09 11 Acres S 11A NW1/4 SE1/4 10-16-09 1 Acres PT S/2 NW/4 SE/4 MEEK ADDN-WARREN 05-13-09 MOBILE HOME ONLY SPACE #3-MYRTLE TR PARK MEED ADDN 06-12-10 2 Acres PT NE NE 10-13-09 6.59 Acres PT NW/4 SW/4 21-15-09 10 Acres E 10A NW1/4 NE1/4 01-12-10 1 Acres SE COR NE1/4 SW1/4	57.5 32.1 38.0 196.2 804.3 105.1 105.1 310.0 2,016.7
MEEK, S. B. MRS. (ESTATE) MEEKS, ANGELA MEEKS, ANGELA J MENDEZ, JOSE MENDEZ, MICHELLE AND VICTOR MERCER, BROOKS & MIRANDA MERRIETT, JOYCE & LEE, DORTHY W & JAMMERSON, PHOND MEYERS, STACY & HERRON, DENNIS MF, MUMTAZ MILBURN, TONI MILLER, DESMOND AND RELINKA	Lot 1-7 Block 192 VICK 13-16-10 1.21 Acres 10-16-09 11 Acres S 11A NW1/4 SE1/4 10-16-09 1 Acres PT S/2 NW/4 SE/4 MEEK ADDN-WARREN 05-13-09 MOBILE HOME ONLY SPACE #3-MYRTLE TR PARK MEED ADDN 06-12-10 2 Acres PT NE NE 10-13-09 6.59 Acres PT NW/4 SW/4 21-15-09 10 Acres E 10A NW1/4 NE1/4 01-12-10 1 Acres SE COR NE1/4 SW1/4 Lot 4-12 Block 122 CITY OF HERMITAGE 31-14-10 Lot 4-6 & W/2 3 Block 109 BANKS Lot PT 7 AKENS ADDN 01-13-10 PT NE SE	57.5 32.1 38.0 196.2 804.3 105.1 310.0 2,016.7 137.7 29.3
MEEK, S. B. MRS. (ESTATE) MEEKS, ANGELA MEEKS, ANGELA J MENDEZ, JOSE MENDEZ, MICHELLE AND VICTOR MERCER, BROOKS & MIRANDA MERRIETT, JOYCE & LEE, DORTHY W & JAMMERSON, PHOND MEYERS, STACY & HERRON, DENNIS MF, MUMTAZ MILBURN, TONI MILLER, DESMOND AND RELINKA MILLER, DESMOND AND RELINKA	Lot 1-7 Block 192 VICK 13-16-10 1.21 Acres 10-16-09 11 Acres S 11A NW1/4 SE1/4 10-16-09 1 Acres PT S/2 NW/4 SE/4 MEEK ADDN-WARREN 05-13-09 MOBILE HOME ONLY SPACE #3-MYRTLE TR PARK MEED ADDN 06-12-10 2 Acres PT NE NE 10-13-09 6.59 Acres PT NW/4 SW/4 21-15-09 10 Acres E 10A NW1/4 NE1/4 01-12-10 1 Acres SE COR NE1/4 SW1/4 Lot 4-12 Block 122 CITY OF HERMITAGE 31-14-10 Lot 4-6 & W/2 3 Block 109 BANKS Lot PT 7 AKENS ADDN 01-13-10 PT NE SE Lot 8 & 9 AKENS ADDN 01-13-10 PT NE/4 SE/4	57.5 32.1 38.0 196.2 804.3 105.1 310.0 2,016.7 29.3 73.9
MEEK, S. B. MRS. (ESTATE) MEEKS, ANGELA MEEKS, ANGELA J MENDEZ, JOSE MENDEZ, MICHELLE AND VICTOR MERCER, BROOKS & MIRANDA MERRIETT, JOYCE & LEE, DORTHY W & JAMMERSON, PHOND MEYERS, STACY & HERRON, DENNIS MF, MUMTAZ MILBURN, TONI MILLER, DESMOND AND RELINKA MILLER, DESMOND AND RELINKA	Lot 1-7 Block 192 VICK 13-16-10 1.21 Acres 10-16-09 11 Acres S 11A NW1/4 SE1/4 10-16-09 1 Acres PT S/2 NW/4 SE/4 MEEK ADDN-WARREN 05-13-09 MOBILE HOME ONLY SPACE #3-MYRTLE TR PARK MEED ADDN 06-12-10 2 Acres PT NE NE 10-13-09 6.59 Acres PT NW/4 SW/4 21-15-09 10 Acres E 10A NW1/4 NE1/4 01-12-10 1 Acres SE COR NE1/4 SW1/4 Lot 4-12 Block 122 CITY OF HERMITAGE 31-14-10 Lot 4-6 & W/2 3 Block 109 BANKS Lot PT 7 AKENS ADDN 01-13-10 PT NE SE	57.5 32.1
MEEK, S. B. MRS. (ESTATE) MEEKS, ANGELA MEEKS, ANGELA J MENDEZ, JOSE MENDEZ, MICHELLE AND VICTOR MERCER, BROOKS & MIRANDA MERRIETT, JOYCE & LEE, DORTHY W & JAMMERSON, PHOND MEYERS, STACY & HERRON, DENNIS MF, MUMTAZ MILBURN, TONI MILLER, DESMOND AND RELINKA MILLER, DESMOND AND RELINKA MILLER, DONALD RICHARD & DIANA E. MILLER, KEENAN AND RACHEL ANDREWS	Lot 1-7 Block 192 VICK 13-16-10 1.21 Acres 10-16-09 11 Acres S 11A NW1/4 SE1/4 10-16-09 1 Acres PT S/2 NW/4 SE/4 MEEK ADDN-WARREN 05-13-09 MOBILE HOME ONLY SPACE #3-MYRTLE TR PARK MEED ADDN 06-12-10 2 Acres PT NE NE 10-13-09 6.59 Acres PT NW/4 SW/4 21-15-09 10 Acres E 10A NW1/4 NE1/4 01-12-10 1 Acres SE COR NE1/4 SW1/4 Lot 4-12 Block 122 CITY OF HERMITAGE 31-14-10 Lot 4-6 & W/2 3 Block 109 BANKS Lot PT 7 AKENS ADDN 01-13-10 PT NE SE Lot 8 & 9 AKENS ADDN 01-13-10 PT NE/4 SE/4 33-13-10 0.63 Acres MOBILE HOME PT NE/4 NE/4; PT SE/4 NE/4	57.5 32.1 38.0 196.2 804.3 105.1 310.0 2,016.7 2,016.7 29.3 73.9 210.7
MEEK, S. B. MRS. (ESTATE) MEEKS, ANGELA MEEKS, ANGELA J MENDEZ, JOSE MENDEZ, MICHELLE AND VICTOR MERCER, BROOKS & MIRANDA MERRIETT, JOYCE & LEE, DORTHY W & JAMMERSON, PHOND MEYERS, STACY & HERRON, DENNIS MF, MUMTAZ MILBURN, TONI MILLER, DESMOND AND RELINKA MILLER, DESMOND AND RELINKA MILLER, DESMOND AND RELINKA MILLER, KEENAN AND RACHEL ANDREWS MOMON, MOROLINE MOMON, MOROLINE MOMON, MOROLINE	Lot 1-7 Block 192 VICK 13-16-10 1.21 Acres 10-16-09 11 Acres S 11A NW1/4 SE1/4 10-16-09 1 Acres PT S/2 NW/4 SE/4 MEEK ADDN-WARREN 05-13-09 MOBILE HOME ONLY SPACE #3-MYRTLE TR PARK MEED ADDN 06-12-10 2 Acres PT NE NE 10-13-09 6.59 Acres PT NW/4 SW/4 21-15-09 10 Acres E 10A NW1/4 NE1/4 01-12-10 1 Acres SE COR NE1/4 SW1/4 Lot 4-12 Block 122 CITY OF HERMITAGE 31-14-10 Lot 4-6 & W/2 3 Block 109 BANKS Lot PT 7 AKENS ADDN 01-13-10 PT NE SE Lot 8 & 9 AKENS ADDN 01-13-10 PT NE/4 SE/4 33-13-10 0.63 Acres MOBILE HOME PT NE/4 NE/4; PT SE/4 NE/4 Lot 5 & 6 Block 111 CITY OF HERMITAGE 31-14-10	57.5 32.1 38.0 196.2 804.3 105.1 310.0 2,016.7 137.7 29.3 73.9 210.7

ember 22, 2023	Pa	ige 5B
Owner	Legal Description	Amount
MONCEAUX, MELTON MONCEAUX, MELTON	21-16-09 1 Acres PT SE1/4 SW1/4 Lot 7-9 Block 142 VICK 11-16-10 0.52 Acres	35.34 2.10
MONCEAUX, MELTON	Lot 10 Block 142 VICK 11-16-10 0.17 Acres	2.09
MONCEAUX, MELTON	Lot 19 Block 145 VICK 14-16-10 0.17 Acres	2.09
MONCEAUX, MELTON MONCEAUX, MELTON AND LEGER, HOMER	Lot 1 Block 241 VICK 13-16-10 0.17 Acres Lot 4 & 5 Block 145 VICK 14-16-10 0.34 Acres	2.09
MONCEAUX, MELTON AND LEGER, HOMER	Lot 13-17 Block 145 VICK 14-16-10 0.4 Acres .40 AC	512.56
MONCEAUX, MELTON AND LEGER, HOMER	Lot 18 Block 145 VICK 14-16-10 0.17 Acres	2.09
MONCEAUX, MELTON AND LEGER, HOMER MONDRAGON, LEANDRA	Lot 23,24 Block 145 VICK 14-16-10 0.34 Acres Lot MH ONLY CITY ACREAGE 07-13-09 07-13-09 MOBILE HOME	2.14 39.91
	BRADCO TRAILER PK - #2	F7.0F
MONDRAGON, MARICELA MONTOYA, PABLO	Lot 6 Block 2 VAN VALKENBURG ADDN-WARREN 05-13-09 0.34 Acres Lot 12 Block 55 ORIGINAL TOWN 06-13-09 LOT 12 BLK 55	57.25 75.22
MONTOYA, PABLO & COCHRAN, JOHN	Lot 24 CITY ACREAGE 32-12-09 32-12-09 0.18 Acres	197.25
MOORE, BIANCA & MCKINLEY, EMMITT	Lot PT 13 CITY ACREAGE 01-13-10 01-13-10 1.25 Acres LOT; PT 13, SUB'D SE SE, 01-13-10	38.67
MOORE, CLIFF & LAVERNE	04-12-10 0.96 Acres PT NW/4 NE/4	15.59
MOORE, CLIFF AND LAVERNE (CONTRACT TO ROSEANNA MEE	04-12-10 1 Acres PT NE COR S OF RD NW1/4 NE1/4	100.93
MOORE, LISA	Lot 31 Block 2 CLOVERDALE 04-13-09	642.16
MOORE, LISA MORALES, EBERTO	Lot 31 Block 3 CLOVERDALE 04-13-09 Lot 5-8 Block 150 BANKS	57.25 259.99
MORALES, RENE MONTEALVO & MONTEAL-	Lot 11 A CITY ACREAGE 07-13-09 07-13-09	366.38
VO, ALICIA PACHEC MORGAN, COLORADO	Lot PT 18 CITY ACREAGE 06-13-09 06-13-09 0.25 Acres	38.67
MORGAN, EARL & MONIQUE	Lot 1 Block 6 CULBREATH & PIERCE 01-13-10	342.22
MORGAN, HITASHA	Lot 37 CITY ACREAGE 32-12-09 32-12-09	60.35
MORRIS, KATHRYN ANN MORRIS, KATHRYN ANN CHEATHON	Lot 2 Block 3 BUTLERS ADDN 06-13-09 Lot 4 Block 2 BUTLERS ADDN 06-13-09	38.67
MORRIS, KENT ALAN	22-15-09 20 Acres S1/2 NE1/4 SE1/4	29.03
MORRIS, KENT ALAN	23-15-09 30 Acres W 3/4 NW1/4 SW1/4	46.45
MORRIS, THOMAS W SR	17-12-09 10 Acres SW 1/4 NW 1/4	12.72
MOSELEY, GARY MOSELEY, JOE HURLEY	Lot 10 Block 26 BALDWINS SUB 31-12-09 Lot 8 Block 224 VICK 14-16-10 0.17 Acres	417.28 2.09
MOSELEY, JOHN ET UX	Lot W/2 OF 4 Block 1 J.E. MARTIN 31-12-09 MOBILE HOME	551.61
MOSELEY, R. B.	Lot 7 Block 224 VICK 14-16-10 0.17 Acres	2.05
MOSS, JEFF	30-13-09 #1 - IMP ONLY- SITS ON PARCEL 004-30002-001 PT SW NE MPDA BEG NE COR SW NE	233.34
MYERS, DANNY (CONTRACT TO SELL)	Lot PT 16 CITY ACREAGE 36-12-10 36-12-10 0.62 Acres MOBILE HOME	373.30
MYERS, DOYLE & STACY D MYERS, STACY	07-12-09 2.22 Acres PT FRL. W/2 NW/4 Lot 15 Block 3 SOUTHERN ADDN-WARREN 01-13-10	114.88 200.98
MYERS, TOMMY D	04-12-10 6 Acres PT NW/4 NE/4	1,783.05
MYERS, TOMMY D	04-12-10 5.89 Acres PT NW/4 NE/4	11.25
NEAL, RICKY AND TAMI	35-14-10 2.5 Acres PT N1/2 NW MPDA COM NW COR N1/2 NW GO S0*W813.84 E856.03 TO POB TH AL CTR BR 31 N46*E 165.78'	1,701.80
NEALON, STEPHEN	N30*E81.58' N13*E58.43 Lot 14 Block 30 ORIGINAL TOWN 06-13-09	122.40
NEELEY, SHIRLEY ANN	Lot S/2 LOT 1-A CITY ACREAGE 07-13-09 07-13-09 0.5 Acres	267.36
NEELY, ANGELA	Lot PT 3 CITY ACREAGE 36-12-10 36-12-10	289.57
NEELY, HENRY L	Lot PT 2 Block 22 ORIGINAL TOWN 31-12-09 MOBILE HOME IMPS ONLY	160.19
NEW CINGULAR WIRELESS PCS, LLC	17-12-09 IMP ONLY - SITS ON 003-17021-000 PT N/2 SW/4-12.04AC; E PT N/2 NE/4 SW/4-22.44AC	75.40
NEWMAN, CHASE	06-12-09 7.63 Acres FRL PT. S/2 SW/4 NW/4	415.46
NEWMAN, JAMES E	06-12-09 7.63 Acres FRACTIONAL WEST HALF NW/4	11.55
NEWMAN, KENNETH R NEWTON, KENDRICK	06-12-09 7.63 Acres FRACTIONAL WEST HALF NW/4 Lot 7 CITY ACREAGE 01-13-10 01-13-10	13.34 38.67
NEWTON, LEATRICE & IONA WHITE	22-16-09 1 Acres PT N1/2 NW1/4 SE1/4	368.72
NEWTON, LOUIS (JR.)	31-14-09 3 Acres NW COR SE/4 NE/4	15.76
NEWTON, PAT NEWTON, PATRICIA	Lot 10 Block 7 LINCOLN PARK ADDN-WARREN 08-13-09 Lot 11 & 12 Block 7 LINCOLN PARK ADDN-WARREN 08-13-09	26.28 51.06
NICHOLS, MICHAEL & DIANA (CONTRACT	Lot PT 3 Block 3 RICHARDSON ADDN-WARREN 01-13-10 LOT 3 LESS	369.57
TO FLEETWOOD) NICHOLS, MICHAEL S & DIANA R CON-	E 70.56' Lot E/2 OF 24 CITY ACREAGE 31-12-09 31-12-09	187.97
TRACT TÓ BRIAN F		
NIPPER, ALISHA	Lot 20 MITCHAM LANDING (IMP ONLY) 33-16-12 20 MITCHAM LAND- ING	267.74
NOBERTO, GAVERIEL	CITY ACREAGE 07-13-09 07-13-09 M.H. ONLY,#4 BRADCO TRAILER PK #3	41.15
O'CONNOR, MARK H. ET AL	08-13-10 20 Acres W/2 SE/4 SW/4	35.80
OFP WARREN AR, LLC	Lot PT 13 CITY ACREAGE 06-13-09 06-13-09 1.16 Acres	57.25 49.82
OGBURN, CASSANDRA	Lot PT 15 Block L CULBREATH & PIERCE 01-13-10 N64' LOT 15 BLOCK 1 CULBREATH & PIERCE	49.02
OGBURN, CASSANDRA	Lot PT 2, 3 & 4 Block 2 JOHN SHARP HAMILTON ADDN 07-13-09 LESS W15' LOT 2, LOTS 3 & 4 LESS N70',BLK 2	75.84
OGBURN, CASSANDRA	Lot 3 CITY ACREAGE 31-12-09 31-12-09 0.5 Acres	36.19
OLDHAM, JACKSON H OLDHAM, JACKSON H	19-14-10 10 Acres E/2 S/2 SE/4 SE/4 30-14-10 20 Acres W/2 NE/4 NE/4	20.01 32.43
ORTIZ, ERIK & GHIANNA	Lot 1 B PT SE NE 07-13-09 8.3 Acres CNETER 440 FEET LYING N & S	16.13
ORTIZ, JOSE LUIS AMBROCIA & SIXTOS,	OF THE SE 1/4 NE 1/4 Lot 26 & E10' 32 BRADLEY SUB 06-13-09 0.3 Acres	38.67
SENAIDA JUAREZ		
OSBORNE, GEORGIA & LARRY OSTARLY, WARREN JR	Lot PT 1 G CITY ACREAGE 01-13-10 01-13-10 04-16-11 IMP ONLY ON 2 AC IN SE/4 NE/4	191.06 218.12
OUTLAW, BARBARA	24-14-10 80 Acres S/2 NE/4	954.24
OUTLAW, BART & ROBIN	13-13-09 MOBILE HOME ONLY ON JACKIE WILLIAMS LAND	32.53
OUTLAW, PATRICIA K. OUTLAW, RANDALL & HOOTS, KIMBERLY	19-14-09 1.5 Acres NW SE 09-14-09 40 Acres SE1/4 NE1/4	46.62 56.55
OUTLAW, RANDALL & HOOTS, KIMBERLY	10-14-09 77 Acres NW SW-40A; PT SW SW-37A	210.12
OUTLAW, RANDALL & HOOTS, KIMBERLY	15-14-09 16 Acres N 16A OF NE1/4 NW1/4	25.88
OUTLAW, RANDALL & HOOTS, KIMBERLY OUTLAW, RANDALL & HOOTS, KIMBERLY	31-13-10 25 Acres PT SE/4 NE/4 31-13-10 5 Acres E/8 NE/4 SW/4	43.98
OUTLAW, RANDALL & HOOTS, KIMBERLY D	31-13-10 3 Acres E/3 NE/4 SW/4 31-13-10 80 Acres N/2 SE/4	663.61
OUTLAW, SIDNEY KEITH	20-14-09 0.8 Acres NE 1/4 OF THE NE 1/4 0.80 ACRES	35.34
OUTLAW, SIDNEY KEITH	21-14-09 2.37 Acres PT NW/4 NW/4	72.57
OUTLAW, STEVEN OUTLAW, STEVEN	19-14-09 84 Acres PT S/2 NE, PT N/2 NW SE 19-14-09 1 Acres MOBILE HOME PT SW NE MPDA COM NW COR SW	631.70 82.87
	NE S AL W LN 847' TO POB, CONT S 210' TO GRAVEL RD TH S72*E AL RD 210',N210,N72*W210' TO POB WITH MOBILE HOME	-2.01
OUTLAW, STEVEN DANIEL	19-14-09 56.25 Acres MOBILE HOME PT N/2 SE/4 (LIFE ESTATE DAVID MERL OUTLAW & PATRICIA K. OUTLAW)	191.85
OUTLAW, STEVEN DANIEL	19-14-09 1.5 Acres NE SE	6.01
OUTLAW,STEVEN DANIEL	19-14-09 15.75 Acres PT S/2 NW/4 SE/4	47.75
OWENS, ARIELLA ANNESE OWENS, ARIELLE A	19-13-11 1.26 Acres PT NW/4 SE/4 18-14-11 2 Acres NE COR FRL NW/4 SW/4	58.47 57.91
OWENS, FAYE	18-14-11 2 Acres NE COR FRL NW/4 SW/4 Lot 10 Block 3 BELAIRE SUB 01-13-10	92.67
OWENS, KENEETRA	Lot 8 Block 3 BUTLERS ADDN 06-13-09	148.93
OZMENT, LAVELLE & SARAH W.	Lot 3-9 Block 147 BANKS	42.07
OZMENT, LAVELLE ET UX PACHECO, NORA	Lot 2, 3 Block 126 BANKS Lot E/2 OF 5 SYLVAN SUBD-WARREN 36-12-10	30.48 406.13
PAHNO, MICHAEL PETE ADN JESSICA	Lot 21 BELLS SUB OF WILSON ADDN 06-13-09	38.67
PALMER, JOHNNY L.	Lot 6 Block 3 LINCOLN PARK ADDN-WARREN 08-13-09	306.92
PARKS, DALE & CRYSTAL	23-14-11 20 Acres PT S/2 SE/4 SW/4 9AC; SW COR SE/4 SW/4 2AC; PT S/2 SE/4 SW/4 9AC	249.85
PARKS, DALE & CYRSTAL	23-14-11 19.43 Acres N/2 SE/4 SW/4	35.00
PARKS, ROBIN PARNELL, RODNEY AND PHYLLIS (CON-	04-16-11 CAMP BLDG SITS ON 020-04002-000 15-13-10 40 Acres THE SW1/1 OF THE NW1/4	198.09 73.82

PARNELL, RODNEY AND PHYLLIS (CONTRACT TO JONIO, TO

Page 6B Owner	Legal Description	Amoun
PATTON, LEO JR	13-14-12 MH ONLY ON MURRY MOMON ESTATE LAND	24.0
PATTON, MINNA LEE	Lot PT 25 & 27 Block 2 BLANKINSHIP ADDN 01-13-10 (45' X 135')	178.0
PATTON, SHANITA PATTON, SHANITA & SHIRLEY	Lot 9, 10 & 11 Block 2 LINCOLN PARK ADDN-WARREN 08-13-09 Lot 12 Block 1 BELAIRE SUB 01-13-10	75.8 642.7
PAYNE, WILLIA ET AL	35-15-11 0.61 Acres PT NE/4 NE/4	27.4
PAYNE, WILLIA ET AL	36-15-11 1.46 Acres PT NW/4 NW/4	226.5
PEACOCK, SETH	04-16-11 IMP ONLY ON 2 AC SE NE	54.5
PENNINGTON, JASON & JENNIFER PENNINGTON, JASON & JENNIFER	02-15-11 5 Acres PT FRL NE/4 02-15-11 5 Acres PT FRL S/2 NE/4	15.5 914.4
PENNINGTON, ROBERT LEE & GORMAN,	02-13-12 5 Acres SE COR SW1/4 NE1/4	456.1
CARRIE RENEE PENNISTER, EARNEST	Lot 6 CITY ACREAGE 36-12-10 36-12-10	38.6
PENNISTER, EARNEST	Lot 7 & 10 CITY ACREAGE 36-12-10 36-12-10	38.6
PENNISTER, EARNEST	Lot 9 CITY ACREAGE 36-12-10 36-12-10	38.6
PENNISTER, EARNEST	Lot 11 & 12 CITY ACREAGE 36-12-10 36-12-10 1.25 Acres	70.8
PENNYMAC LOAN SERVICES LLC	HERMITAGE CITY 06-15-10 06-15-10 1.68 Acres PT SW NE (.32 ACRES) & PT NW SE(1.36 ACRES)	459.4
PENTON, GREG	04-16-11 CAMP BLDGS SITS ON PARCEL 020-04002-012	80.4
PEPPER, CHELSEA	Lot 27, 28 MITCHAM LANDING (IMP ONLY) 33-16-12 MOBILE HOME ONLY, LOT #27 & #28 MITCHAM LANDING	61.4
PERALTA, ELIZABETH AND JAIMES, BENITO	Lot 6-C CITY ACREAGE 07-13-09 07-13-09	295.7
PERALTA, ELIZABETH AND JAIMES, BENITO	CITY ACREAGE 07-13-09 07-13-09 M.H. ONLY S/D NW/4 NE/4 7-13-9 737-00049-000	64.0
PEREZ, HUGO ANTONIO	29-15-10 4.68 Acres NW COR E/2 NW/4 NE/4	225.0
PEREZ, HUGO ANTONIO PEREZ, SAUL & GONZALEZ, MARIA MATILD	29-15-10 15.65 Acres EAST HALF NW/4 NE/4 HERMITAGE CITY 06-15-10 06-15-10 5.2 Acres PT NW/4 SE/4	26.3 892.0
HERNANDEZ		
PERKINS, GLEN E JR	29-13-09 60 Acres SE 1/4 OF THE SW 1/4 AND S 1/2 OF THE NE 1/4 OF THE SW 1/4	102.1
PERKINS, GLEN E JR	32-13-09 80 Acres NE 1/4 OF THE NW 1/4 AND THE NW 1/4 OF THE NE 1/4	127.4
PERRY, BILLY & BARBARA COOPER	Lot SEE LEGAL PINE ACRES SUB 01-13-10 PT LOTS 10, 11, 12 & ALL	131.5
*	OF LOTS 13 & 14	
PERRY, CHRIS & JENNIFER PERRY, CHRISTOPHER	06-14-10 1.55 Acres PT FRL NW/4 NW/4 01-14-11 40.33 Acres FRL NE/4 NE/4	3.5 4,152.3
PERRY, CHRISTOPHER & HEATHER	Lot PT23-24,23C 34F SUB OF LOTS 23 & 24 06-13-09 1.08 Acres PT 23	1,392.8
PERRY, CHRISTOPHER & HEATHER	& 24 & 23C & 34F SUB OF LOTS 23 & 24 Lot 35 BRADLEY SUB 06-13-09 0.16 Acres	73.9
PERRY, MICHAEL W	04-16-10 1.86 Acres PT SW SW	698.1
PHILLIPS, ADAIR	14-15-09 8 Acres PT E2/5 N1/2 SW1/4 SW1/4	45.9
PHILLIPS, HARVEY	Lot 3 HERRING ADDN 01-13-10 SE SE	38.6
PHILLIPS, HARVEY PHILLIPS, HARVEY	Lot 6, 7, 8 & 15 HERRING ADDN 01-13-10 SE SE Lot S/2 10 & ALL 11 HERRING ADDN 01-13-10 SE SE	150.1 57.2
PHILLIPS, HARVEY PHILLIPS, HARVEY	Lot 5 & 6 Block WARREN CITY ACREAGE 06-13-09 06-13-09 0.6 Acres	38.6
	LOTS 5 & 6 SUB'D LOT 21 NW/4 SW/4	
PHILLIPS, HARVEY	Lot SE COR OF 4 CITY ACREAGE 01-13-10 01-13-10 SE COR OF 4, SUB'D SW/4 SE/4-WARREN, 01-13-10	38.6
PHILLIPS, HARVEY	Lot N 40' OF 5 Block WARREN CITY ACREAGE 01-13-10 01-13-10	38.6
PHILLIPS, JAMES O.	31-14-10 MOBILE HOME ONLY ON BARNETT, MARY LAND 01-13-09 0.33 Acres SE COR SW/4 SE/4	37.0
PICKETT, BILLY R. & ALICE MARIE PICKETT, BILLY RAY	12-13-09 40 Acres NE/4 SW/4	26.8 55.7
PICKETT, JASMINE	08-12-09 4 Acres NW COR SW/4 NE/4	148.1
PICKETT, JOHN, MASON, LEZONIA, MASON, CHESTER	Lot 6 Block 164 BANKS	7.2
PICKETT, JOHN/MAURICE PICKETT JORDAN	20-13-11 10 Acres SW/4 NW/4 SW/4	80.1
PICKETT, JOHN/MAURICE PICKETT JORDAN	Lot 1-5 Block 164 BANKS	30.4
PICKETT, JOHN/MAURICE PICKETT JORDAN	Lot ALL Block 184 BANKS	71.0
PICKLE, JOHNNY & DARLENE PINSON, MARIE	Lot 1 & E/2 2 Block 125 BANKS Lot 9 & 10 Block 129 VICK 11-16-10 0.34 Acres	248.9
PIPPEN, CHRISTY	Lot 38 GODFREY LANDING 12-17-10 PT SW SE	162.8
PIPPEN, CHRISTY	Lot 39 GODFREY LANDING 12-17-10 PT SW SE	518.1
PITTMAN, SAM	Lot ALL Block 133 VICK 11-16-10 2.07 Acres	4.7
PLANET HOME LENDING LLC	Lot 1-B H.L. TURNER ADDN 06-13-09 27-15-09 3.08 Acres LOT ONE JOHNSVILLE ACRES NE1/4 NE1/4	561.5 82.1
PONCE, ADRIAN PONDER, CAROLYN Y	Lot 5 Block 162 BANKS	24.6
PONIEWAZ, JEANNA	36-13-09 47 Acres S PT NW/4 NE/4-7AC; SW/4 NE/4- 40AC	84.4
POOLE, DOROTHY & LEODIS	Lot S PT 3 & 4 Block 81 CITY OF HERMITAGE 31-14-10	13.8
POOLE, LEODIS ET UX	30-14-10 3 Acres PT W1/4 SE1/4 SW1/4	80.4
POOLE, LEODIS ET UX POOLE, LEODIS ET UX	HERMITAGE CITY 31-14-10 31-14-10 0.5 Acres PT NE/4 NW/4 HERMITAGE CITY 31-14-10 31-14-10 0.25 Acres PT NE/4 NW/4	24.7 15.1
POOLE, NICOLAS & TERENCE & BUSH,	Lot S PT 5 CITY ACREAGE 36-12-10 36-12-10 1 Acres	143.9
RUTHIE PORTER, ELMER JESSIE ET AL	Lot PT 8 CITY ACREAGE 01-13-10 01-13-10 LOT; PT 8, SUB'D SE SE,	51.0
	01-13-10	
PORTER, ELMER JESSIE ET AL POWELL, MEGAN L	Lot 8 CITY ACREAGE 01-13-10 01-13-10 2AC LESS 4' (209' X 66') Lot 4 Block 5 SOUTHERN ADDN-WARREN 06-13-09	38.6 285.8
POWELL, MEGAN L POWELL, RICHARD JR.	Lot 4 Block 5 SOU I HERN ADDN-WARREN 06-13-09 Lot 3 Block 102 CITY OF HERMITAGE 31-14-10	285.8
PRESTON, BENNIE C.	31-14-11 4.45 Acres PT FRL N/4 S/2 NW/4	113.1
PRICE, RAYMOND	Lot 23 CITY ACREAGE 32-12-09 32-12-09	57.2
PRUITT, DEVAN R & KENNETH	22-16-12 2 Acres MOBILE HOME PT NE SW	94.7
PURIFOY, IRA ET UX QUESADA, REYNA LOPEZ	31-14-11 4.05 Acres PT FRL N/4 S/2 NW/4 MEEK ADDN-WARREN 05-13-09 MOBILE HOME ONLY SPACE #11 -	237.2
	MYRTLE TR PARK MEEK ADDN	
QUESADA, REYNEL	MEEK ADDN-WARREN 05-13-09 MOBILE HOME ONLY SPACE #18 - MYRTLE TR PARK MEEK ADDN	25.6
QUILLAR, DOROTHY LEE ET AL	Lot ALL Block 225 VICK 14-16-10 2.07 Acres	5.3
QUILLAR, DOROTHY LEE ET AL	Lot ALL Block 226 VICK 14-16-10 2.07 Acres	4.1
QUILLAR, DOROTHY LEE ET AL QUILLAR, DOROTHY LEE ET AL	Lot ALL Block 227 VICK 14-16-10 2.07 Acres Lot 5-9 & 22-24 Block 228 VICK 14-16-10 1.38 Acres	2.8
QUIMBY, JODY (JR)	30-14-10 MOBILE HOME ONLY-WALTER QUIMBY LAND - N PT W RD	46.0
QUIRARTE, SONIA	NW/4 SE/4 Lot 34 CITY ACREAGE 32-12-09 32-12-09	E7 0
QUIRARTE, SONIA RAGAR, WM G & JAMES MICHAEL	Lot 34 CITY ACREAGE 32-12-09 32-12-09 21-13-10 40 Acres SE/4 NE/4	57.2 71.2
RAGAR, WM G & JAMES MICHAEL	21-13-10 70 Acres NE/4 SE/4; N 3/4 SE/4 SE/4	120.7
RAINES, AMY	09-12-10 MOBILE HOME ONLY - CHET BROWN LAND	115.4
RAINEY, EVINES & JANICE	11-12-10 1.52 Acres PT E OF RD NE/4 SW/4	78.7
RAINEY, EVINES & JANICE RAINEY, EVINES & JANICE	11-12-10 0.48 Acres PT E OF RD NE/4 SW/4 11-12-10 2.64 Acres PT NW/4 SE/4	31.9
RAINEY, EVINES & JANICE	11-12-10 0.6 Acres PT NW/4 SE/4	351.3
RAMIREZ, GILBERTO & ESMERALDA	Lot 4-6 Block 112 CITY OF HERMITAGE 31-14-10	235.1
RAMIREZ, JOSE L	Lot PT 2 Block 27 ORIGINAL TOWN 31-12-09	469.2
RAMIREZ, MARIA JANET	Lot PT 3 Block 27 ORIGINAL TOWN 31-12-09 Lot 27 Block 41 ORIGINAL TOWN 06-13-09	360.8 239.3
RAMOS, ADRIAN RAMOS, ADRIAN	Lot 27 Block 41 ORIGINAL TOWN 06-13-09 Lot W/2 OF 7 E.N. WILSON ADDN 06-13-09	239.3
RAMOS, ALFREDO	MEEK ADDN-WARREN 05-13-09 MOBILE HOME ONLY SPACE #1-	33.0
	MYRTLE TR PARK MEED ADDN	
RAMOS, ELOISA	12-13-10 10.5 Acres SE1/4 SE1/4 AND THE SW1/4 SE1/4 COMMENC- ING AT THE NE CORNER OF THE SE1/4 SE1/4 10.50AC	33.0
RAMOS, MARIA C	Lot PT 14 CITY ACREAGE 07-13-09 07-13-09 PT LOT 14 100' X 330'	38.6
RASHAD, KARL RASHAD, KARL	13-14-12 MOBILE HOME ONLY - TRAVIS BOSWELL LAND 13-14-12 10.41 Acres PT S/2 SW/4	94.0
RASHAD, KARL	13-14-12 10.41 Acres PT S/2 SW/4 BEG SW COR SEC 13 S86*E1375.50'	15.0
	TO POB N0*W 661.63' S86*E686.72' S0*E 662.48' N86*W686.80' TO POB	
	40 44 40 4 47 A PT E/O NE/4 OF/4 MPDA COM NE COD OF E4/0	39.2
RASHAD, KARL	13-14-12 1.17 Acres PT E/2 NE/4 SE/4 MPDA COM NE COR OF E1/2 NE SE S315' N86* W333.18' TO POB TH S315' N86*W 166.58' N315'	33.2

ember 22, 2023	The Eagle Dem	ocrat
Owner	Legal Description	Amount
RD WILSON DEVELOPERS LLC	Lot 12-14, 16 & 18 Block 142 CITY OF HERMITAGE 31-14-10 1.6 Acres Ref City of Hermitage Block 142 Part of lots 12-14, 16 & 18	27.52
RD WILSON DEVELOPERS LLC	Lot PT 3-6 Block 143 CITY OF HERMITAGE 31-14-10	27.52
RD WILSON DEVELOPERS LLC	Lot 1 Block 143 WILSON ACRES SUB 31-14-10 Ref City of Hermitage Block 142 Part of Lots 6,7,8,9,10,11 & 12	34.96
RD WILSON DEVELOPERS LLC	Lot 2 Block 143 WILSON ACRES SUB 31-14-10 Ref City of Hermitage Block 143 Part of Lots 6, 7,8,9,10,11	34.96
REAP, MONA	Lot 3 Block 35 ORIGINAL TOWN 05-13-09	198.59
REAVES, B. H. JR.	19-12-10 36.5 Acres PT FRL SE/4 SW/4 LESS 2.61 A SE COR	61.90
REAVES, B. H. JR. REAVES, BENJAMIN H. JR. ET UX	19-12-10 6 Acres PT W1/2 SW1/4 SE1/4 19-12-10 2.11 Acres PT S SE/4 SW/4	11.17 441.48
REAVES, BENJAMIN H. JR. ET UX	30-12-10 6.48 Acres NE COR NE1/4 NW1/4	60.81
REAVES, BENJAMIN H. JR. ET UX	30-12-10 6.5 Acres PT NE1/4 NW1/4	11.95
REED, KATHRYN ADELL & ROBINSON, CARLOS SR	Lot 13 NEWMAN ADDN-WARREN 06-13-09	381.87
REED, KATHRYN ADELL AND ROBINSON, CARLOS SR	Lot 14 NEWMAN ADDN-WARREN 06-13-09	38.67
REESE, LARRY & GINGER	Lot 6 & 7 LESS 5' EARL REYNOLDS LONGVIEW #2 24-15-09 PT SE SE	633.28
REEVES, NICKEY IDELL AND VALLARIE JEAN	32-13-11 1 Acres MOBILE HOME PT NE/4 SE/4 SW/4-W/MH	104.88
REGAR, EVONIA	Lot 15 CITY ACREAGE 31-12-09 31-12-09	57.25
REVOCABLE TRUST OF JAMES N THOMA- SON AND CANDACE K	08-12-09 11.49 Acres PT SE/4 SE/4 & NE/4 SE/4	19.21
REYES, CAROLYN	Lot 22 Block 7 GANNAWAY ADDN 05-13-09	631.52
REYNOLDS, ALISHA	Lot 31 MITCHAM LANDING (IMP ONLY) 33-16-12 CAMP HOUSE ONLY ON LOT # 31 MITCHAM LANDING	50.01
REYNOLDS, RANDY & LYDIA	14-13-10 8.28 Acres SW/4 SE/4 SE/CORNER	17.70
REYNOLDS, RANDY AND LYDIA	14-13-10 1.25 Acres A PART FO THE SW1/4 OF THE SE1/4	2,101.73
REYNOLDS, TERRY L.	27-16-09 6.61 Acres A PART OF THE NW1/4 OF THE NW1/4 AND PART OF THE E1/2 OF THE NE1/4 OF THE NE1/4	9.22
RHODES, DEBRA	Lot 4 Block 3 BELAIRE SUB 01-13-10	176.30
RICHARD, TANYA D ET AL (LIFE ESTATE TO RICHARD, A	15-14-11 4 Acres PT SE/4 SW/4	103.03
RICHARDS, WILSON & LINDA	03-15-10 10 Acres NW COR NE1/4 SW1/4	50.42
RICHARDS, WILSON ET UX	03-15-10 1.3 Acres PT NE/4 SW/4	560.01
RICHARDSON, ADRIENNE	CITY ACREAGE 32-12-09 33-12-09 MOBILE HOME ONLY ON RANDY MCDOUGALD LAND	98.76
RIVERA, FILBERTO & LUISA	Lot N/2 E/2 OF 45 Block 9 GANNAWAY ADDN 05-13-09	20.09
RIVERA, FILBERTO & LUISA RIVERA, FILIBERTO & DORA	Lot S 210' 70 & 71 Block 9 GANNAWAY ADDN 05-13-09 01-13-09 12.63 Acres PT OF 1-13-9 LYING S OF HWY 278	113.01 265.06
RIVERA, FILIBERTO & LUISA	Lot SEE LEGAL Block 9 GANNAWAY ADDN 05-13-09 SE/4 45; E/2 46,69;	162.56
	ALL OF 47, 48, 49, 50 & 65' OF LOT 70 & 71 BLOCK 9 GANNAWAY ADDN	
RIVERSTONE RECAP, LLC	Lot 4 1ST ADDN OAKCREST 12-13-10 1.12 Acres PT SW NE	57.91
RIVERSTONE RECAP, LLC RIVERSTONE RECAP, LLC	Lot 5 1ST ADDN OAKCREST 12-13-10 1.12 Acres PT SW NE Lot 6 1ST ADDN OAKCREST 12-13-10 1.12 Acres PT SW NE	57.91 57.91
RIVERSTONE RECAP, LLC	Lot 11 OAKCREST SUB 12-13-10 0.76 Acres	57.91
ROBERSON, MARQUITA	Lot 3 Block 3 MEEK ADDN-WARREN 05-13-09	16.37
ROBERTS, GERALDINE ET AL	Lot N1/2 25 Block 5 GANNAWAY ADDN 05-13-09	51.06
ROBERTS, LEOLA & LAMBERT, JESSIE & LAMBERT, HAROLD	Lot PT 1 CITY ACREAGE 01-13-10 01-13-10 0.3 Acres SUB'D SE/4 NE/4 1-13-10 PT LOT 1 75' X 175'	253.63
ROBERTSON, BRENDA	10-13-11 4 Acres NE COR NE/4 NE/4	919.26
ROBERTSON, SCOTTY AND ROCHELL, ROSE	Lot 15 CITY ACREAGE 01-13-10 01-13-10	20.09
ROBERTSON, SCOTTY AND ROSE	Lot 16 CITY ACREAGE 01-13-10 01-13-10	457.44
ROBINSON, RODERICK ROBLE, JUANITO PASAY	Lot 10 Block 7 HAMILTON ESTATE 06-13-09 Lot 4 Block 1 HAMILTON ESTATE 06-13-09	346.65 63.45
ROCHELL, CURLEE ET UX	08-13-09 0.25 Acres PT NW COR SE/4 NW/4	20.68
ROCHELL, RONNIE L JR & ERICA	Lot PT 1 Block 43 ORIGINAL TOWN 06-13-09 E 1-F & G PT LOT 1 (25'X108')	591.26
ROCHELL, TINNIE	Lot PT 6 & 7 Block 6 CULBREATH & PIERCE 01-13-10 W25' LOT 6 &	263.55
ROCHELL, TYLISHA	E50' LOT 7 Lot 15 NEWMAN ADDN-WARREN 06-13-09	38.67
RODRIGUEZ, HUGO	01-13-09 IMP ONLY SITS ON 004-01001-001	87.81
RODRIGUEZ, HUGO	01-13-09 2 Acres SE CORNER OF SAID SW 1/4 SE 1/4	182.01
RODRIGUEZ, VALENTIN & CHAVEZ, MARTHA	Lot 12 Block 2 BELAIRE SUB 01-13-10	194.26
RODRIQUEZ, MAYRA ROMERO, ABRAN & ALMA GUADALUPE &	Lot S25'X40' 13 Block 38 ORIGINAL TOWN 06-13-09 Lot 33 BRADLEY SUB 06-13-09 NE CORNER LOT 33	36.19
JESUS & ROSA	L	000.44
ROMERO, ABRAN & ALMA GUADALUPE & JESUS AND ROSA	Lot PT 40 BRADLEY SUB 06-13-09 0.4 Acres	339.11
ROMERO, DANIEL	12-13-10 3.28 Acres S 145 YDS S1/2 SE1/4 L E 3.3A	4.31
ROMERO, FRANCISCO ROMERO, FRANCISCO ET UX	Lot PT S/2 OF 7 AUBERT MOSELEY ADDN 31-12-09 Lot 19 & N/2 OF 18 Block 3 SOUTHERN ADDN-WARREN 01-13-10	267.89 374.54
ROMERO, MARCOS AND NATHALY	Lot PT 5 CITY ACREAGE 06-13-09 06-13-09	17.70
ROMERO, SANDRA	CITY ACREAGE 07-13-09 07-13-09 MH ONLY BRADCO TRAILER PARK #25	47.95
ROQUE, CASEY, ARIEL & ANTONIA	Lot PT 21 Block 38 ORIGINAL TOWN 06-13-09	196.02
ROQUE, CASEY, ARIEL & ANTONIA	Lot 22 Block 38 ORIGINAL TOWN 06-13-09	49.82
ROQUE, CASEY, ARIEL & ANTONIA	Lot PT 3 CITY ACREAGE 01-13-10 01-13-10 0.25 Acres LOT; PT 3, NE SW, 01-13-10	57.25
ROQUE, CASEY, ARIEL AND ANTONIA	Lot 16 Block 38 ORIGINAL TOWN 06-13-09	70.88
ROQUE, CASEY, ARIEL, AND ANTONIA	Lot 15 Block 38 ORIGINAL TOWN 06-13-09	720.73
ROQUE, CRISTOBAL XHARICATA ROQUE, CRISTOBAL XHARICATA	Lot 21 Block 52 ORIGINAL TOWN Lot 22 Block 52 ORIGINAL TOWN	57.25 48.68
ROQUE, FROYLAN & CATHY & RANDY	Lot 1 A Block 44 ORIGINAL TOWN 05-13-09	386.93
ROQUE, FROYLAN & MARY C	11-13-10 0.7 Acres PT NW/4 NW/4	2.78
ROQUE, FROYLAN & MARY C. ROQUE, FROYLAN & MARY C.	02-13-10 5.13 Acres PT SW/4 SW/4 11-13-10 3.16 Acres N OF HWY NW/4 NW/4	132.72
ROQUE, RANDY J	Lot 12C Block 30 ORIGINAL TOWN 06-13-09 12-C (80'X208.08')	239.47
ROQUE, SALVADOR, ET UX	Lot 2 Block 1 WATKINS ADDN - WARREN 06-13-09 MOBILE HOME	700.38
ROSE, JIM D.		25.76
	18-13-10 MOBILE HOME ONLY	
ROSS, BILL & RANDY (MELISSA) ROSS MELISSA	18-13-10 MOBILE HOME ONLY 15-14-11 Storage ON 018-15019-000 LAND	30.84
ROSS, MELISSA ROSS, VERONICA ET AL	18-13-10 MOBILE HOME ONLY	
ROSS, MELISSA	18-13-10 MOBILE HOME ONLY 15-14-11 Storage ON 018-15019-000 LAND 15-14-11 MH ONLY - ANN RICHARD LAND 11-12-10 3.18 Acres NW COR NE1/4 NE1/4 34-13-10 27.83 Acres PT W1/2 NW MPDA BEG NE COR W 1/2 NW TH	30.84 44.93
ROSS, MELISSA ROSS, VERONICA ET AL	18-13-10 MOBILE HOME ONLY 15-14-11 Storage ON 018-15019-000 LAND 15-14-11 MH ONLY - ANN RICHARD LAND 11-12-10 3.18 Acres NW COR NE1/4 NE1/4	30.84 44.93 508.20
ROSS, MELISSA ROSS, VERONICA ET AL ROWELL, STEWART & KELLY	18-13-10 MOBILE HOME ONLY 15-14-11 Storage ON 018-15019-000 LAND 15-14-11 MH ONLY - ANN RICHARD LAND 11-12-10 3.18 Acres NW COR NE1/4 NE1/4 34-13-10 27.83 Acres PT W1/2 NW MPDA BEG NE COR W 1/2 NW TH S01*W1702.79' TH S712.14' TH N01*E702.79' TH E712.14' TO POB	30.84 44.93 508.20 54.27
ROSS, MELISSA ROSS, VERONICA ET AL ROWELL, STEWART & KELLY ROWELL, STEWART ET UX RUSSELL, ANGELA RUSSELL, ANGELA	18-13-10 MOBILE HOME ONLY 15-14-11 Storage ON 018-15019-000 LAND 15-14-11 MH ONLY - ANN RICHARD LAND 11-12-10 3.18 Acres NW COR NE1/4 NE1/4 34-13-10 27.83 Acres PT W1/2 NW MPDA BEG NE COR W 1/2 NW TH S01*W1702.79' TH S712.14' TH N01*E702.79' TH E712.14' TO POB 34-13-10 2 Acres PT W RD NW/4 NE/4 Lot PT 12 CITY ACREAGE 05-13-09 05-13-09 0.75 Acres Lot 15-D CITY ACREAGE 05-13-09 05-13-09	30.84 44.93 508.20 54.27 106.42 688.62 57.25
ROSS, MELISSA ROSS, VERONICA ET AL ROWELL, STEWART & KELLY ROWELL, STEWART ET UX RUSSELL, ANGELA	18-13-10 MOBILE HOME ONLY 15-14-11 Storage ON 018-15019-000 LAND 15-14-11 MH ONLY - ANN RICHARD LAND 11-12-10 3.18 Acres NW COR NE1/4 NE1/4 34-13-10 27.83 Acres PT W1/2 NW MPDA BEG NE COR W 1/2 NW TH S01*W1702.79' TH S712.14' TH N01*E702.79' TH E712.14' TO POB 34-13-10 2 Acres PT W RD NW/4 NE/4 Lot PT 12 CITY ACREAGE 05-13-09 05-13-09 0.75 Acres	30.84 44.93 508.20 54.27 106.42 688.62
ROSS, MELISSA ROSS, VERONICA ET AL ROWELL, STEWART & KELLY ROWELL, STEWART ET UX RUSSELL, ANGELA RUSSELL, ANGELA RUSSELL, ANGELA & STEVE	18-13-10 MOBILE HOME ONLY 15-14-11 Storage ON 018-15019-000 LAND 15-14-11 MH ONLY - ANN RICHARD LAND 11-12-10 3.18 Acres NW COR NE1/4 NE1/4 34-13-10 27.83 Acres PT W1/2 NW MPDA BEG NE COR W 1/2 NW TH S01*W1702.79' TH S712.14' TH N01*E702.79' TH E712.14' TO POB 34-13-10 2 Acres PT W RD NW/4 NE/4 Lot PT 12 CITY ACREAGE 05-13-09 05-13-09 0.75 Acres Lot 15-D CITY ACREAGE 05-13-09 05-13-09 Lot N53.5' OF 10 Block 4 WATKINS ADDN - WARREN 06-13-09	30.84 44.93 508.20 54.27 106.42 688.62 57.25 20.09
ROSS, MELISSA ROSS, VERONICA ET AL ROWELL, STEWART & KELLY ROWELL, STEWART ET UX RUSSELL, ANGELA RUSSELL, ANGELA RUSSELL, ANGELA & STEVE RUSSELL, KIMBERLY AND SHAWN RUSSELL, KIMBERLY D SALINAS, ISMAEL AND VEGA, MARIA	18-13-10 MOBILE HOME ONLY 15-14-11 Storage ON 018-15019-000 LAND 15-14-11 MH ONLY - ANN RICHARD LAND 11-12-10 3.18 Acres NW COR NE1/4 NE1/4 34-13-10 27.83 Acres PT W1/2 NW MPDA BEG NE COR W 1/2 NW TH S01*W1702.79' TH S712.14' TH N01*E702.79' TH E712.14' TO POB 34-13-10 2 Acres PT W RD NW/4 NE/4 Lot PT 12 CITY ACREAGE 05-13-09 05-13-09 0.75 Acres Lot 15-D CITY ACREAGE 05-13-09 05-13-09 Lot N53.5' OF 10 Block 4 WATKINS ADDN - WARREN 06-13-09 HERMITAGE CITY 31-14-10 31-14-10 0.5 Acres PT NE/4 NW/4 03-12-10 mh only sitting on parcel # 009-03011-000 Lot 9 Block 1 BELAIRE SUB 01-13-10	30.84 44.93 508.20 54.27 106.42 688.62 57.25 20.09 25.03 404.59 52.40
ROSS, MELISSA ROSS, VERONICA ET AL ROWELL, STEWART & KELLY ROWELL, STEWART ET UX RUSSELL, ANGELA RUSSELL, ANGELA RUSSELL, ANGELA & STEVE RUSSELL, KIMBERLY AND SHAWN RUSSELL, KIMBERLY D	18-13-10 MOBILE HOME ONLY 15-14-11 Storage ON 018-15019-000 LAND 15-14-11 MH ONLY - ANN RICHARD LAND 11-12-10 3.18 Acres NW COR NE1/4 NE1/4 34-13-10 27.83 Acres PT W1/2 NW MPDA BEG NE COR W 1/2 NW TH S01*W1702.79' TH S712.14' TH N01*E702.79' TH E712.14' TO POB 34-13-10 2 Acres PT W RD NW/4 NE/4 Lot PT 12 CITY ACREAGE 05-13-09 05-13-09 0.75 Acres Lot 15-D CITY ACREAGE 05-13-09 05-13-09 Lot N53.5' OF 10 Block 4 WATKINS ADDN - WARREN 06-13-09 HERMITAGE CITY 31-14-10 31-14-10 0.5 Acres PT NE/4 NW/4 03-12-10 mh only sitting on parcel # 009-03011-000	30.84 44.93 508.20 54.27 106.42 688.62 57.25 20.09 25.03 404.59
ROSS, MELISSA ROSS, VERONICA ET AL ROWELL, STEWART & KELLY ROWELL, STEWART ET UX RUSSELL, ANGELA RUSSELL, ANGELA RUSSELL, ANGELA & STEVE RUSSELL, KIMBERLY AND SHAWN RUSSELL, KIMBERLY D SALINAS, ISMAEL AND VEGA, MARIA	18-13-10 MOBILE HOME ONLY 15-14-11 Storage ON 018-15019-000 LAND 15-14-11 MH ONLY - ANN RICHARD LAND 11-12-10 3.18 Acres NW COR NE1/4 NE1/4 34-13-10 27.83 Acres PT W1/2 NW MPDA BEG NE COR W 1/2 NW TH S01*W1702.79' TH S712.14' TH N01*E702.79' TH E712.14' TO POB 34-13-10 2 Acres PT W RD NW/4 NE/4 Lot PT 12 CITY ACREAGE 05-13-09 05-13-09 0.75 Acres Lot 15-D CITY ACREAGE 05-13-09 05-13-09 Lot N53.5' OF 10 Block 4 WATKINS ADDN - WARREN 06-13-09 HERMITAGE CITY 31-14-10 31-14-10 0.5 Acres PT NE/4 NW/4 03-12-10 mh only sitting on parcel # 009-03011-000 Lot 9 Block 1 BELAIRE SUB 01-13-10 CITY ACREAGE 07-13-09 07-13-09 MOBILE HOME ONLY BRADCO MH	30.84 44.93 508.20 54.27 106.42 688.62 57.25 20.09 25.03 404.59 52.40
ROSS, MELISSA ROSS, VERONICA ET AL ROWELL, STEWART & KELLY ROWELL, STEWART ET UX RUSSELL, ANGELA RUSSELL, ANGELA RUSSELL, ANGELA & STEVE RUSSELL, KIMBERLY AND SHAWN RUSSELL, KIMBERLY D SALINAS, ISMAEL AND VEGA, MARIA SALVADOR, GELACIO SANCHEZ, MARIA SANDERS, BRADLEY JASON & ASHLEY	18-13-10 MOBILE HOME ONLY 15-14-11 Storage ON 018-15019-000 LAND 15-14-11 MH ONLY - ANN RICHARD LAND 11-12-10 3.18 Acres NW COR NE1/4 NE1/4 34-13-10 27.83 Acres PT W1/2 NW MPDA BEG NE COR W 1/2 NW TH S01*W1702.79' TH S712.14' TH N01*E702.79' TH E712.14' TO POB 34-13-10 2 Acres PT W RD NW/4 NE/4 Lot PT 12 CITY ACREAGE 05-13-09 05-13-09 0.75 Acres Lot 15-D CITY ACREAGE 05-13-09 05-13-09 Lot N53.5' OF 10 Block 4 WATKINS ADDN - WARREN 06-13-09 HERMITAGE CITY 31-14-10 31-14-10 0.5 Acres PT NE/4 NW/4 03-12-10 mh only sitting on parcel # 009-03011-000 Lot 9 Block 1 BELAIRE SUB 01-13-10 CITY ACREAGE 07-13-09 07-13-09 MOBILE HOME ONLY BRADCO MH PARK- LOT #16	30.84 44.93 508.20 54.27 106.42 688.62 57.25 20.09 25.03 404.59 52.40
ROSS, MELISSA ROSS, VERONICA ET AL ROWELL, STEWART & KELLY ROWELL, STEWART ET UX RUSSELL, ANGELA RUSSELL, ANGELA RUSSELL, ANGELA & STEVE RUSSELL, KIMBERLY AND SHAWN RUSSELL, KIMBERLY D SALINAS, ISMAEL AND VEGA, MARIA SALVADOR, GELACIO SANCHEZ, MARIA	18-13-10 MOBILE HOME ONLY 15-14-11 Storage ON 018-15019-000 LAND 15-14-11 MH ONLY - ANN RICHARD LAND 11-12-10 3.18 Acres NW COR NE1/4 NE1/4 34-13-10 27.83 Acres PT W1/2 NW MPDA BEG NE COR W 1/2 NW TH S01*W1702.79' TH S712.14' TH N01*E702.79' TH E712.14' TO POB 34-13-10 2 Acres PT W RD NW/4 NE/4 Lot PT 12 CITY ACREAGE 05-13-09 05-13-09 0.75 Acres Lot 15-D CITY ACREAGE 05-13-09 05-13-09 Lot N53.5' OF 10 Block 4 WATKINS ADDN - WARREN 06-13-09 HERMITAGE CITY 31-14-10 31-14-10 0.5 Acres PT NE/4 NW/4 03-12-10 mh only sitting on parcel # 009-03011-000 Lot 9 Block 1 BELAIRE SUB 01-13-10 CITY ACREAGE 07-13-09 07-13-09 MOBILE HOME ONLY BRADCO MH PARK- LOT #16	30.84 44.93 508.20 54.27 106.42 688.62 57.25 20.09 25.03 404.59 52.40 100.00
ROSS, MELISSA ROSS, VERONICA ET AL ROWELL, STEWART & KELLY ROWELL, STEWART ET UX RUSSELL, ANGELA RUSSELL, ANGELA RUSSELL, ANGELA & STEVE RUSSELL, KIMBERLY AND SHAWN RUSSELL, KIMBERLY D SALINAS, ISMAEL AND VEGA, MARIA SALVADOR, GELACIO SANCHEZ, MARIA SANDERS, BRADLEY JASON & ASHLEY MICHELLE SANDERS, BRADLEY JASON AND ASHLEY MICHELLE	18-13-10 MOBILE HOME ONLY 15-14-11 Storage ON 018-15019-000 LAND 15-14-11 MH ONLY - ANN RICHARD LAND 11-12-10 3.18 Acres NW COR NE1/4 NE1/4 34-13-10 27.83 Acres PT W1/2 NW MPDA BEG NE COR W 1/2 NW TH S01*W1702.79' TH S712.14' TH N01*E702.79' TH E712.14' TO POB 34-13-10 2 Acres PT W RD NW/4 NE/4 Lot PT 12 CITY ACREAGE 05-13-09 05-13-09 0.75 Acres Lot 15-D CITY ACREAGE 05-13-09 05-13-09 Lot N53.5' OF 10 Block 4 WATKINS ADDN - WARREN 06-13-09 HERMITAGE CITY 31-14-10 31-14-10 0.5 Acres PT NE/4 NW/4 03-12-10 mh only sitting on parcel # 009-03011-000 Lot 9 Block 1 BELAIRE SUB 01-13-10 CITY ACREAGE 07-13-09 07-13-09 MOBILE HOME ONLY BRADCO MH PARK- LOT #16 15-13-10 MOBILE HOME ONLY ON CONTRACT TO BUY W/ RODNEY & PHYLLIS PARNELL 35-12-10 1.21 Acres S RD SE/4 SE/4	30.84 44.93 508.20 54.27 106.42 688.62 57.25 20.09 25.03 404.59 52.40 100.00 36.48 58.47
ROSS, MELISSA ROSS, VERONICA ET AL ROWELL, STEWART & KELLY ROWELL, STEWART ET UX RUSSELL, ANGELA RUSSELL, ANGELA RUSSELL, ANGELA & STEVE RUSSELL, KIMBERLY AND SHAWN RUSSELL, KIMBERLY D SALINAS, ISMAEL AND VEGA, MARIA SALVADOR, GELACIO SANCHEZ, MARIA SANDERS, BRADLEY JASON & ASHLEY MICHELLE SANDERS, BRADLEY JASON AND ASHLEY	18-13-10 MOBILE HOME ONLY 15-14-11 Storage ON 018-15019-000 LAND 15-14-11 MH ONLY - ANN RICHARD LAND 11-12-10 3.18 Acres NW COR NE1/4 NE1/4 34-13-10 27.83 Acres PT W1/2 NW MPDA BEG NE COR W 1/2 NW TH S01*W1702.79' TH S712.14' TH N01*E702.79' TH E712.14' TO POB 34-13-10 2 Acres PT W RD NW/4 NE/4 Lot PT 12 CITY ACREAGE 05-13-09 05-13-09 0.75 Acres Lot 15-D CITY ACREAGE 05-13-09 05-13-09 Lot N53.5' OF 10 Block 4 WATKINS ADDN - WARREN 06-13-09 HERMITAGE CITY 31-14-10 31-14-10 0.5 Acres PT NE/4 NW/4 03-12-10 mh only sitting on parcel # 009-03011-000 Lot 9 Block 1 BELAIRE SUB 01-13-10 CITY ACREAGE 07-13-09 07-13-09 MOBILE HOME ONLY BRADCO MH PARK- LOT #16 15-13-10 MOBILE HOME ONLY ON CONTRACT TO BUY W/ RODNEY & PHYLLIS PARNELL 35-12-10 1.21 Acres S RD SE/4 SE/4	30.84 44.93 508.20 54.27 106.42 688.62 57.25 20.09 25.03 404.59 52.40 100.00 36.48
ROSS, MELISSA ROSS, VERONICA ET AL ROWELL, STEWART & KELLY ROWELL, STEWART ET UX RUSSELL, ANGELA RUSSELL, ANGELA RUSSELL, ANGELA & STEVE RUSSELL, KIMBERLY AND SHAWN RUSSELL, KIMBERLY D SALINAS, ISMAEL AND VEGA, MARIA SALVADOR, GELACIO SANCHEZ, MARIA SANDERS, BRADLEY JASON & ASHLEY MICHELLE SANDERS, BRADLEY JASON AND ASHLEY MICHELLE SANTIAGO, CHARLES	18-13-10 MOBILE HOME ONLY 15-14-11 Storage ON 018-15019-000 LAND 15-14-11 MH ONLY - ANN RICHARD LAND 11-12-10 3.18 Acres NW COR NE1/4 NE1/4 34-13-10 27.83 Acres PT W1/2 NW MPDA BEG NE COR W 1/2 NW TH S01*W1702.79' TH S712.14' TH N01*E702.79' TH E712.14' TO POB 34-13-10 2 Acres PT W RD NW/4 NE/4 Lot PT 12 CITY ACREAGE 05-13-09 05-13-09 0.75 Acres Lot 15-D CITY ACREAGE 05-13-09 05-13-09 Lot N53.5' OF 10 Block 4 WATKINS ADDN - WARREN 06-13-09 HERMITAGE CITY 31-14-10 31-14-10 0.5 Acres PT NE/4 NW/4 03-12-10 mh only sitting on parcel # 009-03011-000 Lot 9 Block 1 BELAIRE SUB 01-13-10 CITY ACREAGE 07-13-09 07-13-09 MOBILE HOME ONLY BRADCO MH PARK- LOT #16 15-13-10 MOBILE HOME ONLY ON CONTRACT TO BUY W/ RODNEY & PHYLLIS PARNELL 35-12-10 1.21 Acres S RD SE/4 SE/4 35-12-10 0.86 Acres SE/4 SE/4 COMMENCING AT THE SW/4 OF SE/4 Lot PT 27D CITY ACREAGE 06-13-09 06-13-09	30.84 44.93 508.20 54.27 106.42 688.62 57.25 20.09 25.03 404.59 52.40 100.00 36.48 58.47 49.45
ROSS, MELISSA ROSS, VERONICA ET AL ROWELL, STEWART & KELLY ROWELL, STEWART ET UX RUSSELL, ANGELA RUSSELL, ANGELA RUSSELL, ANGELA & STEVE RUSSELL, KIMBERLY AND SHAWN RUSSELL, KIMBERLY D SALINAS, ISMAEL AND VEGA, MARIA SALVADOR, GELACIO SANCHEZ, MARIA SANDERS, BRADLEY JASON & ASHLEY MICHELLE SANDERS, BRADLEY JASON AND ASHLEY MICHELLE SANTIAGO, CHARLES SAVAGE, FELTON SAVAGE, FELTON R. ET UX SAVAGE, LADANE ET UX	18-13-10 MOBILE HOME ONLY 15-14-11 Storage ON 018-15019-000 LAND 15-14-11 MH ONLY - ANN RICHARD LAND 11-12-10 3.18 Acres NW COR NE1/4 NE1/4 34-13-10 27.83 Acres PT W1/2 NW MPDA BEG NE COR W 1/2 NW TH S01*W1702.79' TH S712.14' TH N01*E702.79' TH E712.14' TO POB 34-13-10 2 Acres PT W RD NW/4 NE/4 Lot PT 12 CITY ACREAGE 05-13-09 05-13-09 0.75 Acres Lot 15-D CITY ACREAGE 05-13-09 05-13-09 Lot N53.5' OF 10 Block 4 WATKINS ADDN - WARREN 06-13-09 HERMITAGE CITY 31-14-10 31-14-10 0.5 Acres PT NE/4 NW/4 03-12-10 mh only sitting on parcel # 009-03011-000 Lot 9 Block 1 BELAIRE SUB 01-13-10 CITY ACREAGE 07-13-09 07-13-09 MOBILE HOME ONLY BRADCO MH PARK- LOT #16 15-13-10 MOBILE HOME ONLY ON CONTRACT TO BUY W/ RODNEY & PHYLLIS PARNELL 35-12-10 1.21 Acres S RD SE/4 SE/4 35-12-10 0.86 Acres SE/4 SE/4 COMMENCING AT THE SW/4 OF SE/4 Lot PT 27D CITY ACREAGE 06-13-09 06-13-09 16-14-09 39 Acres PT E/2 NE/4 11-14-10 12.73 Acres SE/4 SW NE; SW COR SE NE 32-13-11 0.25 Acres PT NE COR SE/4 SW/4	30.84 44.93 508.20 54.27 106.42 688.62 57.25 20.09 25.03 404.59 52.40 100.00 36.48 58.47 49.45 57.25 61.22 33.69 60.32
ROSS, MELISSA ROSS, VERONICA ET AL ROWELL, STEWART & KELLY ROWELL, STEWART ET UX RUSSELL, ANGELA RUSSELL, ANGELA RUSSELL, ANGELA & STEVE RUSSELL, KIMBERLY AND SHAWN RUSSELL, KIMBERLY D SALINAS, ISMAEL AND VEGA, MARIA SALVADOR, GELACIO SANCHEZ, MARIA SANDERS, BRADLEY JASON & ASHLEY MICHELLE SANDERS, BRADLEY JASON AND ASHLEY MICHELLE SANTIAGO, CHARLES SAVAGE, FELTON SAVAGE, FELTON R. ET UX	18-13-10 MOBILE HOME ONLY 15-14-11 Storage ON 018-15019-000 LAND 15-14-11 MH ONLY - ANN RICHARD LAND 11-12-10 3.18 Acres NW COR NE1/4 NE1/4 34-13-10 27.83 Acres PT W1/2 NW MPDA BEG NE COR W 1/2 NW TH S01*W1702.79' TH S712.14' TH N01*E702.79' TH E712.14' TO POB 34-13-10 2 Acres PT W RD NW/4 NE/4 Lot PT 12 CITY ACREAGE 05-13-09 05-13-09 0.75 Acres Lot 15-D CITY ACREAGE 05-13-09 05-13-09 Lot N53.5' OF 10 Block 4 WATKINS ADDN - WARREN 06-13-09 HERMITAGE CITY 31-14-10 31-14-10 0.5 Acres PT NE/4 NW/4 03-12-10 mh only sitting on parcel # 009-03011-000 Lot 9 Block 1 BELAIRE SUB 01-13-10 CITY ACREAGE 07-13-09 07-13-09 MOBILE HOME ONLY BRADCO MH PARK- LOT #16 15-13-10 MOBILE HOME ONLY ON CONTRACT TO BUY W/ RODNEY & PHYLLIS PARNELL 35-12-10 1.21 Acres S RD SE/4 SE/4 Lot PT 27D CITY ACREAGE 06-13-09 06-13-09 16-14-09 39 Acres PT E/2 NE/4 11-14-10 12.73 Acres SE/4 SW NE; SW COR SE NE	30.84 44.93 508.20 54.27 106.42 688.62 57.25 20.09 25.03 404.59 52.40 100.00 36.48 58.47 49.45 57.25 61.22 33.69

AUBERT MOSELEY ADDN 31-12-09 BILLBOARD ONLY SITS ON 713-0046-000E

SCHOBER OUTDOOR ADVERTISING

The Eagle Democrat	Legal Description	Amour
SCHOBER OUTDOOR ADVERTISING	CITY ACREAGE 04-13-09 04-13-09 BILLBOARD ONLY SITS ON 734- 00003-003C	39.2
SCHOBER OUTDOOR ADVERTISING	CITY ACREAGE 04-13-09 04-13-09 BILLBOARD ONLY SITS ON 734-	50.4
SCOBEY, THEODES (ESTATE)	00018-000C Lot PT 2 & 3 Block 22 ORIGINAL TOWN 31-12-09 W1/2 N 30'LOT2	57.2
SCOGINS, SANDRA J. & HARTON, JEREMY	&W1/2 S 35'LOT3 12-13-11 6.6 Acres S 6.60AC E/2 SW/4 SE/4	63.6
SCOTT		
SCRUGGS, LORETTA SELLERS, COURTNEY	Lot 4 & W41' 3 Block 1 CULBREATH & PIERCE 01-13-10 12-12-09 MH ONLY ON GAYLA MADDEN LAND	85.1 19.3
SENN, PAT	15-15-12 MOBILE HOME ONLY, SW NE	3.1
SHAW, ANITA	Lot PT 2 CITY ACREAGE 06-13-09 06-13-09 0.27 Acres	314.9
SHAW, PATRICK SHEKINAH MINISTRIES	Lot 2 & 3 Block 12 LINCOLN PARK ADDN-WARREN 08-13-09 11-12-10 0.28 Acres PT SE/4 SW/4	51.0 178.0
SHEKINAH MINISTRIES	11-12-10 0.26 Actes F1 3E/4 3W/4 11-12-10 1 Acres SW COR SW SE-1.6A; SE COR SE SW3A	421.7
SHELBY, KEVIN	Lot 3 OAKCREST SUB 12-13-10 0.76 Acres PT NW SE	57.9
SILVA, ERIKA ALMEIDA SILVILANDS, INC	08-13-09 0.25 Acres PT NW COR SE/4 NW/4 25-12-10 29.15 Acres PT E/2 NE SW-9.65A; PT W/2 NE SW-19.5	20.6
SILVILANDS, INC	13-13-12 10 Acres E1/4 SW1/4 SE1/4	16.6
SILVILANDS, INC	23-13-12 40 Acres SW1/4 NE1/4	57.6
SINCLAIR, RYAN	35-14-11 10.88 Acres N 5.46AC NW/4 NE/4 SW/4 S 4.95 AC SW SE NW PT SE SW (.47 AC)	83.2
SINGH, PRITPAL	Lot S 70' LOT 2 Block 12 ORIGINAL TOWN 06-13-09	119.2
SINGH, PRITPAL SLATER, DAVID	Lot PT 3 Block 12 ORIGINAL TOWN 06-13-09 E 30' LOT 3 & W 90' LOT 3	73.9
	Lot 61 MITCHAM LANDING (IMP ONLY) 34-16-12 IMPROVEMENT ONLY ON LOT #61 MITCHAM LANDING	
SLAUGHTER, DANIEL DEAN & LENGY DE LOS ANGELES	Lot 35 Block 2 CLOVERDALE 04-13-09	390.0
SLAUGHTER, TRACY W	30-12-10 40 Acres NW1/4 NE1/4	71.
SLAYTON, ALLEN M SLEET, NANCY M.	21-16-09 0.5 Acres PT NW COR SW SE 13-14-12 1.17 Acres PT E/2 NE/4 SE/4	39.8
SMALL, SCOTT & WILLENE OZMENT	Lot 1 Block 126 BANKS	277.9
SMILEY, LANELL	Lot PT 2 PRIMMS ADDN 07-13-09 NE/4 NW/4 PT LOT 2 52' X 104'	248.0
SMITH, CHARLIE & LOUISE CHILDS SMITH, FELICIA	05-14-11 5 Acres MOBILE HOME E JERSEY RD PT NW/4 SW/4 CITY OF HERMITAGE 31-14-10 MOBILE HOME ONLY ON RAY MAR-	321.
·	CANTEL LAND	299.9
SMITH, JEREMY W	Lot 12 EARL REYNOLDS LONGVIEW #1 19-15-08 PT SW SW;PT N/2 NW SEC.19,30 -15-8	
SMITH, KATHERINE SMITH, LEE EDWARD	Lot 4 HERRING ADDN 01-13-10 SE SE Lot PT 12 Block 22 ORIGINAL TOWN 31-12-09	38.º 57.º
SMITH, LEE EDWARD & JOYCE	Lot 1 Block 1 CLOVERDALE 04-13-09	79.
SMITH, PATRICK & TAMIKO	Lot 5C CITY ACREAGE 07-13-09 07-13-09	288.
SMITH, RICKEY G SMITH, ROY LYNN	31-13-11 3 Acres PT E/4 SE/4 SE/4 15-16-12 HOUSE ONLY ON PT NE SE	114.
SMITH, ROTETNIN	11-16-09 5.53 Acres PT S/2 NW1/4 SW1/4	8.3
SMITH, TAMIKO YVONNE	29-12-09 1.76 Acres 1.76A SW COR SE/4 SW/4	269.
SMITH, WILLIE JEAN SONALI INVESTMENTS LLC	Lot 11 & 12 Block 52 CITY OF HERMITAGE 31-14-10 Lot PT 25 & PT 27 Block 1 BLANKINSHIP ADDN 01-13-10 W92' LOT 25	26. 336.
SONALI INVESTIVILINTS LEG	LOT 27(92'X135')	330.
SOUTH ARK AUTO AUCTION, INC. SPEARS, JEREMY AND JASON	Lot E PT 5 CITY ACREAGE 07-13-09 07-13-09 1.44 Acres 05-16-10 15.02 Acres L 5A NE COR FRL S/2 SE/4 NE/4	90.
SPEARS, JEREMY AND JASON	05-16-10 15.02 ACIES L 5A NE COR FRL 5/2 SE/4 NE/4 05-16-10 5 Acres FRL NE COR S/2 SE/4 NE/4	26.: 42.:
SPEARS, ROANLD A	03-15-11 2.22 Acres COR PT E/2 FRL NE/4	62.
SPENCER, BEULAH	Lot 5 Block 3 LINCOLN PARK ADDN-WARREN 08-13-09	277.
SPENCER, SANDY ET AL SPRINGHILL COMMUNITY ASSOCIATION	01-13-09 11.43 Acres PT SE/4 SE/4 22-14-11 BLDG ONLY ON NE COR NW/4 NW/4	19. 92.
STANLEY, JAMES	Lot M 184' OF 2 CITY ACREAGE 01-13-10 01-13-10 M 184' OF 2, SW/4	38.
STANLEY, JAMES & VIVIAN	SE/4 Lot M 184' OF 2 CITY ACREAGE 01-13-10 01-13-10 M 184' OF 2, SW/4	38.
STANLEY, VIVIAN	SE/4-WARREN Lot 17 AKENS ADDN 01-13-10 PT NE/4 SE/4	38.
STANLEY, VIVIAN HARRIS	Lot N/2 OF 13 CITY ACREAGE 01-13-10 01-13-10 0.5 Acres LOT; N/2 OF	20.
STANTON, REBECCA MAE & COATS, JOSH-	13, NE SE, 01-13-10 22-15-12 1.78 Acres PT SE1/4 NW1/4	831.:
JA JAMES		
STEADMAN, KEVIN & LAURA STEADMAN, KEVIN AND LAURA	20-13-11 BANKS CITY M & B 20-13-11 4.36 Acres PT NW/4 20-13-11 0.46 Acres SW COR SE/4 NW/4 SW/4	102. 27.
STEADMAN, LAURA	18-13-11 6.34 Acres PT FRL S/2 SW/4	10.
STEADMAN, LAURA	Lot 3-4 & 7-12 Block 187	52.
STEADMAN, LAURA STEADMAN, LAURA & WEST, NICOLE	Lot 5-6 Block 187 BANKS 18-13-11 6.34 Acres PT FRL S/2 SW/4	340. 176.
STEPHENSON, RHONDA AND GARLAND III	Lot 35 Block 7 GANNAWAY ADDN 05-13-09	759.
STEPHENSON, RHONDA AND MCRAE, GARLAND III	Lot PT 33 Block 7 GANNAWAY ADDN 05-13-09 N1/2 E94.5' OF LOT 33	51.
STEVENS, SHANNON	CITY ACREAGE 12-13-10 12-13-10 0.9 Acres	51.
STOKELD, JACK H	08-12-10 40 Acres SE1/4 SE1/4	64.
STOKELD, JACK HERBERT	08-12-10 40 Acres NE1/4 SE1/4	70.
STOKELD, JACK HERBERT STOKELD, JACK HERBERT	25-12-11 29.69 Acres LESS 10.31A SW/4 NW/4 25-12-11 20 Acres N/2 NW/4 SW/4	40. 27.
STRANGE, TRACY	08-12-09 0.24 Acres PT SE/4 NE/4	18.
STRANGE, TRACY	CITY OF HERMITAGE 31-14-10 PT NE/4 SE/4	13.
STRAUS, STEVEN OR PAMELA STREBECK, TOMMY	03-15-10 51.34 Acres NW1/4 SE1/4; N 12A SW1/4 SE1/4 30-15-08 BLDG ONLY JOHN LAW LAND	93. 442.
STRONG, EDITH M.	Lot 1 CITY ACREAGE 07-13-09 07-13-09	301.
STRONG, LULA TROTTER	15-16-09 6.41 Acres TRACT D-PT SE SW & PT SW SE	10.
STROUD, BRENDA LEE ETAL STUARD, ERICA	Lot PT E/2 14 CITY ACREAGE 01-13-10 01-13-10 Lot 34 Block 2 RICHARDSON ADDN-WARREN 01-13-10	270. 456.
STUARD, KENNETH R. & ERICA	12-14-10 15.3 Acres PT NE/4 NW/4	34.
STUARD, KENNETH RANDALL	12-14-10 10.85 Acres S1/2 SE1/4 NW1/4 & COM NW COR S1/2 S1/2 SE NW GO E300' TO POB TH N117' E235' N50' E57' S167' W292' TO POB	98.
STIIADD VENNIETU DANIDALI AND EDAZED	EX PUB RD	66.
STUARD, KENNETH RANDALL AND FRAZER RANDALL	20-14-10 40 Acres SE/4 SW/4	
STUARD, KENNETH RANDALL AND FRAZER RANDALL	29-14-10 20 Acres E 17.5AC N/2 NE/4 NW/4	32.
STUCKS, OSCAR GENE	Lot PT 19 CITY ACREAGE 36-12-10 36-12-10	305.
SUGG, TERI SULLIVAN, DIANE	Lot 7-11 Block 96 CITY OF HERMITAGE 31-14-10 MOBILE HOME 22-16-12 2 Acres	446. 57.
SUTHERLAND, KRISTA	22-16-12 2 Acres 29-14-10 MOBILE HOME ONLY TRACY & TERRI SUTHERLAND LAND	345.
SUTTON, CLARENCE ET AL	Lot 7 & 8 Block 143 VICK 11-16-10 0.34 Acres	2.
SWAIN, JAMES	12-12-09 SE NW	177. 378
SWIFT, JULIA & AKILAH SWIFT, JULIA & AKILAH	Lot PT 2 CITY ACREAGE 36-12-10 36-12-10 0.69 Acres Lot PT 2 CITY ACREAGE 36-12-10 36-12-10 0.82 Acres	378. 47.
TAPIA, LAURA	07-13-09 2.5 Acres N 5 ACRES OF THE E 1/2 OF CENTER 440 FEET	6.
TAPIA, VICTOR XHARICATA ET AL	Less 2.50 acres SE 1/4 NE 1/4 Lot 9 CITY ACREAGE 07-13-09 07-13-09	223.
TAPIA, VICTOR XHARICATA ET AL	Lot E 60' 10 CITY ACREAGE 07-13-09 07-13-09	38.
TAPPEN, TIMOTHY J	Lot PT 9 BRADLEY SUB 06-13-09 0.69 Acres NE SE & SE SE	38.
TATE, ANGELA & TENNER, SHAMIKKA	Lot 18 & S1/2 16 Block 1 BLANKINSHIP ADDN 01-13-10	634.
「ATUM, CATRINA	18-14-11 MOBILE HOME ONLY ON JESSIE RAY TATUM LAND Lot 1 & 2 Block 167 BANKS	139. 13.
TATUM, CHAUNDRA		13.
,	Lot 3-4 Block 181 BANKS	_
TATUM, CHAUNDRA TATUM, CHAUNDRA TATUM, JESSIE RAY ET UX	18-14-11 1.5 Acres PT FRL S/4 S/2 NW/4	163.
FATUM, CHAUNDRA		163. 46. 80.

ember 22, 2023	Pa	age 7B
Owner	Legal Description	Amount
TATUM, R. T. TAYLOR, BRIDGETTE	03-14-11 1 Acres PT S/2 SW/4 NW/4 08-12-09 MH ONLY SITS ON RONNIE JOE TAYLOR'S LAND	35.34 26.47
TAYLOR, DOYLE C.	10-13-10 1.5 Acres PT NE/4 NE/4	481.54
TAYLOR, RONNY JOE TEMPLE, ASHLEY	08-12-09 3.2 Acres PT NW/4 SE/4 33-14-10 20 Acres W 20 AC SE NE	153.80 195.15
TEMPLE, CARROLL	26-15-09 3 Acres PT W/2 NE/4 SW/4	80.48
TEMPLE, JAMES B & BETTY J LIVING TRUST TEMPLE, JAMES B & BETTY LIVING TRUST	04-16-09 20.6 Acres N1/2 NE1/4 NE1/4 33-15-09 20 Acres S1/2 SE1/4 SE1/4	66.73 34.64
TENNER, JAMES & ANITA LOUISE SHAW	CITY ACREAGE 07-13-09 07-13-09 PT NE SW & PT NW SE (APPROX .6 A)	515.74
TENNER, SHA'MIKA	Lot 5 PIERSON ADDN 07-13-09 PIERSON ADD'N-SUB'D LOT 5 & 6	219.57
TERRY LAND ALISA K MORGAN HOPPER TRUST	02-13-10 8.64 Acres S RD NE1/4 SE1/4	21.89
TERRY, TYREE ET UX	11-16-09 20 Acres N1/2 NW1/4 SW1/4	31.28
THAYER, GEORGE & RUTH THE CAMPBELL FAMILY REVOCABLE LIVING	33-14-10 20 Acres W1/2 NW1/4 NW1/4 Lot PT 14 Block 22 ORIGINAL TOWN 31-12-09	92.29
TRUST THE ELSIE SWAIN REVOCABLE LIVING	12-12-09 40 Acres SE NW	156.17
TRUST THE FAIRGREEN FIELDS TRUST	Lot PT 4 36-12-10 0.47 Acres PT SE NW & SW NE	28.01
THE FAIRGREEN FIELDS TRUST	Lot 7 Block 4 JOHN SHARP HAMILTON ADDN 07-13-09	38.67
THE RUSSELL ALAN STROBEL AND PAMELA MCKINNEY STROB	31-12-10 40 Acres NW1/4 NE1/4	62.19
THE RUSSELL ALAN STROBEL AND PAMELA MCKINNEY STROB	31-12-10 40 Acres NE1/4 NW1/4	56.55
THOMAS, ASHLEY NICOLE	27-15-09 2.5 Acres A PART OF THE N1/2 OF THE SE1/4 OF THW SE1/4	392.41
THOMAS, BILLY E. THOMAS, DANTE LEMURAL	26-14-10 4.5 Acres PT SW COR NE1/4 SE1/4 Lot PT 18 CITY ACREAGE 01-13-10 01-13-10	8.13 38.67
THOMAS, EVA SUE (LIFE ESTATE)	29-15-10 0.09 Acres PT SW/4 NE/4	6.01
THOMAS, FRANKIE LEE	MEEK ADDN-WARREN 05-13-09 MOBILE HOME ONLY ON MELODY THOMAS LAND MEEK ADDN	82.04
THOMAS, HARRY LEE ET UX	Lot 6-8 Block 82 CITY OF HERMITAGE 31-14-10 MOBILE HOME	123.85
THOMAS, K. W. THOMAS, LAWRENCE & CYNTHIA	Lot 6 & PT 8 CITY ACREAGE 01-13-10 01-13-10 SUB'D SW/4 NE/4 Lot 6 BEASLEY ADDN 06-13-09	396.12 41.15
THOMAS, LAWRENCE JR	Lot 5 BEASLEY ADDN 06-13-09	327.45
THOMAS, MARK ANTHONY AND SHARON KAY	Lot 25 BRADLEY SUB 06-13-09 0.3 Acres	38.67
THOMAS, MELODY R	Lot PT 22-25 Block 3 MEEK ADDN-WARREN 05-13-09 N90' OF THE S140' OF 23,24,25 N90' OF THE S140' OF THE E24' OF 22	31.23
THOMAS, ROY	26-15-11 IMP ONLY SITS ON 019-26006-000	21.25
THOMAS, ROY LEE THOMAS, V. O. & ANNIE MAE	Lot 1 WOMBLE ADDN 32-12-09 Lot 7 Block 3 LINCOLN PARK ADDN-WARREN 08-13-09	38.67 26.28
THOMAS, VEOTIS & ANNIE MAE	Lot PT 8 & 9 Block 3 LINCOLN PARK ADDN-WARREN 08-13-09 N/2 N/2 LOT 8 & 9	177.44
THOMPSON, DAFFINEY	Lot 1 F CITY ACREAGE 01-13-10 01-13-10	38.67
THOMPSON, GERALD & EVELYN	Lot 24 MEADOWVIEW ADDN-WARREN 06-13-09 MEADOWVIEW ADD'N; SUB'D BLK 3; WATKINS ADD'N	38.67
THOMPSON, J C FAMILY LTD PARTNERSHIP	27-14-10 80 Acres W1/2 SW1/4	139.25
THOMPSON, J C FAMILY LTD PARTNERSHIP THOMPSON, J C FAMILY LTD PARTNERSHIP	28-14-10 54 Acres E 24A NE1/4 SW1/4; S3/4 NW/4 SE/4 29-14-10 80 Acres SE1/4 SW1/4; SW/4 SE/4	87.28 131.92
THOMPSON, J. C. FAMILY LTD PARTNER-	32-14-10 164.33 Acres NW1/4 NE1/4; PTS IN THE NW/4	260.48
SHIP THOMPSON, KENNETH & SCARLET (CON-	Lot 14 Block 29 ORIGINAL TOWN 06-13-09	30.72
TRACT) THOMPSON, LORI DEE AND POOL, JULIE	32-14-10 1.3 Acres N HWY SE1/4 NW1/4	42.11
RENEE, THOMPSON THOMPSON, LORI DEE AND POOL, JULIE	Lot 1-6 Block 61 CITY OF HERMITAGE 31-14-10	75.84
RENEE, THOMPSON		
THOMPSON, LORI DEE AND POOL, JULIE RENEE, THOMPSON	Lot ALL Block 62 CITY OF HERMITAGE 31-14-10	137.79
THOMPSON, LORI DEE AND POOL, JULIE RENEE, THOMPSON	Lot ALL FRL Block 63 CITY OF HERMITAGE 31-14-10	88.23
THOMPSON, LORI DEE AND POOL, JULIE RENEE, THOMPSON	HERMITAGE 32-14-10 32-14-10 2 Acres PT SW/4 NW/4	365.76
THOMPSON, LORI DEE AND POOL, JULIE RENEE, THOMPSON	HERMITAGE 32-14-10 32-14-10 2.47 Acres PT SW/4 NW/4	691.79
THOMPSON, NELSON & CORNELIUS	Lot E 108' 12 Block 22 ORIGINAL TOWN 31-12-09	282.86
THOMPSON, PHILE THOMPSON, PHILE ET AL	Lot K Block 2 RICHARDSON ADDN-WARREN 01-13-10 0.43 Acres 35-14-11 7.5 Acres PT E/2 SE/4 NW/4	20.09 46.68
THOMPSON, TOMMY JR ET AL	Lot PT 44 & PT 45 Block 3 MEEK ADDN-WARREN 05-13-09 W 47.5' OF	16.37
THORPE, DAVID & MARIANNE	15-16-11 25.2 Acres PT W1/2 NW LYING S OF RD	951.33
THRELKELD, CLINTON AND HOLLY	Lot 9-D Block 40 ORIGINAL TOWN 06-13-09	295.15
TINAJERO, FIDENCIO RIVERA TINOCO, MARTIN	Lot N PT LOT 3 Block 47 ORIGINAL TOWN 06-13-09 MEEK ADDN-WARREN 05-13-09 MOBILE HOME ONLY SPACE #5-	472.94 36.81
TOLEFREE, AUGUSTA K.	MYRTLE TR PARK MEED ADDN 08-12-09 7.8 Acres PT SE/4 NE/4 - 3.80AC; SW COR NE/4 NE/4 -	529.60
	4.00AC	
TOLEFREE, BOBBY H & MAMIE TOLEFREE, BOBBY H & MAMIE	Lot E/2 OF 10 Block 1 J.E. MARTIN 31-12-09 Lot W/2 OF 10 Block 1 J.E. MARTIN 31-12-09	20.09 92.57
TORRES, ERIBERTO & MARIA	Lot 7 Block 50 CITY ACREAGE 06-13-09 06-13-09 LOT 7 BLK 50 NE/4 SW/4 (SUB'D LOT 9 & 10-WARREN)	124.26
TORRES, FRANCISCO P	Lot PT 5 Block 18 ORIGINAL TOWN 31-12-09	146.56
TORRES, HECTOR & ELOISA Z TORRES, HECTOR & ELOISA Z	Lot 47 Block 3 CLOVERDALE 04-13-09 Lot 11 Block 1 PIERSON-TURNER ADDN-WARREN 07-13-09	809.95 434.52
TORRES, HECTOR & YOLANDA	Lot 11 C.W. FREER 35-12-10	315.68
TORRES, HECTOR AND ELOISA	Lot 9 Block 2 BELAIRE SUB 01-13-10	543.55
TORRES, HECTOR MARTIN TORRES, HECTOR MARTIN	Lot 9 Block 38 ORIGINAL TOWN 06-13-09 Lot PT 28 CITY ACREAGE 32-12-09 32-12-09	57.25
TRACY, JAMES R	33-13-10 40 Acres SE/4 SW/4	57.69
TRACY, JAMES R TROTTER, CALVIN	04-14-10 81.35 Acres PT FRL NW/4 NE/4; PT FRL NE/4 NW/4 15-16-09 15 Acres L 2A NW COR N 17A SE1/4 SE1/4	128.27 70.92
TULLOS, KRISTY	11-13-10 MH ONLY JAMES CLEMENT LAND	125.18
TURNER, ANNA TURNER, CHERYL	Lot PT 8 CITY ACREAGE 05-13-09 05-13-09 MOBILE HOME 36-14-12 10.01 Acres S/2 SW/4 NW/4	75.84 14.20
TURRUBIARTEZ, FRANCISCO	Lot 5 Block 43 ORIGINAL TOWN 06-13-09	502.05
TURRUBIARTEZ, FRANCISCO & SANDRA	Lot PT 5 CITY ACREAGE 06-13-09 06-13-09 LOT; PT 5 SUB'D NE/4 NW/4-WARREN	550.47
TYSON, YOLANDA	Lot PT 3 & 6 36-12-10 3 Acres PT NE NE	32.53
UNITED BUILT-HOME, INC UNITED BUILT-HOMES INC	32-13-11 1 Acres PT NE/4 SW/4 32-13-11 1 Acres PT NE/4 SW/4	46.62 278.61
URBINA, RENE	Lot 1-4 Block 100 CITY OF HERMITAGE 31-14-10 MH ONLY ON SAMU- EL RAMOS LAND 06-02-2021	29.39
VALENTIN, JOSE L & MARTINEZ, DELIA J	Lot 13 CITY ACREAGE 07-13-09 07-13-09	82.14
VANCE, LINDA THOMAS	Lot W/2 OF 1 CITY ACREAGE 06-13-09 06-13-09 0.2 Acres	57.25
VANDERZWALM, DOROTHY VAUGHAN, GEORGE	30-12-09 1 Acres NE COR N/2 N/2 NE/4 SE/4 Lot 8-10 Block 102 CITY OF HERMITAGE 31-14-10	21.96 38.67
VELIZ, REBECCA & CORCULES, JOSE ANTONIO	Lot 34 Block 26 ORIGINAL TOWN 31-12-09	376.91
VEREIT REAL ESTATE LP	Lot 9 Block 49 ORIGINAL TOWN 06-13-09	255.49
VILLEDA, ALEJANDRO	Lot PT 10 Block 1 CLOVERDALE 04-13-09	385.69
VINES, CODY AND CLARK, MADISON VIZCAYA, JOANNA CORTES	01-16-12 3 Acres PT E1/2 SE1/4 NE1/4 Lot 7 & PT LOT 2 Block 21 ORIGINAL TOWN 31-12-09	1,110.64 232.05
WAGGENER, SUSAN ELIZABETH GRAY	03-15-11 1 Acres PT E/2 NE/4 SE/4	376.06
WALKER, DOROTHY JEAN ETAL WALKER, GEORGE A	32-16-09 5 Acres PT W1/2 NW1/4 NE1/4 Lot 17 Block 3 CLOVERDALE 04-13-09	125.60 334.88
WALKER, LUTHER & BOBBIE	32-16-09 15 Acres PT E1/2 SE1/4 NW1/4	25.10
WALLACE, EVERETT B.	Lot 1, 2 & E26' 3 Block 1 CULBREATH & PIERCE 01-13-10	291.42
WALLACE, GEORGE WALLACE, HERTHON JOHN ED ET AL	14-12-10 2.28 Acres PT NE/4 NW/4 31-12-09 0.5 Acres SUB'D NW/4 NW/4 - W/2 LOT 2	164.52 33.08

Owner	Legal Description	Amount
WALLACE, J.T. & PAULINE	Lot PT 2 CITY ACREAGE 01-13-10 01-13-10 SUB'D SE/4 NE/4 1-13-10	47.95
WALLACE, J.T. & PAULINE WALLACE, J.T. & PAULINE	PT LOT 2 Lot PT 1 CITY ACREAGE 01-13-10 01-13-10 30B D 3E/4 NE/4 1-13-10 PT LOT 2	130.97
WALLAGE, J. I. & PAULINE	1-13-10 PT LOT 1 75'X 175'	130.97
WANGLE, LAVERNE & BETTY	09-12-09 CAMP BUILDING ONLY	247.43
WARD, BRANDON	14-13-10 2 Acres PT N/2 SW/4 SE/4	173.70
WARD, FELICIA	Lot N146'& W106' 16 Block 42 ORIGINAL TOWN 06-13-09 N 146'X W 106' LOT 16 SE/4 NE/4 6-13-9 ORIGINAL TOWN	186.82
WARE, NATASHA	Lot N24' 7 & LOT 8 BELLS SUB OF WILSON ADDN 06-13-09	47.95
WARE, NATASHA	Lot 9 & 10 BELLS SUB OF WILSON ADDN 06-13-09	57.25
WARE, NATASHA	Lot 17 BELLS SUB OF WILSON ADDN 06-13-09	36.81
WARREN, SAMMI JO	10-16-10 3.08 Acres PT W/2 SW/4 NW/4	6.13
WATSON, TIM LAVAR	Lot 16 CITY ACREAGE 32-12-09 32-12-09	57.25
WEAVER, REX & FRANCES	Lot PT 8 Block 2 WATKINS ADDN - WARREN 06-13-09	254.87
WEBB, C. J.	20-13-11 1 Acres PT W/2 SE/4 NE/4 SW/4	46.62
WEBB, ELIZA ESTATE	Lot 10 Block 3 LINCOLN PARK ADDN-WARREN 08-13-09	26.28
WEBB, ELMO	16-15-09 1 Acres PT SW SE MPDA COM SE COR SW SE W174.73' TO POB W181.27' N225.85' N81*E183.50' S254.37' TO POB	3.41
WEBB, ELMO (LIFE ESTATE)	02-16-09 20 Acres N/2 SW/4 SE/4	29.03
WEBB, ELMO (LIFE ESTATE)	02-16-09 4 Acres SW COR NE1/4 SW1/4	103.03
WEBB, JUDY ANN H.	29-13-10 3.19 Acres PT N/2 SW/4 NW/4	103.60
WEBB, TABATHA M	Lot PT 14 CITY ACREAGE 01-13-10 01-13-10 0.75 Acres	38.67
WELLS, JIMMY M. ET UX	24-14-10 37 Acres PT NW1/4 SW1/4	283.56
WEST, JOHN E.	01-12-09 BUILDING ONLY PT SW/4 NE/4 (ON KAY YOUNG LAND)	8.27
WEST, KENNEDY	CITY ACREAGE 35-12-10 35-12-10 2.5 Acres	798.78
WHEELER, DEBORAH ANN, JOSHUA E., HUNTER MCCLAIN, A	03-16-09 4.65 Acres PT SW CORNER OF THE SW1/4 SW1/4 AND RUN NORTH 609.80FT TO POINT OF BEG. RUN EAST 1137.51FT THENCE RUN NORTH 177.76FT THENCE RUN WEST 1137.51FT THENCE RUN SOUTH 177.76 BACK TO THE POB LOT #4	9.29
WHITE BILL R & SHIRLEY	Lot 88 MITCHAM LANDING (IMP ONLY) 33-16-12 LOT#88	45.08
WHITE, BRENDA C	09-17-10 13.86 Acres E1/2 SW NE EXC E 231'	22.60
WHITE, CHRISTY LYNN	25-13-11 20 Acres S/2 SE/4 SW/4	40.74
WHITE, CHRISTY LYNN	25-13-11 19.89 Acres E3/4 NE/4 SE/4	81.07
WHITE, CHRISTY LYNN	25-13-11 5.14 Acres NW CORNER SW 1/4 SE 1/4 1.95 ACRES SW 1/4 SE 1/4 NW CORNER SW 1/4 SE 1/4 3.19 ACRES	17.29
WHITE, D. P.	27-12-10 3 Acres PT E/4 SE/4 SE/4	848.75
WHITE, DAVID C. ET UX	27-12-10 2 Acres MOBLE HOME NE COR SE/4 NE/4	351.94
WHITE, GREG	30-13-09 #21 - MOBILE HOME IMP ONLY-CARMAL DEER CLUB LAND	42.69
WHITE, HEATH	27-15-09 2 Acres LOT 10 SW/4 SE/4	57.91
WHITE, HENRY CARL	24-13-09 6.65 Acres N PT NW1/4 SE1/4	11.41
WHITE, JOHN W.	27-12-10 1 Acres PT SE/4 SE/4	412.16
WHITE, JOHN W. & MONTI	27-12-10 0.64 Acres PT SE/4 SE/4 LOT 1	42.11
WHITE, ROGER D	09-17-10 5.93 Acres PT SW NE MPDA COM NW COR SW NE GO S88*E1100.52' TO POB TH S88*E231.61' S00*E1317.7' N88* W231.61' N00*W1317.82' TO POB	10.71
WHITE, SAMMI	10-16-10 IMP ONLY SITS ON 013-10005-001	18.43
WHITE, WAYNE	Lot PT 11 & PT 12 Block 1 WATKINS ADDN - WARREN 06-13-09 PT 11 & PT 12 BLK 1	829.14
WHITE, WAYNE	Lot PT 12 CITY ACREAGE 36-12-10 36-12-10 1 Acres	57.25
WHITLOCK, LATRESIA & BOBBY	24-12-10 3 Acres PT NE1/4 SE1/4	75.40
WILEY, GRADY JR.	Lot PT 18 & 19 AKENS ADDN 01-13-10 E20' LOT 18 & W40' LOT 19 PT NE/4 SE/4	38.67
WILKERSON, DESTINY L	24-14-10 3 Acres PT NW/4 NW/4	80.48
WILLIAMS, CHAD	32-12-09 1.09 Acres W RD PT NE/4 SW/480AC; PT LOT 2 NE/4 SW/429AC	1,077.77
WILLIAMS, DONNIE	32-14-11 MOBILE HOME ONLY - M.L. CHILDS LAND	49.45
WILLIAMS, JOSHUA A AND KATIE M	27-13-10 10.03 Acres A PART OF THE SE 1/4 OF THE SW1/4	2,439.88
WILLIAMS, KAREN YVETTE & GILBERT, ADOLPH & WASHING	13-14-12 2 Acres SW COR W/2 NE/4 SE/4	290.88
WILLIAMS, KRISTY	22-16-12 MH ONLY ON BOBBY & BEVERLY WILLIAMS LAND	387.90
WILLIAMS, NEIL E.	19-14-10 10 Acres W/2 S/2 SE/4 SE/4	18.92
WILLIAMS, RONALD DELL ET UX	Lot PT 3 CITY ACREAGE 36-12-10 36-12-10	392.40
WILLIAMS, TIERA	Lot W/2 16 & W/2 17 CITY ACREAGE 01-13-10 01-13-10 LOT; W1/2 16 & W/217, SUB'D SE SE, 01-13-10	38.67
WILLIAMS, VEOPHIS L JR	Lot PT 17 CITY ACREAGE 06-13-09 06-13-09 0.5 Acres	224.51
WILLIAMS, VEOPHIS LEE JR	Lot 10 Block 1 BELAIRE SUB 01-13-10	531.16
WILLIAMS, VEOPHIS LEE JR	Lot PT 9 A CITY ACREAGE 07-13-09 07-13-09 (RENT HOUSE ON S MARTIN)	304.44
WILMINGTON SAVINGS FUND SOCIETY	Lot W160.44' OF 49 CITY ACREAGE 31-12-09 31-12-09	835.96
WISE LATIDA MADIC	LL of C Diook 42 ODICINAL TOWN OC 42 OO	700

Owner	Legal Description	Amount
WISE, RONALD & JOSEPH	28-16-09 3 Acres PT S/2 NW/4 NW/4	80.48
WITHERS, CATHERINE D	Lot W 91' LOT 3 H.L. TURNER ADDN 06-13-09 H.L. TURNER ADD'N-WARREN W 91' LOT 3	564.72
WITHERS, JENNIFER REDDIN	Lot 13 BRADLEY SUB 06-13-09 0.21 Acres	38.67
WOLFE, BRANDY KAY	Lot 6 CITY ACREAGE 06-13-09 06-13-09 0.15 Acres	62.93
WOLFE, JOHN PATRICK	Lot 14-C Block 19 ORIGINAL TOWN 31-12-09	62.93
WOLFE, MICHAEL F	01-14-10 11.74 Acres PT S/2 NW/4 SW/4	2,208.31
WOLFE, THOMAS L. ET UX	Lot PT 4 PT W/2 NW 35-12-10 2.5 Acres PT W/2 NW/4-S 2.5AC LOT #4	169.31
WOOD, BEN	15-15-10 2.34 Acres NW COR NW1/4 NW1/4	75.96
WOOD, BENJAMIN	16-15-10 0.21 Acres PT NE/4 NE/4	2.10
WOOD, JONATHON & ROBIN	20-13-10 7.05 Acres E RD NW1/4 SE1/4 NW1/4 & NE1/4 NW1/4 PT SE1/4 NW1/4	1,410.93
WOOD, SUNNIE	Lot 1-15 Block 15 INGALLS 29-15-10 1.76 Acres	391.85
WOODARD, DEBRA ANN	35-14-11 6.57 Acres PT S/2 NE/4 SW/4	350.26
WOODARD, HAYLEY	08-13-09 2 Acres A PART OF THE SE/4 NE/4	638.49
WOODARD, RUSSELL H. ET UX	35-14-11 17.19 Acres S 4.57AC NE/4 NE/4 SW/4; PT S/2 NE/4 SW/4	81.38
WOODS, MARY FRANCES	32-13-11 1.22 Acres 1.22AC NE COR SW/4 NW/4	56.78
WORD TIMBER COMPANY, INC	Lot ALL Block 65 BANKS	36.28
WORD TIMBER COMPANY, INC	Lot ALL Block 66 BANKS	36.28
WORD TIMBER COMPANY, INC	Lot ALL Block 91 BANKS	71.06
WORTHY, HAZEL AND JOHN	Lot 8 & 9 Block 4 BUTLERS ADDN 06-13-09	66.55
WRIGHT, LOUIS JR	Lot 4 Block 2 CULBREATH & PIERCE 01-13-10	516.92
WRIGHT, NANCY E	Lot 5 Block 2 CULBREATH & PIERCE 01-13-10	49.82
WRIGHT, WILLIE & GRACIE	Lot PT 9 & 10 CITY ACREAGE 01-13-10 01-13-10 1.63 Acres	57.25
WRIGHT, WILLIE & GRACIE MAE	Lot PT 1 CITY ACREAGE 01-13-10 01-13-10 PT 1, NW SE	57.25
WRIGHT, WILLIE & GRACIE MAE	Lot PT 1 CITY ACREAGE 01-13-10 01-13-10 PT 1, NW SE	20.70
XHARICATA, JOSE	Lot N 68' OF 4 Block 5 WATKINS ADDN - WARREN 06-13-09	30.09
XHARICATA, YENI	CITY ACREAGE 07-13-09 07-13-09 MOBILE HOME ONLY CAMERON MH PARK LOT #7	57.25
XHARICATA, YENI	CITY ACREAGE 36-12-10 36-12-10 0.9 Acres PT S/2 SE/4	40.53
XHARICATA, YENI	CITY ACREAGE 36-12-10 36-12-10 2.5 Acres A PART OF THE SW1/4 OF THE SE1/4 COMMENCING AT THE NW CORNER OF SAID SW 1/4 OF SE1/4	173.72
XHARICATA, YENI	CITY ACREAGE 36-12-10 36-12-10 1 Acres	119.20
XHARICATA, YENI FRANCISCA	Lot 19 Block 48 ORIGINAL TOWN 06-13-09	264.17
XHARICATA, YENI FRANCISCA	Lot N PT 38 CITY ACREAGE 32-12-09 32-12-09 0.13 Acres	245.58
XM PROPERTIES & MORE LLC	Lot 9 Block 3 CLOVERDALE 04-13-09	855.79
XM PROPERTIES & MORE LLC	Lot 1 Block 3 SOUTHERN ADDN-WARREN 01-13-10	402.31
YEPES, CARLOS	Lot 12 Block 38 ORIGINAL TOWN 06-13-09 0.25 Acres LOT 12 BLK 38	1,045.34
YEPEZ, CARLOS	Lot S 6' 5 & ALL 6 PRIMMS ADDN 07-13-09	95.14
YORK, EARL D. ET AL	28-16-09 10.38 Acres PT E 3/4 NW/4 NW/4	20.15
YORK, EARL D. ET UX	28-16-09 1 Acres NE COR NW1/4 NW1/4	35.34
YORK, ED (ESTATE)	Lot 1 CITY ACREAGE 01-13-10 01-13-10 1 Acres LOT 1, SW SE, 01-13-10	38.67
YORK, LINDA L. & OLA MAE DUNCAN	Lot PT 12 & ALL 22 CITY ACREAGE 06-13-09 06-13-09	38.67
YORK, SUSIE	Lot 3 CITY ACREAGE 06-13-09 06-13-09 0.3 Acres LOT 3 SUB'D LOT 21 NW SW	38.67
YOUNG, CASSANDRA	Lot PT 4 CITY ACREAGE 01-13-10 01-13-10 N 132' X 330'	371.96
YOUNG, KAY	01-12-09 35.76 Acres PT E RD & W BR SW/4 NE/4 35.76AC	93.43
YOUNG, KAY	01-12-09 1 Acres NW CORNER OF SW/4 NE/4	69.19
YOUNG, KAY	01-12-09 5.56 Acres PT. SE/4 NE/4	17.29
ZAROGOZA, MANUEL	GANNAWAY ADDN 05-13-09 MOBILE HOME ONLY - #14 GANNAWAY ADDN LAURA LEA LANE	78.32
	1 - 1 1 1 1 - 1 - 1 - 1 - 1 - 1 - 1 - 1	1

NOTICE IS HEREBY GIVEN THAT said several tracts, lots or parts of lots, will be held as delinquent for a one-year period from this date and then certified to the State of Arkansas, Commissioner of State Lands, for collection or to be sold, unless the delinquent taxes, penalties, and costs are paid before the end of the one-year period.

15-14-11 13.5 Acres PT SE/4 SW/4; N/2 S/2 SW/4 SE/4

November 22, 2023 /s/Herschel Tillman Sheriff & Collector

24.77

Publication cost of \$2,197.04 is to be paid by the Bradley County Collector's Office.

Publisher's Note: The actual cost of publication is paid for by the delinquent tax payers in the form of an additional charge added by the collector when the delinquent taxes are paid or the property is sold for back taxes. Arkansas Code (26-37-107) in part: (2) The fee (\$1.50 per track) shall be added as costs of forfeiture...

DELINQUENT PERSONAL TAX LIST

Lot 6 Block 43 ORIGINAL TOWN 06-13-09

WISE, LAURA MARIE

The Personal Tax Books of Bradley County reflect the following list of personal property to be delinquent for nonpayment of taxes for the year 2022.

Parcel	Owner	Sch. Dist.	Description	Amount
90012030	919 WARREN	010	Business Personal	625.87
90011998	A&M LOGGING LLC.	121	Business Personal	211.38
00016712	ABRAHAM, LATOYA A	010	Personal Property	128.72
00019791	ACUAPA, MARIA	010	Personal Property	205.90
00018631	ACUAPA, STEVE	010	Personal Property	103.51
00013828	ADAIR, JAMES OTTO	011	Personal Property	886.95
00017750	ADAMS, BRITTANY	140	Personal Property	982.93
00011753	ADAMS, CHRISTOPHER SHAUN	140	Personal Property	57.55
00008009	ADAMS, DARRYL & PAMELA P	010	Personal Property	140.40
00017711	ADAMS, DARRYL JR	010	Personal Property	593.90
00009296	ADAMS, HARRY	010	Personal Property	1,106.86
00019549	ADAMS, LANDON	010	Personal Property	254.23
00015891	AGUILAR, MEJORADA, JESUS	010	Personal Property	274.77
00016674	ALDY, HALEY E	010	Personal Property	187.76
00018196	ALFORD, CHRISTOPHER M	010	Personal Property	56.05
00019863	ALI, AMINAH	010	Personal Property	54.02
00015862	ALLEN, BRANDON	010	Personal Property	375.63
00016464	ALLEN, JIMMY	140	Personal Property	94.99
00000176	ALLEN, LAWRENCE O. JR.	121	Personal Property	148.16
00019763	ALLEN, SIERRA ROSE	121	Personal Property	35.34
00004646	ALLISON, YVONNE	010	Personal Property	130.57
00014358	ALLRED, SABRINA	010	Personal Property	25.93
00014372	ALONSO, MARIA	010	Personal Property	669.22
00015437	ALVARADO, ELSA LEON	010	Personal Property	107.82
90011178	AMERIGAS PROPANE, LP	120	Business Personal	48.48
00020054	ANDERSON, BRADFORD	011	Personal Property	40.94
00004153	ANDERSON, ELIZABETH	010	Personal Property	111.82
00017267	ANDERSON, MICHAEL & ELIZABETH	010	Personal Property	223.73
00004359	ANDERSON, ROBERT & CAROLYN	010	Personal Property	219.36
00018031	ANDRUS, KAYLA	010	Personal Property	128.42
00004866	ANGLE, ALVIN	011	Personal Property	38.42
00009133	ANGLE, SAMMY	120	Personal Property	34.71
00019544	AQUINO, LUIS	120	Personal Property	289.72
00006812	ARCE, JOHNNY	120	Personal Property	190.66
00019671	ARMSTRONG, ANABELL	120	Personal Property	68.46
00019651	ARMSTRONG, BRADY	121	Personal Property	24.98
00018646	ARMSTRONG, GREGG	121	Personal Property	127.61
00005971	ASHCRAFT, BONNIE LYNN	121	Personal Property	566.41
00007481	ASHCRAFT, KEVIN OR SHELLY	011	Personal Property	458.91

Parcel	Owner	Sch. Dist.	Description	Amount
00017823	ASHLEY, COLLIN	011	Personal Property	1,099.72
00017633	ATKINS, CHRISHUN	010	Personal Property	283.00
00016433	ATKINS, KRISTI	010	Personal Property	246.79
00017686	ATKINS, LATANZA	010	Personal Property	179.47
00018235	ATKINS, LATOYA L	010	Personal Property	134.26
00010374	ATKINS, LINDA	010	Personal Property	4.58
00015819	ATKINS, TIFFANY	010	Personal Property	304.59
00019637	AUCOIN, TYLER JOSEPH	121	Personal Property	434.83
00020118	AVERY, AUDRIENNA	120	Personal Property	24.19
00011619	AVERY, FELICIA	010	Personal Property	357.16
00020090	AVERY, JAHEIM, J	010	Personal Property	38.95
00017180	AVERY, TAUSHA MONET	010	Personal Property	463.85
00011845	BAGGETT, AMY E	140	Personal Property	266.39
00012073	BAGGETT, MARK H	010	Personal Property	570.84
00019446	BAILEY, AUSTERLLA	010	Personal Property	309.82
00016468	BAILEY, NELSON	140	Personal Property	267.76
00017669	BAIRD, JAZMEN	010	Personal Property	132.73
00019242	BAISA, JUAN R	010	Personal Property	108.13
00001409	BAKER, BRUCE D.	010	Personal Property	185.91
00003603	BAKER, CARL	120	Personal Property	58.63
00014890	BAKER, CLINTON & VERON-ICA	011	Personal Property	778.33
00017604	BAKER, TRAVIS	010	Personal Property	29.43
00017268	BARAJAS, ARACELI	010	Personal Property	182.91
00017946	BARKER, KIERRA	010	Personal Property	106.90
00019496	BARNES, ADAM AND KATIE	011	Personal Property	49.67
00012393	BARNES, BOBBY & PEGGY	010	Personal Property	274.90
00019388	BARNETT, BILLY	011	Personal Property	411.04
00017241	BARTON, JERAMEY	011	Personal Property	199.66
90011902	BAUSCH HEALTH US LLC	010	Business Personal	19.27
00008122	BEASLEY, EVERETTE LEN	010	Personal Property	206.82
00018182	BELCHER, FUSENNIA D	120	Personal Property	174.85
00011276	BELCHER, NORA	010	Personal Property	7.28
00020120	BELCHER, YASMINE	010	Personal Property	51.25
00017506	BELIN, CANDICE	010	Personal Property	51.87
00018615	BELIN, JEREMIAH M	010	Personal Property	184.99
00015663	BELIN, LAKIESHA ANN	010	Personal Property	213.28
00018908	BELIN, MATT & AMANDA	120	Personal Property	305.82
00010442	BELIN, ROGER L	121	Personal Property	111.61
00015599	BELIN, SHIRLEY	010	Personal Property	327.34
00015882	BELIN, SHUNDA L	010	Personal Property	29.72
00017866	BELIN, WENDY & MICHAEL	011	Personal Property	286.74
00019504	BELL, GEORGE & KELLY	010	Personal Property	503.81
00008249	BELL, JEFFERY	010	Personal Property	42.53
00019335	BELL, LAKESHA L	010	Personal Property	468.65
00018553	BENITEZ, ARMANDO H	121	Personal Property	30.25
00004039	BENNETT, BOBBY	010	Personal Property	670.45
00018968	BENNETT, MELISSA L	011	Personal Property	79.58
00019453	BENSON, LORI D	011	Personal Property	43.19
00019050	BESS, ASIA S	010	Personal Property	90.92
00019592	BESS, KESHIA	010	Personal Property	465.99

730.74

Parcel	Owner	Sch. Dist.	Description	Amount
00008149	BEST, THOMAS	121	Personal Property	952.74
00010418	BIGGS, CHRIS D	121	Personal Property	170.73
90011976	BISSELL RENTAL LLC-MAD BUTCHER	010	Business Personal	12.51
00017628	BLACK, MICHAEL K	121	Personal Property	992.10
00008443	BLACKMAN, RONALD S	010	Personal Property	58.39
00018876	BLACKMON, TABRINA T	010	Personal Property	33.42
00019310	BLANKINSHIP, CHEYENNE SUMMER	121	Personal Property	51.87
00013182	BLANKINSHIP, HOUSTON	121	Personal Property	38.70
00018209	BLANKINSHIP, JULIA	010	Personal Property	215.73
00012100	BLANNER, RENEE	010	Personal Property	95.96
00012116	BLOUNT, DEBBIE	121	Personal Property	288.98
00016615	BLUEFORD, DEMARIO	010	Personal Property	332.08
00016110	BLUEFORD, FRANCHESKA	010	Personal Property	226.82
00012042	BODIFORD, BLAKE	010	Personal Property	100.75
00018133	BOOKER, KENNETH A	120	Personal Property	91.54
00016816	BOOKER, VICTOR	010	Personal Property	192.68
00017434	BOOTHE, DELILA	010	Personal Property	159.47
00017370	BORTELL, JAY A JR	011	Personal Property	149.01
00017442	BOSWELL, CURTIS LEE	010	Personal Property	166.75
00004615	BOSWELL, HENRY L.	010	Personal Property	167.16
00014123	BOSWELL, KENISHA N	010	Personal Property	78.00
00011613	BOSWELL, MARY MCKINLEY	010	Personal Property	17.13
00008439	BOSWELL, MICHAEL	121	Personal Property	217.87
00011594	BOSWELL, SHAWANA (JACK-SON)	010	Personal Property	663.38
00000642	BOSWELL, TOMMY	010	Personal Property	118.27
90007154	BOWEN, LAURA A	011	Personal Property	193.18
00003612	BOWEN, URSULA	010	Personal Property	23.21
00000861	BOWIE, JESSE JERRY & FRANCYNE	011	Personal Property	424.76
00019499	BRADFORD, BRITTANY	011	Personal Property	231.03
90011296	BRADLEY BRAND FURNITURE	010	Business Personal	217.58
00010469	BRADLEY, CHAD	011	Personal Property	151.80
00013792	BRADLEY, CHANCE	011	Personal Property	1,100.84
00016059	BRADLEY, RICKY	010	Personal Property	40.81
00014849	BRAGGS, MANTREAL	010	Personal Property	103.20
00011833	BRANCH, CURTIS	121	Personal Property	291.15
00018625	BRANDON, DAISHA L	010	Personal Property	194.71
00020062	BRANDON, TENESHA R	010	Personal Property	68.46
00020147	BRANNEN, JUSTI	010	Personal Property	59.56
00015142	BRANTLEY, PEARL D	010	Personal Property	96.14
00000943	BRASWELL, BENNIE	010	Personal Property	176.08
00016576	BRASWELL, DEBORAH G	010	Personal Property	161.62
00015490	BRASWELL, EDDIE C	010	Personal Property	385.45
00001493	BRASWELL, EDDIE L	010	Personal Property	69.39
00002076	BRATTON, JIM & WANDA	140	Personal Property	22.75
00008197	BRATTON, JIMMY R JR & DONNA	140	Personal Property	83.73
00002238	BREWSTER, SHELBY	011	Personal Property	90.33
00018271	BRICE, MARY J	011	Personal Property	109.25

Parcel	Owner	Sch. Dist.	Description	Amount
00018956	BROOKS, MONTRAIL L BROUGHTON TESIAH J	010	Personal Property Personal Property	7.90 195.39
00018609	BROUGHTON, CODY D BROUGHTON, CYNTHIA L	121	Personal Property Personal Property	156.17 77.62
00017213	BROUGHTON, MARCUS BROUGHTON, TRENTON	010	Personal Property Personal Property	35.84 357.78
00018899 00019396	BROWN, DEANGELO BROWN, KEY AIRA	010	Personal Property Personal Property	71.54 332.87
00019631 00019724	BROWN, MICHAEL A BROWN, MICHAEL JEROME	011	Personal Property Personal Property	122.97 17.99
00019076	BROWN, STEVEN BROWN, TERESA & MILLER,	010	Personal Property Personal Property	25.93 94.69
00019500	DONALD BROWN, TICARA	010	Personal Property	9.50
00004115 00019556	BRUMLEY, JAMES MICHAEL BUCKLEY, DARIUS	010	Personal Property Personal Property	41.85 401.69
00019748	BUNCH, ASHLEIGH	010	Personal Property	159.78
00016276 90011873	BURCH CONSTRUCTION	011	Personal Property Business Personal	73.08 10.43
00017843 00003330	BURCH, CHRISTOPHER B. BURCH, RONALD	010 121	Personal Property Personal Property	82.92 495.30
00003989 00004676	BURCHETT, ANN BURKHART, JAMES R.	010	Personal Property Personal Property	43.51 158.80
00017934 00008610	BURKHART, KATHERINE BURKHART, MICHAEL A &	010	Personal Property Personal Property	266.16 161.62
00017649	KIMBERLY BURKS, DEXTER & TYLER	011	Personal Property	460.59
00016389	RENAE BURKS, KRISTINA	011	Personal Property	85.46
00011275	BURLEY, TIMOTHY BURNS. AMBER M	011	Personal Property Personal Property	104.49 270.40
00019930	BURROWS, ROSS AND NARANJO, YOLAN	011	Personal Property	177.78
00010001	BURSON, KELLY & MELISSA BURSON, MEGAN J	121	Personal Property Personal Property	1,859.78
00003399	BURTON, GERALD	010	Personal Property	22.97
00019463 00010669	BUSH, RUTHIE BUSSELL, JIMMY	010	Personal Property Personal Property	232.96 26.97
00006467 00006501	BUTLER, FRANCINE BUTLER, LOLA	010	Personal Property Personal Property	213.88 151.79
00016500 00012201	BUTTS, HAILEE BYES, PURLEY	010	Personal Property Personal Property	18.48 137.03
00012201	BYRD, LAUREN KAY BYRD, LLOYD	010	Personal Property	52.48 558.30
00011249	BYRD, RICHARD & BRANDA	121	Personal Property Personal Property	146.49
00001638 00014851	BYRD, WILLIE CHARLES BYRD, WILLIE W	121	Personal Property Personal Property	36.47 74.37
90011698 90011985	C C ELECTRONICS C&D PREMIER FENCE AND	010	Business Personal Business Personal	17.42 127.19
00019927	DECK CABRERA, PEDRO	010	Personal Property	218.39
00020230	CABRERA, RODRIGUEZ YADIRA	010	Personal Property	38.64
00011009 00005160	CADE, MICHAEL CALBERT, JOE	011	Personal Property Personal Property	683.99 515.19
00019713 00001365	CALBERT, KENDALL D CALBERT, PATRICIA	010	Personal Property Personal Property	82.61 309.51
00019122	CALBERT, TYESHA B	010	Personal Property	263.38
00018678 00010737	CALLAWAY, JACOB & AMBER	011	Personal Property Personal Property	307.45 410.49
00017544	CALLEJAS, LUCAS HERNAN- DEZ	120	Personal Property	19.58
00018108 00018284	CALLOWAY, A LAYNE CALLOWAY, ADRIANNA N	010	Personal Property Personal Property	149.63 85.06
00016736 00006281	CALLOWAY, MELANIE CALLOWAY, TIM	010	Personal Property Personal Property	172.38 548.40
00004376 00014422	CALLUM, EARNEST E. CALLUM, JAMES & GERAL-	121	Personal Property Personal Property	692.67 162.86
00014422	DINE CAMACHO, CARLOS	010	Personal Property	398.97
00019831	CAMP, MACEY	011	Personal Property	55.83
00019381 00019742	CAMPBELL, BIANCA D CAMPOS, SWI S	010	Personal Property Personal Property	252.63 33.11
00016985 00012067	CANDIDO, PABLO SALAZAR CANSINO, ASAEL MEJIA	121 011	Personal Property Personal Property	275.83 241.11
00016006 00011700	CARGILE, BLAKE CARL, HAROLD JOSEPH	010	Personal Property Personal Property	586.52 162.24
00018950 00019569	CARLOS, ALEXANDER M CARODINE, ORELANDO	010 140	Personal Property Personal Property	442.94 49.37
00005198	CARPENTER, BILLY CARPENTER, JOANNA	010	Personal Property	11.58
00016830	CARRILLO, ROSA & LAZARO, ERICK F	010	Personal Property Personal Property	237.57
00000054	CARRINGTON, ROSEMARY	011	Personal Property	519.38
00016068 00008295	CARROLL, ALEXIS CARROLL, JAMES LEE &	010	Personal Property Personal Property	475.04 1,480.89
00012322	SHERRIE CARROLL, JONATHAN & ANNSILE	010	Personal Property	26.96
00016092	CARROLL, MELISSA	010	Personal Property	62.93
00015480 00012049	CARROLL, RODNEY CARROLL, RUBY JEAN	120	Personal Property Personal Property	480.45 156.52
00014487 00019947	CARTER, JOHN DAVID CARUTHERS, TYLER J	121 010	Personal Property Personal Property	180.36 1,134.54
00017363 00009798	CASE, BRYAN G & LAUREN CASE, GARY R & LISA D	011	Personal Property Personal Property	1,128.55 720.94
00016004	CASTANEDA, MARTIN CASTANON, ADUELIA D	010	Personal Property Personal Property	118.28
00019821	CASTILLO, MARIA L	010	Personal Property	51.25
00010624 00017132	CASTILLO, NISEFORO CASTILLO, OLIVIA	010	Personal Property Personal Property	329.02 102.29
00016876 00012792	CASTLEBERRY, CLINT CASTLEBERRY, JOHN BART	121 010	Personal Property Personal Property	1,267.12 1,232.78
00009992	& MINDY CASTLEBERRY, JOHN E	121	Personal Property	759.86
00012769 00018505	CASTRO, JOSE LUIS CATER, BRIAN AND KERI	120 011	Personal Property Personal Property	23.27 543.06
00002234	RENEE CAULEY, RANDY	121	Personal Property	255.10
00008552 00016217	CAYTON, TEDDY SR CHAPMAN, JENIFER	121	Personal Property Personal Property	155.44 64.17
00010217	CHAPMAN, ZANE	121	Personal Property	34.61 273.30
00002993	CHARICATA, CESAR CHARLES, EARL LEE	010	Personal Property Personal Property	379.30
00013495	CHARLES, FRANCES (MRS. JAMES E)	010	Personal Property	228.96
00015681	CHARLES, JUSTIN CHARLES, LASHUNDA R	010	Personal Property Personal Property	204.48 182.23
00012029 00018432	CHARLES, MICKI CHARLES, NATASHA L	010	Personal Property Personal Property	34.96 71.85
00013275 00017122	CHARLES, RODRICK CHAVEZ, ARMANDO	010	Personal Property Personal Property	152.70 540.09
00006820	CHERRY, STEVEN P.	010	Personal Property	250.49
00013409 00001726	CHILDS, ADELBERT CHILDS, BOBBIE SUE	121 011	Personal Property Personal Property	98.62 393.68
00004170 00015851	CHILDS, CLAUDIE LEE CHILDS, DALTON	010 121	Personal Property Personal Property	505.97 471.62
00015428	CHILDS, FREDDIE RAY	121	Personal Property	143.97
00011079	CHILDS, KEVIN CHILDS, LAVONSKY D	010	Personal Property Personal Property	250.79 315.66
00012759 00018910	CHILDS, MARK A	010	Personal Property	73.07

		Τ.	ber 22, 202	<u> </u>
Parcel	Owner	Sch. Dist.	Description	Amount
00004217	CHILDS, WILLIE LEE & JOYCE CLARK, BILLY JR	010	Personal Property Personal Property	80.76 254.27
00008752	CLARK, BRIDGETTE CLARK, JASON & KENNEDY	010	Personal Property Personal Property	41.72 445.75
00020155	CLARKE, TAYLOR R	010	Personal Property	34.04
00016239	CLARY, DORCE CLARY, KANEESHA	010	Personal Property Personal Property	24.50 23.57
00016265	CLARY, KEENON CLARY, MARY J	010	Personal Property Personal Property	9.50 187.95
00010655	CLARY, MORANNE CLARY, ROBERT	010 010	Personal Property Personal Property	248.63 32.39
00014433	CLARY, SHULUNDA L. CLARY, SHUNTERRIA	010	Personal Property Personal Property	257.92 354.40
00019876	CLARY, TYVONTE J	010	Personal Property	21.55
00018945	CLAY, ANGELA F CLAY, CORNELL	010	Personal Property Personal Property	48.62 204.67
00015267	CLIFTON, KARLOS B CLIFTON, KEIFORNE R	010	Personal Property Personal Property	263.69 224.78
00018503	COBB, RUBY LEANNA COCHRAN, JOHN THOMAS	140 010	Personal Property Personal Property	16.71 48.93
00012696	CODDINGTON, ROGER	140	Personal Property	64.62
00016441	COLCLOUGH, BRENDA COLEMAN, FREDDIE	010	Personal Property Personal Property	28.63 43.89
00019010	COLEMAN, TAMARA L COLEN, MARTHA A	010	Personal Property Personal Property	201.11 43.20
00002577	COLEN, VIVIAN J COLVIN, MICHAEL B & MER-	010	Personal Property	79.84 189.31
00016523	RITT, BRI CONE, MRS ROY M	010	Personal Property Personal Property	59.25
00000420	CONE, TERESA M & CARR, ROBERT	010	Personal Property	383.91
00017691	CONTRERAS, RAMON	010	Personal Property	154.55
00017483	COOK, KRISTAL LYNN COPE, TIFFANY	011	Personal Property Personal Property	93.29 72.77
00020087	COPE, TIFFANY MICHELLE CORCULES, JOSE	010	Personal Property Personal Property	26.65 307.35
00008674	CORKER, LISA	121	Personal Property	40.16
00012294	CORKER, PAUL A CORNISH, BILLY JOE	011	Personal Property	51.52 31.43
00020064	CORNISH, BRYCE CORNISH, TOMMY R	010	Personal Property Personal Property	10.36 41.78
00018159	CORTES, BRIAN ALBA CORTES, SALVADOR	010	Personal Property Personal Property	151.79 533.89
00013252	CORTES, VIZCAY A, EDGAR	010	Personal Property	6.67
00018528	CORTEZ, JONATHAN A CORZA, WENSES CHAVEZ &	010	Personal Property Personal Property	32.19 194.83
00012497	JULISSA P COTHAM, TAMMIE	121	Personal Property	19.11
00018075	COULTER, AUJANAYE COULTER, LULA	120 121	Personal Property Personal Property	186.60 213.39
00018092	COULTER, REGINA G COURTNEY, RODNEY	121 010	Personal Property Personal Property	71.18
00003351	COX, BELINDA	010	Personal Property	35.87
00019589	CRAIN, ARIEL L CRAIN, MIRANDA	010	Personal Property Personal Property	357.06 279.69
00000788	CRANFORD, EMMA CRAWFORD, ALVIN	121 010	Personal Property Personal Property	40.67 245.44
00016446	CREAMER, ANTHONY	121	Personal Property	68.15
00008753	CROSS, CHARLETTE CROSS, CHRISTOPHER JR	010	Personal Property Personal Property	77.08 83.79
00019377	CROSS, CHRISTY CROSS, JAQUAN	010 140	Personal Property Personal Property	50.64 30.80
00011685	CROSS, LISA CROSS, MELODY	010	Personal Property Personal Property	133.65 276.66
00015101	CROSS, SHEREKA L	010	Personal Property	102.04
00018549	CROWELL, TERRENCE K CRUZ, LUIS H	120 010	Personal Property Personal Property	26.65 224.35
00019629	CURLEY, ALEX CURRY, AMANDA	010	Personal Property Personal Property	389.15 255.71
00010372	CURRY, CHARLES L. CURRY, CODY A & HOLLY	121 119	Personal Property Personal Property	808.01 663.55
00017941	CURRY, DAKOTA	121	Personal Property	824.80
00015220	CURRY, JUSTIN CURRY, LEIGHTON	121	Personal Property Personal Property	682.58 445.59
00017499	CURRY, MICHAEL G CURTIS, CLIFFORD &	011	Personal Property Personal Property	278.62 392.55
00018969	AMANDA CURTIS, DERWIN E	011	Personal Property	36.13
90011671	D&B RIVERA TREE CUTTING SERVICE	010	Business Personal	594.31
00019813	DAHL, HOWARD DAILEY, JAMES L	010	Personal Property Personal Property	599.74 513.04
00014205	DANIELL, CHRIS & SARA	140	Personal Property	443.39
00016932	DANIELS, ERIC DANIELS, GLORIA	010	Personal Property Personal Property	12.27 55.55
00009485	DANIELS, LARON DANIELS, LINDA D.	010 010	Personal Property Personal Property	48.17 65.09
00016353	DANLEY, DANNY & PAIGE DANLEY, HENRY & KATY	010	Personal Property	89.99
00005136	DANLEY, RYAN	011	Personal Property Personal Property	176.89 47.55
00018754	DAVIS, A'LEXUS K DAVIS, ANTHONY	140 010	Personal Property Personal Property	97.25 267.08
00016485	DAVIS, ANTONIO W DAVIS, ARELETHA	011	Personal Property Personal Property	126.99 326.91
00019689	DAVIS, ASHLEY	010	Personal Property	215.73
00020011	DAVIS, CALVIN E DAVIS, CAROLYN DENISE	010 140	Personal Property Personal Property	92.89 745.90
00018464 00019531	DAVIS, CHAKIMTHA DAVIS, DANIELLE	010 010	Personal Property Personal Property	260.93 297.83
00020108	DAVIS, DOROTHY R	010	Personal Property	24.81
00002425	DAVIS, JACQESHA M DAVIS, JEMIE	121	Personal Property Personal Property	394.24
00012298	DAVIS, JEREMY LEE & AMY DAVIS, JOHNNY C.	011 140	Personal Property Personal Property	300.18 70.59
00018690	DAVIS, JOSEPH B DAVIS, KATRINA NICOLE	140	Personal Property Personal Property	445.02 273.85
00013768	DAVIS, KENNETH WAYNE	010	Personal Property	404.81
00008604	DAVIS, KERRY DAVIS, KINTUE	121	Personal Property Personal Property	61.08 82.65
00009042	DAVIS, LATONYA DAVIS, LEO	010 011	Personal Property Personal Property	495.83 228.23
00013468	DAVIS, LOIS (CONE) DAVIS, MARION T	011	Personal Property Personal Property	204.15
00013124	DAVIS, MERCEY J	120	Personal Property	201.62
00007436 00019750	DAVIS, MICHAEL DAVIS, RAKISHIA	121 010	Personal Property Personal Property	45.09 342.41
00009471	DAVIS, RANDALL DAVIS, SABRINA	010	Personal Property Personal Property	16.51 185.91
00009886	DAVIS, SANDRA	011	Personal Property	187.91
00014169	DAVIS, SHARI MARLENE DAVIS, SYLVESTER	010	Personal Property Personal Property	564.69 44.48
00012317	DAVIS, TAKEISHA	010	Personal Property	150.25
00013075	DAVIS, TIM DAVIS, WENDY AMBER	010	Personal Property Personal Property	34.96 394.98
00015186	DAVIS, WHITNEY N DAWKINS, DONNIE	121 011	Personal Property Personal Property	359.25 178.96
00013369	DAWKINS, JEREMY DAWKINS, STEVEN	011	Personal Property Personal Property	212.83 87.13
	DAWN, LILLIAN	010	Personal Property	102.60

Parcel 90004885	Owner DAY & NITE STORE #7	Oto Sch.	Description Business Personal	Amoun 877.1
00019702	DE ANDA, KIARA	010	Personal Property	206.5
00002201	DE ARMOND, ELIZABETH CAROL DE ARMOND, MARK H.	010	Personal Property Personal Property	52.7
00002773	DE ARMOND, SHARON	011	Personal Property	33.6
00017385 00015662	DELEON, ANGEL JR	010	Personal Property Personal Property	127.1 529.3
00018199	DENSMORE, RUSTY AND ERICKA	010	Personal Property	1,338.8
00020312 00014566	DISMUKE, JAHNAJA L DODDS, CHRISTOPHER L	010	Personal Property Personal Property	58.7 442.9
00000634 00017509	DODDS, JONATHAN DOFFITT, JESSICA	010	Personal Property Personal Property	34.6 291.0
00017309	DOGGETT, JASON & HEATH- ER	010	Personal Property	442.6
00006014 00016664	DOGGETT, KEVIN DOGGETT, SHAWN & JESSICA	011 010	Personal Property Personal Property	28.3 114.9
00008535	DOMINECK, RODNEY L	010	Personal Property	286.1
00005484 00019735	DOMINECK, STEVE DOMINGUEZ, DAISY	010	Personal Property Personal Property	161.9 156.4
00017131	DONALDSON, CHRISTIAN DOOLIN, JERRY LEE	121 010	Personal Property Personal Property	65.5 30.3
00018082	DORMAN, HEATH DOSS, ALLISON P	011 121	Personal Property Personal Property	249.3 103.3
00010370	DOSS, ASHLEY B & SCOTT	121	Personal Property	39.2
00009712	DOSS, BRAD OR PATRICIA DOSS, MARK S & REBECCA	121 011	Personal Property Personal Property	399.5 570.1
00011631	DUKES, DEBBIE	011	Personal Property	153.1
00014268	DUNCAN, ALLAN TAYLOR DUNCAN, CHRIS	010	Personal Property Personal Property	953.3 378.6
00020059	DUNN, ASHLEE & LOPEZ, ROGER	011	Personal Property	208.6
00019179	DUNN, ERICA SHERNESE DURAN, WENDY	010 010	Personal Property	627.7
00019779	DURDEN, CHELSEY A	120	Personal Property Personal Property	39.4 341.8
00011830	DURDEN, JANE DYER, PERRY A	120 010	Personal Property Personal Property	227.8 8.8
00018772	EARNEST, EMILY N EARNEST, TAMERA	010 010	Personal Property Personal Property	56.1 61.7
90007069	EASY MONEY TRADING POST	010	Business Personal	100.1
00020026	EDDINGTON, KEENA EDDINGTON, MONICA M	121 010	Personal Property Personal Property	52.1 168.3
00014111	EDERINGTON, ASUNTA EDWARDS, ETTA J	010 010	Personal Property Personal Property	293.2 405.4
90011821	EL RANCHITO MEXICAN GRILL	010	Business Personal	697.9
00015241	ELLIS, CHASE	011	Personal Property	1,609.5
00010228	ELLIS, CHRISTOPHER S. ELLIS, GREGORY	011	Personal Property Personal Property	25.5 186.5
00017158 90011097	ELLISON, TYLER EMERGENCY AMBULANCE	121 010	Personal Property Business Personal	69.7 937.6
00019807	SERVICE, INC EMERSON, KIRSTEN	010	Personal Property	82.0
00016045	ENGLAND, CHRIS & AMANDA ENGLISH, CHRISTA &	121 010	Personal Property Personal Property	598.3 50.0
00011302	CHARLES ERAZO-FERRERA, MILTON	010	Personal Property	115.8
00019476	ESCOBEDO, SABINA MARA- VILLA	010	Personal Property	53.6
00012501	ESTRADA, JUAN CARLOS	010	Personal Property	368.5
00008233	EVANS, JOHNNY RAY & AMY EVERETT, PHILLIP OR	011	Personal Property Personal Property	378.0 1,025.8
00018638	PATRICIA EYMAN, ROBBYE JONES AND	010	Personal Property	469.3
00010651	DUKE RIC FARMER, DAVID	010	Personal Property	414.6
00008468	FARMER, RICKY FARMER, RYAN LEE	010	Personal Property Personal Property	522.2 20.8
00016894 00014404	FELIPE, MARCO FELIPE, MARIA G	120 120	Personal Property Personal Property	49.5 120.6
00019722	FELIPE, ROSA	120	Personal Property	177.8
00010889 00006293	FENISON, OCIEPKA FENISON, TRACY (COOK)	010	Personal Property Personal Property	250.1 555.7
00014786 00004975	FERGUSON, MARK V FERGUSON, RICKY	121 010	Personal Property Personal Property	422.8 57.0
00017210	FERRELL, CHASE FERRELL. LANCE	121 121	Personal Property Personal Property	2,452.7 487.1
00019659	FERRELL, LESLIE & STEVEN	121	Personal Property	869.3
00011496	FERRINGTON, ROY & JOHNNIE	011	Personal Property	59.9
00003040	FISHER, JOHNNY RAY & DEBRA	010	Personal Property	230.8
00019497 00010019	FLETCHER, BOBBY ANN FLETCHER, GARLAND	011	Personal Property Personal Property	68.4
00020149	FLOWERS, BETHANY F FORD, VOL C III	010	Personal Property Personal Property	47.5 42.1
00020126	FORREST, BLAKE	011	Personal Property	184.2
00019490	FORREST, KELLY & CALEB FORREST, STEVEN	010 121	Personal Property Personal Property	221.8 408.7
00019344	FOX, JAMES L FRANKLIN, BENJAMIN D.	011	Personal Property Personal Property	125.7 252.8
00019674	FRANKLIN, CHRISTOPHER FRANKLIN, COLTON	011	Personal Property Personal Property	237.7
00018177	FRANKLIN, COLTON FRANKLIN, ROBERT JR. & LAUREN	121	Personal Property	1,054.6
00019628	FRAZER, AMANDA	011	Personal Property	167.3
00018331	FROST, ASHLEY D FROST, ZACHARY L	010	Personal Property Personal Property	295.0 180.6
00013375	FULLER, MICHAEL FUNDERBURG, HUGH &	010 011	Personal Property Personal Property	1,029.5 157.1
00015832	SHERRY FURLOUGH, ADRIANNA D	010	Personal Property	28.1
00010920	FURLOUGH, KAREN	010	Personal Property	153.1
00018933	GAINES, DEANDRE T GANNAWAY, JOHN	010	Personal Property Personal Property	289.8
00019611	GANNAWAY, KERY'ON GANNAWAY, LACERINE	010 010	Personal Property Personal Property	93.2 34.3
00013001	GANT, GLORIA GARAY, ANTELMA	010 120	Personal Property Personal Property	87.2 916.1
00020034	GARAY, HAZAEL	011	Personal Property	56.1
00010211	GARAY, LEOVARDO GARCIA, ARIANA	011	Personal Property Personal Property	19.4
00017944	GARCIA, LORENA L GARCIA, MANRIQUE	120 010	Personal Property Personal Property	275.3 964.3
00013532	GARCIA, MARIA	121	Personal Property	34.2
00020119	GARCIA, MONICA GISELA GARCIA, REBECCA	010	Personal Property Personal Property	90.6
00019333	GARCIA, YASMIN GARDNER, BRIANNA	011 011	Personal Property Personal Property	201.0 334.8
00013720	GARDNER, MARY D GARNER, ANGELA D	121	Personal Property Personal Property	352.4 211.9
00011433	GARRETT, DOROTHY	010	Personal Property	26.3
00018307	GARRETT, RONALD OR ELIZA- BETH	011	Personal Property	243.0
00006957 00018938	GATES, KEITH GAVIN, MATTHEW M	011 011	Personal Property Personal Property	91.6 42.3
00012682	GILBERT, ANGELA GILBERT, DAMARCUS K	010	Personal Property Personal Property	40.8
00019402	GILBERT, LATONYA	010	Personal Property	527.7
00011400	GILBERT, PARIS	010	Personal Property	141.0

Wednesday, November 22, 2023

The	Eagle	Democrat

Page	10B	ı	Г	T
Parcel 00019703	Owner GILL, KEYANNA	Sch. Dist.	Description Personal Property	Amount
00015622	GILL, TROY LEE	010	Personal Property	81.38
00004772	GLENN, DOMMETRICE	010	Personal Property Personal Property	32.50 37.43
00015118 00018613	GLENN, SARAH L GLOSSON, TERRELL AND MERCEDES	010	Personal Property Personal Property	46.21 1,086.44
00017333 00019607 00010197	GOSUP, WILLIAM ***DAV*** GOAD, MAY GOFFIN, LASONYA	011 011 010	Personal Property Personal Property Personal Property	117.37 368.43 483.53
00019245	GOLDEN, LONDEN D GOLDSMITH, BRANDON	010	Personal Property Personal Property	73.94 151.43
00011551	GOMEZ, EUSTAQUIO	010	Personal Property	868.45
00015149	GOMEZ, GERADO JORGE GOMEZ, ISMAEL	010	Personal Property Personal Property	253.55 749.46
00019561	GOMEZ, JULIA GOMEZ, TELESFORO & LUZ	010	Personal Property Personal Property	78.38 95.58
00019904	GONZAELZ, PRESCIFIANO CARDON GONZALEZ, CRISTIAN	010	Personal Property Personal Property	9.50
00005457	CARDON GONZALEZ, DELFINO GOMEZ	010	Personal Property	420.50
00014610 00011703	GONZALEZ, FRANCISCO GONZALEZ, LEOPOLDO	010 011	Personal Property Personal Property	161.93 12.67
00019680 00018060	GONZALEZ, LUIS GONZALEZ, MARIA, A	120 010	Personal Property Personal Property	687.97 118.59
00017314	GONZALEZ, UBALDO GOODMAN, JAMES	010 010	Personal Property Personal Property	161.32 9.50
00020144	GOODSON, MIKELA GOODWIN, KURT J	129	Personal Property Personal Property	16.59
00003628	GORMAN, SHIRLEY GORMAN, SHONDA	010	Personal Property Personal Property	68.77
00006332	GORMAN, STEVE & CARRIE RENEE	140	Personal Property	249.70
00017763	GOXON, ANTONIO G GRAHAM, SAMUEL WADE JR	010	Personal Property Personal Property	106.42 107.76
00010303	GRANT, KANIYIA D GRAYSON, ROSA Z	010	Personal Property Personal Property	200.67
00008836	GREEN, BRYANT	010	Personal Property	334.10
00006485	GREEN, CHARLES E. GREEN, DESMOND	010	Personal Property Personal Property	149.38
00019385 00015095	GREEN, DIMITRIC L GREEN, LARENDA	010 011	Personal Property Personal Property	295.19 117.14
00013518 00015790	GREEN, MARACUS GREEN, MARICIA MICHAELE	010 010	Personal Property Personal Property	17.13 210.27
00013170 00007004	GREEN, PERRY L GREEN, SANDRA KAYE	011 121	Personal Property Personal Property	39.19 463.11
00017918 00004665	GREENWOOD, AMANDA GREENWOOD, BETTY	010 010	Personal Property Personal Property	28.81
00013585	GREENWOOD, EBONY D	010	Personal Property	199.14
00012796	GREENWOOD, JASON GREENWOOD, WILLIAM S.	010	Personal Property Personal Property	133.04 53.71
00013554 00014918	GRICE, FRANCES J GRICE, JAMES E & ANNA	121 121	Personal Property Personal Property	276.66 714.51
00018964 00019565	GRICE, STEVEN & DENISE GRICE, TIMOTHY	140 010	Personal Property Personal Property	200.23 314.73
00016546 00003660	GRIDER, JUSTIN D GRIDER, MICHAEL S.	011 121	Personal Property Personal Property	807.33 280.86
00018666 00019797	GRUBBS, MARCUS D GUERRERO, MIRIAM L	120 010	Personal Property Personal Property	65.40 130.09
00012464 90003201	GUTIERREZ, VENTURA HALEY, CLAYCOMB	011	Personal Property Business Personal	14.57 166.92
00010127	HALL, GARY HALL, MARK	010	Personal Property Personal Property	114.28
00019721	HALLEY, CHRISTOPHER	010	Personal Property	46.95
00019640	HALTIWANGER, MARSHAYLA HAMAKER, GARY DUANE	121	Personal Property Personal Property	223.12 43.51
00007259	HAMAKER, THURMAN ODIS JR	121	Personal Property	24.15
00010543	HAMILTON, JAMES M. HAMILTON, JERRY W	010	Personal Property Personal Property	153.63 36.80
00020196 00010786	HAMMOCK, ALICIA K HAMMOCK, DENISA	011	Personal Property Personal Property	44.74 314.73
00011064 00016421	HAMMOCK, TIMMY HAMPTON, ALEX L	010 010	Personal Property Personal Property	990.82 169.62
00010854 00003547	HAMPTON, ANGELA HAMPTON, ANTHONY	010 121	Personal Property Personal Property	114.22 116.81
00014221 00005580	HAMPTON, AVON HAMPTON, BRIAN	010 010	Personal Property Personal Property	142.87 395.59
00016367 00018459	HAMPTON, CAMBRI HAMPTON, DESTINY S	010 120	Personal Property Personal Property	134.56 80.03
00003663	HAMPTON, EDDIE & FRANCES HAMPTON, ESTERLEAN	010	Personal Property Personal Property	411.27 249.56
00018857	HAMPTON, JAMAR G	010	Personal Property	249.25
00019730	HAMPTON, JAMES KEVIN HAMPTON, JERRY	010	Personal Property Personal Property	176.69 202.82
00010414 00015134	HAMPTON, JESSIE & CARLA HAMPTON, KENNETH KEN-	010	Personal Property Personal Property	65.09 291.07
00013090	HAMPTON, KETRA S	010	Personal Property	235.96
00015714 00011768	HAMPTON, KIMBERLY HAMPTON, KOMONTE R	011	Personal Property Personal Property	139.48 977.90
00014502 00010790	HAMPTON, LATESHIA HAMPTON, LEFUNGA K.	010 121	Personal Property Personal Property	133.04 406.00
00005237 00015168	HAMPTON, LINDA ANN HAMPTON, MARIETTA	010 010	Personal Property Personal Property	93.92 268.62
00013937	HAMPTON, MYRNESHIA CONE	010	Personal Property	478.91
00012126 00012328	HAMPTON, NANCY S HAMPTON, NATASHA	010 010	Personal Property Personal Property	174.54 199.09
00014503 00018451	HAMPTON, NEKEBRA HAMPTON, OTIS	010 010	Personal Property Personal Property	172.69 26.28
00003947	HAMPTON, RAYMOND HAMPTON, ROBERT JR	010	Personal Property Personal Property	83.42 132.73
00013072 00009306 00018263	HAMPTON, RODRICK HAMPTON, SABRINA D	120	Personal Property Personal Property	430.33
00016263	HAMPTON, STANLEY S	121	Personal Property	642.61 196.05
00017188	HAMPTON, TENNESHA M HAMPTON, TYRONE	121	Personal Property Personal Property	62.66
00005192	HAMPTON, VIRGINIA HANCOCK, COLTEN	010	Personal Property Personal Property	16.82 386.40
00013054	HANCOCK, JOHN D & NICHOLE	011	Personal Property	739.70
00019327	HAND, MIKE HANNUM, JACOB	011	Personal Property Personal Property	326.54
00011412 00018912	HARDEN, EARNESTINE HARDING, A'LEXUS A	010 010	Personal Property Personal Property	85.15 397.63
00017885 00013850	HARDING, ANTONIO HARDING, ANTWAIN	010 010	Personal Property Personal Property	341.18 271.07
00018332 00003455	HARDING, BILLY TRAVON HARDING, JERRY	010 010	Personal Property Personal Property	47.26 72.29
00016939	HARDING, LACEY HARDING, MELVIN C	010	Personal Property Personal Property	359.32 139.80
00005207 00005410 00012787	HARDING, MICHAEL S HARDING, OBIE JEAN	010	Personal Property Personal Property	441.71 146.02
00018366	HARGIS, KYLE	011	Personal Property	288.14
00012125	HARGRAVES, CHRIS HARGRAVES, DONALD	121	Personal Property Personal Property	940.98 558.30
00015023 00019163	HARGRAVES, NAKENA HARPER, GENEVA	011 010	Personal Property Personal Property	476.54 170.24
	HARPER, KAMI & JAMES	010	Personal Property	400.34

Wednesday, November 22, 2023								
Parcel	Owner	Sch. Dist.	Description	Amount				
00014518	HARRIS, APRIL HARRIS. BROOKE R	011	Personal Property	578.16 167.46				
00018127	HARRIS, CAYLX	010	Personal Property Personal Property	47.93				
00018347	HARRIS, ETHAN R HARRIS, JEREMIAH M	010	Personal Property Personal Property	391.60 26.35				
00019257	HARRIS, JOHNNY R & BREN- DA LUSTER	010	Personal Property	58.94				
00018966 00018299	HARRIS, JOSEPH K HARRIS, KATHERINE A	010	Personal Property Personal Property	93.57 176.69				
00018823 00013204	HARRIS, MARCUS HARRIS, MISTY	010	Personal Property Personal Property	82.92 225.89				
00012142 00010203	HARRIS, SANDRA DENISE HARRIS, SANDRA R.	010	Personal Property Personal Property	174.54 212.36				
00011238	HARRIS, SHARON HARRIS, TYRE	010 010	Personal Property Personal Property	171.77 226.49				
00020176	HARRISON, JAMES HARTMAN, CHARLES JR. &	010	Personal Property	82.30				
00008800	CHRISTINE HARTON, JEREMY A	010	Personal Property Personal Property	240.02 343.56				
00008097	HARTON, JEREMY SCOTT	011	Personal Property	431.19				
00017681	HARVEY, BRANDI HASKELL, EREARETTA D	010	Personal Property Personal Property	95.96 87.84				
00020015	HATTER, PATRICK HAWKINS, ANITA	010	Personal Property Personal Property	649.28 42.16				
00015345	HAWKINS, CHRIS LAMAR HAYES, BONNIE	010 011	Personal Property Personal Property	36.43 164.96				
00005243	HAYES, LARRY C	010	Personal Property	18.04				
00017668 00015473	HAYES, MARTIN HAYGOOD, MARIA	010	Personal Property Personal Property	72.16 95.83				
00019454	HAYS, JAMES MICHAEL HAYS, JIMMY T.	121 010	Personal Property Personal Property	45.42 218.20				
00016954	HAYS, TYLER HEARD. KIMBERLY L	010	Personal Property Personal Property	53.10 107.90				
90014551	HEARTH & MEADOWS REALTY	010	Business Personal	11.96				
00015935	HEGLER, CAMEIL	010	Personal Property	75.85				
00005808	HEGLER, GARY OR ELIZA- BETH	010	Personal Property	424.80				
00010084	HELMS, CHRISTOPHER OR ANGIE	121	Personal Property	124.37				
00004349 00005265	HEMPHILL, CLYDE HEMPHILL, MAC ARTHUR	121 010	Personal Property Personal Property	329.91 265.54				
00015914	HENDERSON, SHAUN OR SHANA	010	Personal Property	1,426.16				
00018143	HENDRIX, ANDREW HENLEY, AMANDA	010 010	Personal Property Personal Property	18.35 61.46				
00016909	HENLEY, BRIAN OR KAREN HENRY, HOWARD	011	Personal Property	271.06				
00006515	HENRY, JOHN R & BARBARA N	010	Personal Property Personal Property	40.18 666.07				
00019710	HENRY, PEACHES HERMAN, CHAD	011 121	Personal Property Personal Property	24.98 1,155.98				
00019437	HERNANDEZ, AARON HERNANDEZ, AMILCAR	121 010	Personal Property Personal Property	68.94 191.14				
00018373	MORALES HERNANDEZ, GUSTAVO	010	Personal Property	68.23				
00009455	HERNANDEZ, JOSE & JACO- BO, DIANA	010	Personal Property	412.19				
00017685	HERNANDEZ, JOSE EDU- ARDO	010	Personal Property	24.19				
00017202	HERNANDEZ, JOSE MUNOZ	120	Personal Property	13.49				
00018169	HERNANDEZ, TAYLOR NATIONS	120	Personal Property	352.86				
00018010	HERRING, DANA M	010	Personal Property Personal Property	146.25 80.15				
00005809	HERRING, PAULA K HERRING, TED DOUGLAS	011	Personal Property Personal Property	36.47 444.63				
00018597	HERRON, ALYSSA N HERRON, DENNIS R	010 010	Personal Property Personal Property	434.64 429.42				
00018000	HICKS, JEFFERY A	121	Personal Property	65.02				
00012065	HICKS, JESSIE & WILLIAM M HILL, DONNA C	120 011	Personal Property Personal Property	39.15 118.21				
00005780	HILL, EDGAR & DIANA HILL, JOSHUA AND AMANDA	011	Personal Property Personal Property	127.72 281.98				
00007141	HILTON, DEBBIE HINES, CHASITY	010 120	Personal Property Personal Property	146.25 35.76				
00015597	HINES, EDDIE RAY & DEBRA	010	Personal Property	253.65				
00005969 00008957	HINES, EDWARD EARL HINES, FREDRICK B	010	Personal Property Personal Property	146.25 160.22				
00001425	HINES, GEORGIA HINES, KIMBERLY D	121 010	Personal Property Personal Property	190.44 27.28				
00013573	HINES, PAT L HINES, SCOTTY	121 010	Personal Property Personal Property	53.36 153.45				
00010835	HINES, STEVEN OR EMILY S	010	Personal Property	165.62				
00016009 00006585	HINES, TIFFANY & DEXTER HINES, WILLIAM L & KYWAN-	010	Personal Property Personal Property	117.35 872.40				
00019619	DA HOLLAND, JUSTIN	121	Personal Property	231.31				
00019815	HOLLAND, LAUREN HOLLINGSWORTH, JASON L	121 121	Personal Property Personal Property	323.70 712.26				
00014068	HOLLINGSWORTH, LACEY & TESS	011	Personal Property	376.61				
00018040	HOLLINS, JAMES	010	Personal Property	9.50				
00018929	HOLT, MSWHITNEY HOOD, JESSE	010	Personal Property Personal Property	36.80 287.86				
00017831	HOOKS, JOHN ALEN HOOKS, W T JR & RUSSELL	011	Personal Property Personal Property	74.31				
90007143 00013082	HOOPER'S BODY SHOP HOOPER, CAROL	010 010	Business Personal Personal Property	222.74 351.32				
00011751	HOOPER, CHANEL HOOPER, CURTIS	010	Personal Property Personal Property	173.92 249.87				
00015143	HOOPER, JAMES R JR	010	Personal Property	181.19				
00004782	HOOPER, JAMES R. HOOPER, MAURETANIA	010 010	Personal Property Personal Property	297.21 134.52				
00015221	HOOPER, THOMAS F HOSKINS, RONALD L. JR.	010 011	Personal Property Personal Property	420.64 257.62				
00020045	HOWARD, OTIS JR	010	Personal Property	236.95				
00019732	HOWARD, WHITNEY HOYLE, PAULINE	011	Personal Property Personal Property	352.53 40.18				
00014360	HUDSON, BOBBIE HUDSON, RILEY	010 010	Personal Property Personal Property	163.16 332.56				
00013821	HUERTA, ANDY K HUGHES, RUTH ANN	010 010	Personal Property Personal Property	27.58 128.11				
00012376	HUITT, BLAKE	121	Personal Property	525.48				
00010953	HUITT, JOHN MARK HUNTER, ROSS & COURT-	010	Personal Property Personal Property	7.04 544.09				
00000780	INGRAM, ALICE	010	Personal Property	148.71				
00005182 00018599	INGRAM, EARNESTINE INGRAM, TERRANCE	010 010	Personal Property Personal Property	149.33 156.83				
00014497	ISBELL, RUSSELL IVEY, JEFFERY & DESHAY	120	Personal Property Personal Property	135.49 128.42				
00010433	JACKSON, BLANCHE	010	Personal Property	142.94				
00017567	JACKSON, CHRISTINE JACKSON, GARRICK L	010 010	Personal Property Personal Property	81.69 132.73				
00019018	JACKSON, GENNESHA JACKSON, JAMIE	010	Personal Property Personal Property	210.58 106.42				
00007094	JACKSON, JANE L.	010	Personal Property	61.46				
00018862	JACKSON, JOHN A JACKSON, KAYLA	121 120	Personal Property Personal Property	48.79 135.49				
00017882 00009032	JACKSON, KOKOMUNEECHA JACKSON, LAUREEN	010 010	Personal Property Personal Property	93.37 97.36				
	JACKSON, LOUISE CHILDS	011	Personal Property	109.14				

	<u> </u>	1110	Lagie Dei	Ilociat
Parcel	Owner	Sch. Dist.	Description	Amount
00009315	JACKSON, SONJA (HINES)	010	Personal Property	394.93
00006841 00011179	JACKSON, TERRANCE JACKSON, TERRENCE	010	Personal Property Personal Property	49.71 220.34
00011463	JACOBS, JESSE JR	010	Personal Property	592.05
00020014 00017676	JACOBS, NICHOLAS	010 010	Personal Property Personal Property	44.79 144.10
00017676	JAIMES, BENITO AVELLANO JAMES, EMILY E	010	Personal Property Personal Property	752.48
00014215 00011187	JAMISON, MARKEIA A JARVIS. DANIEL & JENNIFER	010 011	Personal Property Personal Property	16.20 675.31
00011107	JARVIS, JUSTIN CHASE	121	Personal Property	252.64
00018940 00020047	JEFFERSON, BEVERLY A JENKINS, JERRIE OR KIM	010	Personal Property Personal Property	130.26 38.14
00012610	JENKINS, LANELL R.	010	Personal Property	50.33
00018462 00012580	JENKINS, ROSEANNA JENNINGS, ADAM	011	Personal Property Personal Property	103.65 383.60
00009890	JESTER, JEFF	011	Personal Property	355.32
00019571 00018063	JIMENEZ, ABRIL JIMERSON, NELSHAY AND	010	Personal Property Personal Property	71.54 335.64
00017648	JOHNS, BRUCE & TONI	010	Personal Property	21.43
00016395	JOHNSON, AMY L	011	Personal Property	179.80
00018313 00018498	JOHNSON, ANANOMI JOHNSON, BRANDON A	010	Personal Property Personal Property	122.88 67.54
00017259 00017698	JOHNSON, BRITNEY JOHNSON, CINDY	121 121	Personal Property Personal Property	421.95 175.32
00017098	JOHNSON, JAMES A & TANYA	011	Personal Property	60.53
00004758 00019270	JOHNSON, JAMES R JOHNSON, JAMIE B	121 121	Personal Property Personal Property	304.93 267.42
00014183	JOHNSON, JASON M	121	Personal Property	454.99
00019231	JOHNSON, LOREN M JOHNSON, MARQUES	010	Personal Property Personal Property	65.83 250.17
00019126	JOHNSON, MARRIOTT M	010	Personal Property	189.97
00019022 00015356	JOHNSON, MARVIN G JOHNSON, MARY ANN	010	Personal Property Personal Property	120.01 89.07
00019734	JOHNSON, NICHOLAS	010	Personal Property	20.20
00011260 00017647	JOHNSON, PATTY ELAINE JOHNSON, TERRY	011	Personal Property Personal Property	62.94 23.88
00013057	JOHNSON, VALERIE (GAN- NAWAY)	010	Personal Property	115.20
00008854	JONES, ANDREW TERRELL	010	Personal Property	75.54 225.98
00017493 00015923	JONES, BASMINE JONES, BRYANT	010	Personal Property Personal Property	225.98 62.93
00008958 00013908	JONES, CALVIN & EUPHEMIA JONES, CASEY	010 010	Personal Property Personal Property	181.00 101.06
00012633	JONES, CHARLES LAWAYNE	010	Personal Property	31.88
00010660 00009333	JONES, CURTIS JONES, DENNIS C	010 120	Personal Property Personal Property	67.85 81.07
00014639	JONES, DESIREE	010	Personal Property	69.70
00017826 00018570	JONES, JESSICA E JONES, JESSICA N	120	Personal Property Personal Property	652.62 178.22
00018952	JONES, JUSTIN D	010	Personal Property	7.90
00007591 00007315	JONES, KATHERINE JONES, KEITH	121 010	Personal Property Personal Property	244.46 495.52
00019415 00017448	JONES, KIRBY A JONES, MORONTAE MARKELL	121 010	Personal Property Personal Property	61.38 20.20
00017440	JONES, OLIVIA	010	Personal Property	9.50
00005409 00019000	JONES, RICKY JONES, ROBERT L & LE-	010	Personal Property Personal Property	356.75 704.71
00015089	ATRICE JONES, SHOLONDAS	010	Personal Property	159.78
00013069	JONES, SHOUNDAR	121	Personal Property	85.74
00019822 00012050	JONES, STEFAN JONES, TEMICA	140 011	Personal Property Personal Property	69.32 116.81
00018822	JONES, WANNETTA BENTON	010	Personal Property	48.24
00018565 00017798	JONIO, JUSTUS JONIO, LANCE	011 140	Personal Property Personal Property	158.52 184.85
00009040	JONIO, THOMAS S.	011	Personal Property	2,243.87
00016388	JUAREZ, ANA & PEDRO BEDOLLA	010	Personal Property	661.85
00017168 00018982	JUAREZ, JOSE LUIS RAFAEL JUTRAS, EDGAR AND LISSA	010 121	Personal Property Personal Property	32.02 139.48
00015906	JUTRAS, NICOLE	121	Personal Property	145.14
00019292 00019509	KAMAU, CHRIATINA M KELLEY, AKIA	010	Personal Property Personal Property	116.56 453.10
00007619 00014279	KELLEY, CHARLES (JR) KELLEY, JESSE & SANDY	010 010	Personal Property Personal Property	459.55 106.90
00014279	KELLEY, MONTRELL	010	Personal Property	46.58
00007775 00014479	KELLY, NANCY KENDRIX, TONYA	010 120	Personal Property Personal Property	190.83 334.10
00017277	KENDRIX, TYSON	121	Personal Property	214.79
90011851 00017825	KING KLIPPERS KING. DAKOTA & KELSI	010	Business Personal Personal Property	18.12 318.65
00012866	KING, MELISSAA	010	Personal Property	122.27
00020046 00012153	KINNARD, J'MALACHI KLINES, MISTY	010	Personal Property Personal Property	171.67 100.75
00017949	KOLEN, KAILA KORBAN, REAGAN	010	Personal Property	71.85
00019959 00019951	KOWALIK, JENIFER RENE	010	Personal Property Personal Property	379.36 797.07
00014135	DONNELL LAMBERT, JESSICA	010	Personal Property	145.33
00000504	LAND, JAMES DARELL & SARAH	121	Personal Property	243.07
00014301	LANGFORD, DANA	010	Personal Property	355.62
00008801 00018257	LARKIN, CHERYL LASSITER, JEREMY SHANE	010	Personal Property Personal Property	262.35 121.04
00018680 00014720	LATHAN, MELVIN T	010	Personal Property	95.83 121.96
00014720	LATHAN, TANGLA TEIFORNE LAWS, HOMER (BUBBA)	010	Personal Property Personal Property	121.96 164.40
00016750 00012463	LAWS, PAMELA LAWSON, CARLA	010 010	Personal Property Personal Property	628.02 274.53
00012463	LAWSON, CHARLES &	010	Personal Property	398.37
00017025	CONNIE LAWSON, DEMIETRA	010	Personal Property	100.44
00017024 00019481	LEAVERSON, AIRIECE LEE, CALVIN	010 010	Personal Property Personal Property	158.54 62.46
00001021	LEPHIEW, CALVIN	121	Personal Property	396.20
00008171 00004628	LEPHIEW, KENNETH RAY LESLIE, DAVID	011 010	Personal Property Personal Property	17.03 296.59
00001939	LEWIS, EDDIE RANDALL & PAULA	010	Personal Property	43.89
00016407	LEWIS, JENNIFER G	011	Personal Property	70.90
00019445 00019272	LEWIS, KIM LEWIS, LATORIA	010 010	Personal Property Personal Property	156.09 14.97
00017335	LEWIS, ULANDA	010	Personal Property	122.27
00019694 00019829	LICCIARDI, LISA LIGHT, CRYSTAL	010 010	Personal Property Personal Property	66.01 213.88
00007319	LIGHT, DENNIS & PEGGY	010	Personal Property	276.92
00016321 00016089	LIGHT, JONATHAN LILE, VANESSA	010 010	Personal Property Personal Property	156.09 395.59
00015615	LOOMIS, KENNY & SHEILA	011	Personal Property	104.83
00009399 00011344	LOOMIS, KEVIN LOPEZ, ANGELA NEELY	011	Personal Property Personal Property	215.63 368.53
00018574 00018878	LOPEZ, MARCOS LOPEZ, RIVELINO	120 010	Personal Property Personal Property	155.78 136.10
00015730	LOWE, VANESSA & FARMER	010	Personal Property	37.10
00019725	LOWERY, ANTHONY	010	Personal Property	29.31
90010841 00019164	LOWRY, CLAY FORESTRY LUCKEY, CLARENCE	121 010	Business Personal Personal Property	12,088.03 297.21
00019562	LUSTER, BRENDA	010	Personal Property	114.22
00017436	MADRAY, JAMES L	011	Personal Property	205.56

Parcel	Owner	Sch. Dist.	Description	Amount
00018644	MADRAY, JAMES M	011	Personal Property	1,055.48
00018021 00011762	MANES, SUZETTE MANN, DESTINEY & JUSTIN	010	Personal Property Personal Property	29.98 397.04
00020072	MANN, LOGAN & MEGAN (CARNEY)	011	Personal Property	172.51
90011022 00019741	MANN, MARK & DOTTIE MANN, STACEY	010	Business Personal Personal Property	528.10 16.42
00013793	MANN, TIMMY D	010	Personal Property	382.37
00016827 00016600	MARSHALL, ANTHONY MARSHALL, APRIL N	010	Personal Property Personal Property	149.63 50.46
00011621 00019480	MARSHALL, BRYAN MARSHALL, CANDI D	010	Personal Property Personal Property	60.47 172.38
00017250 00019265	MARSHALL, CHASITY MARSHALL, DAQUAN M	010	Personal Property Personal Property	280.00 84.77
00016522	MARSHALL, FREDERIKA	010	Personal Property	217.89
00019572 00012287	MARSHALL, HUBERT JR MARSHALL, JANET	121	Personal Property Personal Property	49.09 175.59
00010292 00015431	MARSHALL, KEVIA C. MARSHALL, MARGARET A	010	Personal Property Personal Property	100.69 297.83
00016746	MARSHALL, MIEISHA	010	Personal Property	656.62
00019078	MARSHALL, PATRICK L. MARSHALL, SAMANTHA	010	Personal Property Personal Property	671.07 282.14
00010304	MARSHALL, SAMMY & THERETHA	010	Personal Property	467.53
00019079 00015651	MARSHALL, TALITHA J MARSHALL, TOLLESHA	010	Personal Property Personal Property	167.77 297.21
00014864 00019309	MARSHALL, VANNA MARTIN, DORIS M	010	Personal Property Personal Property	119.27 391.16
00008473	MARTIN, ETHEL JONES	010	Personal Property	102.41
00007238 00016999	MARTIN, GREG R. MARTIN, HEATHER	010	Personal Property Personal Property	489.68 709.18
00017909 00016797	MARTIN, JALISA MARTIN, JERRY D	010	Personal Property Personal Property	50.63 56.06
00018869	MARTIN, ROMONDA D	120	Personal Property	116.73
00002585 00018314	MARTIN, WILLIE J MARTIN, YULANDA L	120	Personal Property Personal Property	134.26 8.89
00019089	MARTINEZ, CARMELO CASTELAN	010	Personal Property	86.91
00018976	MARTINEZ, DAVID DE JESUS & MELIN	010	Personal Property	339.22
00018944 00019767	MARTINEZ, PATRICIA MARZAHL, ERNEST	121 121	Personal Property Personal Property	129.46 627.82
00018834	MASON, LINDA S MASON, TRAVIS	010	Personal Property Personal Property	48.17
00018732	MASON, VICTORIA M	010	Personal Property	75.97
00014646	MATAMOROS, CERAFIN MARTINEZ	120	Personal Property	286.02
00018295 00014239	MATTHEWS, JASON T MAY, RYAN	010	Personal Property Personal Property	304.59 181.61
00014681 00011852	MAY, SHAUN A MCCARTNEY, KELLEY	010	Personal Property Personal Property	736.19 112.33
00015272	MCCLAIN, JYRONURUS L	010	Personal Property	67.23
00012438 00016269	MCCOLLISTER, ADAM A MCCOY, CONSTANCE	010	Personal Property Personal Property	258.16 342.85
00017086 00020114	MCCOY, GEORGE MCCOY, KYRIN	010	Personal Property Personal Property	13.43 44.79
00012599 00020117	MCCOY, RAMONA L MCCOY, SAFONIA	010	Personal Property Personal Property	257.24 29.12
00015177	MCCOY, SHETRINA	010	Personal Property	137.59
00016080 00013465	MCCUTCHEN, ALICE MCDOUGALD, JOEY	121	Personal Property Personal Property	125.96 410.48
00019869 00012032	MCDOUGALD, LORI MCDOUGALD, MARY ANN	120 121	Personal Property Personal Property	276.56 258.45
00015878	MCDOUGALD, RICHARD J MCDOUGALD, WILLIAM A	121	Personal Property	1,050.16
00018536 00018488	MCEOWEN, PAMELAS	011	Personal Property Personal Property	699.67 428.72
00019654	MCFALLS, SANDRA G REVO- CABLE TRUS	011	Personal Property	287.30
00019347 00019140	MCGAHA, DONNA E MCGLAUGHLIN, BOBBY H	010	Personal Property Personal Property	16.45 125.65
00017971 00016340	MCGRAW, SIDNEY & SARAH MCINTYRE, JOE	010	Personal Property Personal Property	211.43 47.57
00013975	MCINTYRE, STACY R	010	Personal Property	90.30
00018221 00019398	MCKIEVER, RANDI MCKINLEY, EMMITT	010	Personal Property Personal Property	374.64 44.79
00018437	MCKINLEY, STEVEN CHAD AND SHANA	121	Personal Property	1,324.96
00004278 00013616	MCKINNEY, BRYCE MCKINNEY, JUSTIN M	010	Personal Property Personal Property	397.75 1,254.80
00019771 00002939	MCKINSTRY, ARIONNA MCMILLAN. EDWARD	121	Personal Property Personal Property	31.43 96.10
00016688	MCMILLAN, MICHAEL AND ASHLEY	011	Personal Property	401.68
00016803	MCMURRY, DAKOTA	011	Personal Property	187.08
00011674	MCMURRY, SAMUEL L & JOHNNA	011	Personal Property	514.61
00017401	MCRAE, ALBERT	010	Personal Property Personal Property	276.66 246.49
00007294 00011162	MEADOWS, APRIL R. MEADOWS, LATONYA	140 010	Personal Property Personal Property	25.33 136.41
00011650	MEEKS, ANGELA MEEKS, BRYAN	121	Personal Property Personal Property	375.49 113.84
00019205	MEJIA, ANTONIO	011	Personal Property	95.25
00018390 00020112	MENDEZ, JOSE MENDEZ, OLIVIA M	010	Personal Property Personal Property	524.11 266.77
00016315 00019367	MENDEZ, VICTOR MEZA, ARMANI G	010	Personal Property Personal Property	417.73 660.75
00017418	MIDDLETON, APRIL	010	Personal Property	281.23
00011754	MILLER, FLOYD MILLER, JACKIE MOORE	010	Personal Property Personal Property	101.40 250.85
00019575 00009907	MILLER, JAKRYA MILLER, JAMES EARL	010	Personal Property Personal Property	222.74 370.69
00016054 00019096	MILLER, JAMES T & TERRY MILLER, KEENAN AND	010	Personal Property Personal Property	162.55 776.83
00019096	RACHEL MILLER, MARCIA A	120	Personal Property Personal Property	17.42
00019588	MILLER, MARCUS	010	Personal Property	271.69
00019873 00018402	MILLER, ODIS D. MILLER, SHELLY L	120	Personal Property Personal Property	238.98 53.10
00012855 00017658	MILLER, TONY B MILLER, TRAMOND	010 120	Personal Property Personal Property	237.88 40.50
00019069	MILLS, BRIAN P. MILLS, LOVELL	010	Personal Property Personal Property	52.31
00015147	MITCHELL, CHANTEL	010	Personal Property	866.91
00016057 00008890	MITCHELL, DESZARAI MOMON, MOROLINE	010	Personal Property Personal Property	565.61 133.46
00015461 00018411	MONDRAGON, LEANDRA MONDRAGON, MARICELA	120	Personal Property Personal Property	115.51 183.89
00017637	MONTGOMERY, DAVARIUS	010	Personal Property	114.59
00019563 00019460	MONTGOMERY, SHAKENDRA MONTOYA, PABLO A	010	Personal Property Personal Property	197.74 299.37
00012719 00013303	MOORE, LISA D MOORE, TERRANCE L	010	Personal Property Personal Property	283.06 199.70
00012403	MOORMAN, TARA L	010	Personal Property	245.55
00017991 00016719	MORALES, ALBERTO MORALES, HERIBERTO	120	Personal Property Personal Property	52.97 351.32
00008207 00018799	MORALES, JOSE ALBERTO MORALES, LILIA G	121 010	Personal Property Personal Property	197.44 748.24
00016935	MORALES, MARIA, DELINEA	121	Personal Property	59.70
00019937	MORALES, ROSSI	010	Personal Property Personal Property	68.46 142.56

W	ednesday, Nov	em	ber 22, 202	23		
Parcel	Owner	Sch. Dist.	Description	Amount	Parcel	Owner
00014367 00019547	MORGAN, HITASHA T MORGAN, ROBERT	010 010	Personal Property Personal Property	191.44 19.89	00019473 00015063	PIPER, KAMI PIPER, LAKENDAL
00014371	MORMAN, JAMES HENDRIX	010	Personal Property	45.41	00015159	PLUMB, WILLIAM S
00007885	MORRIS CHEATHON, KATH- RYN ANN	010	Personal Property	322.73	00008089	PONCE, ADRIAN PONDER, CAROLYN Y
00016766 00019400	MORRIS, ALEIAH MORRIS, ARIYANA	010	Personal Property Personal Property	409.81 142.56	00013757 00016019	POOLE, BEN & JOANNA POOLE, ERIC
00019337 00019417	MORRIS, MARTOS MORRIS, TATYAINA L	011 011	Personal Property Personal Property	26.94 588.59	00015376 00008129	POOLE, NICHOLAS POOLE, TAMMY
00016287 00012062	MORRIS, THOMAS W, SR MOSELEY, DETRIC	011 010	Personal Property Personal Property	1,789.79 176.39	00020154 00016975	POOLE, TYLER POPE, SAMUEL
00008813 00011328	MOSELEY, ROSIE MYERS, STACY D.	010 011	Personal Property Personal Property	243.10 98.99	00020171	PORTER, MICHELIN S POWELL, LATOYA
00017964 90011603	NAKAMURA, MICHELLE NAPIER, LYNN TRUCKING	121 010	Personal Property Business Personal	181.48 191.75	00016011	POWELL, MARY ANN
00018611	NARON, EDWARD & SHEILA K NEAL, ELSIA	010	Personal Property Personal Property	213.28	00014631 00019860	POWELL, MEGAN POWERS, KRISTINA
00008019	NEAL, JOYCE	010	Personal Property	83.23	90011982	PRATHER, GENEVA PRECISION MOBILEHON
00015611	NEAL, NEON & COLETTE NEAL, TAMI C & RICKY	120	Personal Property Personal Property	67.54 464.51	00015734	PRESTON, CHERICE
00011495 00020158	NEAL, TERESA NEALON, NAKASHA N	120 010	Personal Property Personal Property	331.95 216.35	00019777	PRICE, CRYSTAL PRINE, RYAN A
00007152 00011867	NEELEY, SHIRLEY ANN	010	Personal Property Personal Property	480.45 31.88	00020048 00007709	PRUITT, CHRISTINA D PRUITT, KENNY D
00020107 00019042	NEELY, DESTINY NELSON, CARRIE A	010	Personal Property Personal Property	362.38 166.23	00020083	PUMPHERY, MALACHI MARTESE
00019981 00018215	NELSON, CORTNEY NELSON, MATHEW K	010 011	Personal Property Personal Property	196.05 328.40	90011213 90011874	PURIFOY, CORDIA L. R.D. BUILDERS
00013234 00008979	NEWMAN, JAMES E NEWTON, CATINA	011 010	Personal Property Personal Property	129.74 173.61	00015643 00008500	RADY, JAMES WALTER RADY, MICHAEL W.
00019775	NEWTON, KENDRICK NEWTON, LOUIS D SR	010	Personal Property Personal Property	360.06 25.03	00010453	RAGLAND, JAMES & BAI BARA
00007014	NEWTON, LOUIS (JR)	121	Personal Property	249.23	00019317 00009371	RAGLAND, XAVIER J RAINEY, EVINIS OR JAN
00019061 00012764	NEWTON, MARK NEWTON, MELISSA	010	Personal Property Personal Property	71.93 480.76	00012782 00011981	RAMIREZ, GILBERTO RAMIREZ, JOSE L
00018886 00007521	NEWTON, NATASHA NEWTON, PEGGY	010	Personal Property Personal Property	313.82 214.19	00019788 00018421	RAMIREZ, JOSE M RAMIREZ, ROSA
00003317	NEWTON, ROBERT & PATRICIA	010	Personal Property	395.59	00018600	RAMOS, ADRIAN RAMOS, LISA
00014458 00017890	NEWTON, STACY NEWTON, WENDY	010 121	Personal Property Personal Property	347.63 19.11	90011474	RANDAL WARREN CORI
00015316 00019754	NEWTON, ZACHARY NEWTON, ZERONICA L	010 010	Personal Property Personal Property	280.61 110.58	00016365 00018142	RANDLE, EBONY RAPER, ZACKERY JOSE
00019667 00016665	NORRELL, RICHARD NORRIS, NICHOLAS &	120 011	Personal Property Personal Property	29.31 111.21	00019530 00017226	RASH, LEOPOLD RATTERREE, JASON & F
90011578	MELANIÉ NUCO2 SUPPLY LLC	010	Business Personal	33.73	00000795 00019197	RAULS, CECIL A. REAP, AUSTIN B
00019410 00017293	OELSEN, BRANDON T OGBURN, CASANDRA R	121 010	Personal Property Personal Property	112.89 294.46	00011756 00020009	REAP, MONA A REAVES, JESSICA
00017799 00019149	OGBURN, CHRISTOPHER OLDHAM, JACKSON H	010 121	Personal Property Personal Property	77.69 406.56	00020085 00012082	REDDICK, NICOLE & BIL REDDIN, KEVIN & LESLE
00009993	OLIVER, BEVERLY OLIVER, JALEXIA	010	Personal Property Personal Property	213.88	00020086	REED, STEPHON OR RII GELL, KE'AUN
00017730	OLIVER, VALERIE	121	Personal Property	83.22	00017454 00018873	REEP, JULI ANNE REEP, JUSTIN D & JOSIE
00009567	OLLISON, CAROLYN ORTIZ, CLARE	121	Personal Property Personal Property	319.65 450.06	00003165 00004059	REEP, MARY SUE REEVES, DIANE
00019182 00018317	ORTIZ, KAWANTA & DANIEL OTIS, TAMERA D	011	Personal Property Personal Property	108.13 75.97	00008282	REEVES, VALLARIE & NI
90011955	OTIS, TIA D OUR PLACE CAFE	010	Personal Property Business Personal	102.29 37.74	00018042	REXROAT, DON REYES, CAROLYN
00018955 00004945	OUTLAW, BARBARA OUTLAW, DAVID MERL	121 121	Personal Property Personal Property	1,040.36 387.81	00016230 00016483	REYES, SOILA REYNOLDS, RANDY ET
00020044 00003294	OUTLAW, ERICA OUTLAW, MARY	011 011	Personal Property Personal Property	267.42 56.06	00018438 00010199	REYNOLDS, TERRY L RHODES, DEBRA
00013865 00012289	OUTLAW, SIDNEY KEITH OUTLAW, STEVEN	121 121	Personal Property Personal Property	587.13 650.55	00010146	RHODES, TERRANCE & WANDA
00020069	OUTLAW, VICTORIA OUTLAW, WILL	010	Personal Property Personal Property	21.43	00007334 00016431	RICE, BEVERLY A. RICE, RONNIE C
00018381	OUTLAW, ZACH	140	Personal Property	163.68	00013505 00016261	RICE, WANDA K RICHARDSON, ADRIENN
00004323 00018413	OWENS, CARLTON OWENS, DANNY AND MELINDA	010	Personal Property Personal Property	148.40 86.86	00015849 00015422	RICHARDSON, WENDY RIDGELL, VALERIE R
00019639	OWENS, DESTINI	010	Personal Property	241.87	00019670 00014535	RILEY, DENNIS RIMMER, DEDRICK
00001576 00016713	OWENS, FAYE OWENS, GARRICK	010	Personal Property Personal Property	74.61 105.67	00012965 00020174	RIVERA, FILBERTO & LU RIVERA. MARIANA
00014432 00014705	OWENS, KENEETRA R OWENS, LEONARD	010	Personal Property Personal Property	161.32 386.98	90011953	ROB REEP STUIDO LLC
00017665 00003169	OWENS, SAVANNA OZMENT, BRENDA	010 121	Personal Property Personal Property	130.57 130.25	00020058	ROBERSON, AYANNA M ROBERSON, CHAKITHA
00018418 00011068	PACHECO, ALICIA PACHECO, NORA	010 010	Personal Property Personal Property	299.67 331.95	00010113 00016411	ROBERSON, TERENCE ROBERTS, MARCUS
00009203	PACHECO, SAMUEL OR JUANA	010	Personal Property	827.87	00016139 00019682	ROBINSON, JEFFREY ROBINSON, KELVIN
00019591 00014524	PACK, DESIREE PAHUAMBA, MARIA E	011 010	Personal Property Personal Property	31.99 121.65	00006692	ROBINSON, RODERICK GENNIE
00014691 00013459	PALMER, KANESHA PARKER, VERONICA L	010 011	Personal Property Personal Property	91.52 168.60	00020000	ROCHELL, KERRI ROCHELL, KIMBERLY RI
00017064 00014382	PARKS, DALE & CRYSTAL PARROTT, BEVERLY	120	Personal Property Personal Property	567.46 67.82	00015458	MILLER ROCHELL, LATASHA
00013654	PARTMAN, MARIO C PATTON, BOBBY & AMBER	010	Personal Property	168.74	00012286 00014415	ROCHELL, PATRICK ROCHELL, RONALD
00013456	PATTON, CHARLES L	010	Personal Property Personal Property	474.06 83.54	00012184	ROCHELL, RONNIE JR RODRIGUEZ, ALBERTO
00019452 00016371	PATTON, GINA PATTON, HERMAN	010	Personal Property Personal Property	112.43 248.52	00019883 00016105	RODRIGUEZ, FRANCISC RODRIGUEZ, HERIBERT
00013940 00017009	PATTON, LAPORSHA T PATTON, ROBERT	010 010	Personal Property Personal Property	453.09 285.60	00019540 00014605	RODRIGUEZ, HUGO RODRIGUEZ, MARCELIN
00014527 00018298	PATTON, SHANITA PAUL, OCEAN C	010 010	Personal Property Personal Property	215.42 58.32	00017847	VALDEZ RODRIGUEZ, PAMELA A
00015823 00019805	PEACOCK, TABATHIA PEARSON, LINDSEY	011 010	Personal Property Personal Property	109.25 216.35	00020035 00011742	RODRIQUEZ, MARIA ROGERS, CHAD T
90011916 00016825	PEEK'S BAIT SHOP PENA, JULISSA	010	Business Personal Personal Property	132.11 175.46	00017774	ROJO, MAYRA ROMERO, DANIEL R OF
00018921	PENISTER, PENOLIA	010	Personal Property	23.57	00014117	KARLA HERRE ROMERO, FRANCISCO
00015873 00018300	PENNINGTON, BETHANY PENNINGTON, CHRISTOPHER A & MART	010 121	Personal Property Personal Property	229.26 482.99	00016667	ROMERO, MACIAS, MAF
00018775	PENNINGTON, DOUGLAS E	010	Personal Property	34.41	00018191	ROQUE, FROYLAN OR CATHEY
00017796	PENNINGTON, JASON & JENNIFER PENNINGTON, JASON OR	121	Personal Property Personal Property	937.62	00017818 00018288	ROQUE, RANDY ROQUE, RUDY
00019471	BRENDA LEE PEPPER, MADISON	121	Personal Property	362.27	00018288	ROQUE, SALVADOR & RHONDA
00019635 00013947	PEREZ ORTA, ESTEBAN PEREZ, JIMENEZ, SAUL	010	Personal Property Personal Property	81.07 164.68	00019921 00016933	ROSALES BARRENO ,PE
00019339	PEREZ, JUAN JOSE	011	Personal Property	556.89	00006455	ROSS, GEORGE E.
00012607 00018249	PERMENTER, DAVID PERRY, RAMONA Y	010	Personal Property Personal Property	27.28 91.97	00018636	ROSS, MASON T ROSS, VERONICA
00019705 00018310	PETTY, KAREN PHILLIPS, ALEXANDRIA L	010	Personal Property Personal Property	147.48 149.40	00008066 00009477	ROUSE, SHERRY ROWELL, STEWART & K
00014762	PHILLIPS, DORISTEEN & SQUINON	010	Personal Property	85.99	00018776 00019838	RUBALCAVA, MARIA RUIZ, FREDI MORALES
00019812 00020040	PHILLIPS, KELVIN D PHILLIPS, KENNETH	010 011	Personal Property Personal Property	86.30 34.78	00006175 00017240	RUSSELL, ANGLEA RUSSELL, CIEARA
00016813 00019617	PHILLIPS, LATOYA R PHILLIPS, YUNIQUE	010 011	Personal Property Personal Property	350.95 33.38	00009351	RUSSELL, KIMBERLY
00019984	PICKARD, WILLIAM PIEPER, MELANIE	010	Personal Property Personal Property	40.81	00019049	RUSSELL, KIMBERLY D RUSSELL, LAKOYIA J
00015144	PIEPER, VICTORIA PIERCE, LAUREN	010	Personal Property Personal Property	215.37 586.84	00018559	RUSSELL, LATONI C RUSSELL, TONY
00019785	PIGRAM, DEONTA L	010	Personal Property	11.58	00018835 00020017	RYAN, CHASITEY M SALAZAR, ISAIAS
00020075	PILLSTROM, REBECCA A OR	121	Personal Property	229.63	00018340	SALINAS, ISMAEL

			Pa	ge 11B
Parcel	Owner	Sch. Dist.	Description	Amount
00019473	PIPER, KAMI	120	Personal Property	205.85
00015063 00015159	PIPER, LAKENDAL PLUMB, WILLIAM S	121 010	Personal Property Personal Property	26.61 379.00
00008089	PONCE, ADRIAN PONDER, CAROLYN Y	121 140	Personal Property Personal Property	91.61 50.94
00013757	POOLE, BEN & JOANNA	120	Personal Property	240.94
00016019 00015376	POOLE, RICHOLAS	010	Personal Property Personal Property	291.06 246.05
00008129 00020154	POOLE, TAMMY POOLE, TYLER	010 120	Personal Property Personal Property	310.68 26.65
00016975 00020171	POPE, SAMUEL PORTER, MICHELIN S	121 010	Personal Property Personal Property	115.97 85.68
00016011 00010791	POWELL, LATOYA POWELL, MARY ANN	010 010	Personal Property Personal Property	68.77 39.15
00014631	POWELL, MEGAN POWERS, KRISTINA	010	Personal Property Personal Property	263.03 52.31
00017433	PRATHER, GENEVA	010	Personal Property	303.05
90011982 00015734	PRECISION MOBILEHOME TRANSPORT S PRESTON, CHERICE	121	Business Personal Personal Property	228.01 255.95
00019777	PRICE, CRYSTAL	010	Personal Property	49.28
00019120	PRINE, RYAN A PRUITT, CHRISTINA D	010	Personal Property Personal Property	93.57 54.02
00007709	PRUITT, KENNY D PUMPHERY, MALACHI	121 121	Personal Property Personal Property	322.02 90.21
00011213	PURIFOY, CORDIA L.	010	Personal Property	89.57
90011874 00015643	R.D. BUILDERS RADY, JAMES WALTER	011	Business Personal Personal Property	5.10 1,298.26
00008500 00010453	RADY, MICHAEL W. RAGLAND, JAMES & BAR-	010 010	Personal Property Personal Property	40.80 315.11
00019317	BARA RAGLAND, XAVIER J	010	Personal Property	179.83
00009371 00012782	RAINEY, EVINIS OR JANICE RAMIREZ, GILBERTO	011 120	Personal Property Personal Property	161.60 136.10
00011981 00019788	RAMIREZ, JOSE L RAMIREZ, JOSE M	010 010	Personal Property Personal Property	25.15 146.55
00018421 00018600	RAMIREZ, ROSA RAMOS, ADRIAN	010	Personal Property Personal Property	366.70 662.15
00015644	RAMOS, LISA	121	Personal Property	38.14
90011474 00016365	RANDAL WARREN CORP. RANDLE, EBONY	010	Business Personal Personal Property	297.83 36.80
00018142 00019530	RAPER, ZACKERY JOSEPH RASH, LEOPOLD	010 121	Personal Property Personal Property	98.90 33.39
00017226 00000795	RATTERREE, JASON & KAYLA RAULS, CECILA.	121 011	Personal Property Personal Property	1,154.58 447.99
00019197	REAP, AUSTIN B	010	Personal Property Personal Property	248.94
00011756	REAP, MONA A REAVES, JESSICA	010	Personal Property	89.07 57.71
00020085 00012082	REDDICK, NICOLE & BILLY JR REDDIN, KEVIN & LESLEY	010	Personal Property Personal Property	60.16 31.70
00020086	REED, STEPHON OR RID- GELL, KE'AUN	011	Personal Property	211.72
00017454 00018873	REEP, JULI ANNE REEP, JUSTIN D & JOSIE L	011 121	Personal Property Personal Property	187.08 482.99
00003165 00004059	REEP, MARY SUE REEVES, DIANE	010 010	Personal Property Personal Property	87.84 151.48
00008282	REEVES, VALLARIE & NICKEY REXROAT, DON	011	Personal Property Personal Property	377.16 117.08
00016708	REYES, CAROLYN	120	Personal Property	57.09
00016230 00016483	REYES, SOILA REYNOLDS, RANDY ET UX	120 011	Personal Property Personal Property	132.80 1,215.61
00018438	REYNOLDS, TERRY L RHODES, DEBRA	121 010	Personal Property Personal Property	126.61 426.03
00010146	RHODES, TERRANCE & WANDA	011	Personal Property	286.51
00007334 00016431	RICE, BEVERLY A. RICE, RONNIE C	010 121	Personal Property Personal Property	33.11 175.04
00013505 00016261	RICE, WANDA K RICHARDSON, ADRIENNE	010 010	Personal Property Personal Property	157.52 146.55
00015849 00015422	RICHARDSON, WENDY RIDGELL, VALERIE R	010	Personal Property Personal Property	181.92 39.26
00019670	RILEY, DENNIS	010	Personal Property	170.84
00014535 00012965	RIMMER, DEDRICK RIVERA, FILBERTO & LUISA	010	Personal Property Personal Property	4,184.61
90011953	RIVERA, MARIANA ROB REEP STUIDO LLC	010	Personal Property Business Personal	177.30 116.73
00020058 00009614	ROBERSON, AYANNA M ROBERSON, CHAKITHA	010	Personal Property Personal Property	125.04 519.19
00010113	ROBERSON, TERENCE ROBERTS, MARCUS	140 011	Personal Property Personal Property	165.30 156.21
00016139	ROBINSON, JEFFREY ROBINSON, KELVIN	121	Personal Property Personal Property	166.93 24.81
00019002	ROBINSON, RODERICK & GENNIE	010	Personal Property	281.30
00020000	ROCHELL, KERRI ROCHELL, KIMBERLY ROSE	010	Personal Property	26.97 918.26
00012148	MILLER ROCHELL, LATASHA	010	Personal Property	411.88
00012286	ROCHELL, PATRICK	010	Personal Property	749.16
00014415 00012184	ROCHELL, RONALD ROCHELL, RONNIE JR	010	Personal Property Personal Property	142.94 63.55
00020080 00019883	RODRIGUEZ, ALBERTO RODRIGUEZ, FRANCISCO J	010 121	Personal Property Personal Property	29.12 50.29
00016105 00019540	RODRIGUEZ, HERIBERTO JR RODRIGUEZ, HUGO	120 011	Personal Property Personal Property	272.92 183.66
00014605	RODRIGUEZ, MARCELINA VALDEZ	120	Personal Property	126.89
00017847 00020035	RODRIGUEZ, PAMELA ANNAID RODRIQUEZ, MARIA	010 010	Personal Property	184.06 84.09
00011742 00017774	ROGERS, CHAD T ROJO, MAYRA	010 010	Personal Property Personal Property	74.00 397.75
00014117	ROMERO, DANIEL R OR KARLA HERRE	011	Personal Property	398.72
00006850 00016667	ROMERO, FRANCISCO ROMERO, MACIAS, MARIA S	010 010	Personal Property Personal Property	648.94 47.27
00018007	ROQUE, ERIC A ROQUE, FROYLAN OR	010	Personal Property Personal Property	772.06 370.69
00004830	CATHEY ROQUE, RANDY	010	Personal Property	200.37
00018288	ROQUE, RUDY ROQUE, SALVADOR &	010	Personal Property	563.77
00008608	ROQUE, SALVADOR & RHONDA ROSALES BARRENO .PEDRO	010	Personal Property Personal Property	475.84 28.63
00016933	ROSS, DEVONTE	011	Personal Property	211.16
00006455	ROSS, GEORGE E. ROSS, MASON T	011	Personal Property Personal Property	11.83 206.52
00008763 00008066	ROSS, VERONICA ROUSE, SHERRY	011 011	Personal Property Personal Property	79.01 144.52
00009477 00018776	ROWELL, STEWART & KELLY RUBALCAVA, MARIA	010 010	Personal Property Personal Property	776.77 83.84
00019838	RUIZ, FREDI MORALES RUSSELL, ANGLEA	010	Personal Property Personal Property	35.08 457.46
00017240	RUSSELL, CIEARA	010	Personal Property	38.78
00009351	RUSSELL, KIMBERLY RUSSELL, KIMBERLY D	120 011	Personal Property Personal Property	100.34 85.74
00018998 00018559	RUSSELL, LAKOYIA J RUSSELL, LATONI C	120 010	Personal Property Personal Property	32.02 180.38
00012983 00018835	RUSSELL, TONY RYAN, CHASITEY M	120 011	Personal Property Personal Property	26.65 14.63
00020017 00018340	SALAZAR, ISAIAS SALINAS, ISMAEL	010	Personal Property Personal Property	82.07 316.89
	, .,			. 0.000

The Eagle Democrat

Page '	12B				W	ednesday, Nov	em	ber 22, 202	23
Parcel	Owner	Sch. Dist.	Description	Amount	Parcel	Owner	Sch. Dist.	Description	Amount
00017141	SAN NICOLAS, RICQUITA	010	Personal Property	50.64	00006238	STRONG, THELMA	010	Personal Property	119.20
00017585	SANCHEZ, LEONOR A	010	Personal Property	202.89	00011458	STUARD, KENNY R	121	Personal Property	2,623.64
00019106	SANCHEZ, NAHUM SANCHEZ, NOEMI M	010 120	Personal Property Personal Property	418.23 515.49	00017249	STUARD, RICKY STUDDARD, AUDREY ANN	010	Personal Property Personal Property	70.57 72.79
00019601	SANCHEZ, SAUL RODRIGUEZ	010	Personal Property	413.73	00014730	SULLIVAN, DIANA	121	Personal Property	293.46
00020177	SANDERS CHRISTINA & ANDREW	010	Personal Property	208.66	00019621	SULLIVAN, TAYLOR & ABIGAIL SUMMERVILLE, EBONY	121 010	Personal Property Personal Property	457.51 181.61
00019507	SANDERS, BRADLEY JASON & ASHLEY	011	Personal Property	135.56	00005565	SWAIN, ELSIE	011	Personal Property	170.56
00019914	SANSON, BRALEY	140	Personal Property	308.25	00018126 00016086	SWANIGAN, TAMMY R SWIFT, HAROLD	010	Personal Property Personal Property	148.40 29.00
00013508 00017752	SANTANA, ERNESTO B SANTANA, VICTOR	121 121	Personal Property Personal Property	54.60 186.79	00019375	TAINTOR, JODI	011	Personal Property	370.89
00018710	SAUNDERS, LEXY GRICE	121	Personal Property	149.45	00017788	TALLEY, DONNA TALLEY, DOUGLAS	121 010	Personal Property Personal Property	114.06 48.62
00019867	SAUNDERS, TRISTAN SAVAGE, CARRIE & JEFF A	011	Personal Property Personal Property	266.47 201.29	00019924	TAPIA, LAURA A	010	Personal Property	216.04
00015509	SAVAGE, CLINTON	010	Personal Property	608.34	00019336 00013354	TATE, CHRIS J TATE, TERENCE	010	Personal Property Personal Property	142.63 499.82
00003814	SAVAGE, FELTON SAVAGE, TERRY W & JUDY	121 011	Personal Property Personal Property	551.39 499.22	00013334	TATUM, CATRINA	121	Personal Property	182.60
00012034	SCOTT, ALEA	121	Personal Property	141.45	00018420	TATUM, KRISTOPHER L	010	Personal Property	118.66
00020007 00004467	SELLERS, COURTNEY	011	Personal Property Personal Property	232.60 417.42	00008706 00013651	TATUM, LORENE TATUM, PHILLIP JR	121 140	Personal Property Personal Property	55.89 36.77
00004467	SHAW, ANITA SHAW, PATRICK	010	Personal Property	155.86	90010958	TAX CENTER OF AMERICA	010	Business Personal	10.36
00012847	SHEETS, CARLOS L	011	Personal Property	21.67	00011804 00015474	TAYLOR, BRIDGETTE N TAYLOR, JAMES W & SHIRLEY	011	Personal Property Personal Property	269.60 86.60
00014689	SHELTON, FRANCINE D SHELTON, TYQWANDA	010	Personal Property Personal Property	426.65 35.76	00006111	TAYLOR, JIMMY DON	121	Personal Property	155.72
00019227	SIMMONS, BILLY	120	Personal Property	125.96	00011475 00013969	TAYLOR, SHANNON TEMPLE, ASHLEY	010 121	Personal Property Personal Property	74.31 282.54
00017932 00017650	SIMMONS, DEREK SIMMONS, EVERLEE	011 120	Personal Property Personal Property	219.05	00013909	TEMPLE, BRYCE	010	Personal Property	47.27
00010312	SIMMONS, LAWRENCE	010	Personal Property	429.10	00002678	TEMPLE, CARROLL	121	Personal Property	363.44
00015448 00019487	SIMMONS, TERICA SINHA. REBECCA	010	Personal Property Personal Property	192.37 1,000.97	00018275 00012399	TENNER, KABRINA TENNER, MARCUS ANTONIO	010 011	Personal Property Personal Property	159.78 182.42
00019173	SINHA, REBECCA SINHA, SUHEL	010	Personal Property	83.23	90011924	TENTH DIST SUBSTANCE ABUSE PROGR	010	Business Personal	56.36
00015029	SIPES, CAROLYN	010	Personal Property	71.24	00020128	TERRY, JOANNE	010	Personal Property	162.55
00019918 00014616	SIZEMORE, WINSTON SLAUGHTER, DANIEL D	011	Personal Property Personal Property	45.36 253.55	00018512 00012034	THOMAS, ADAM THOMAS, AVIA	121 010	Personal Property Personal Property	101.97 139.49
00018864	SLAYTON, ALLEN M.	121	Personal Property	323.80	00012034	THOMAS, AVIVA D	010	Personal Property	130.88
00008370	SMILEY, LENELL SMITH, ALEXIS J	010	Personal Property Personal Property	121.96 89.99	00018563	THOMAS, BREANNA K	010	Personal Property	177.92
00018534	SMITH, BRET	010	Personal Property	101.98	00009227 00014227	THOMAS, CAROLYN M THOMAS, CHRIS & NICOLE	010 121	Personal Property Personal Property	146.25 1,059.10
00017056	SMITH, CARLEE SMITH, CHARLIE	121 011	Personal Property Personal Property	110.92 53.54	00015355	THOMAS, EDWIN J	010	Personal Property	841.70
00017416	SMITH, CHRISTOPHER	011	Personal Property	321.17	00019004 00012695	THOMAS, ISAIAH R THOMAS, JAMIE	010	Personal Property Personal Property	714.49 306.99
00019668 00018916	SMITH, CHRISTY SMITH, CINDY	010	Personal Property Personal Property	52.00 71.85	00017001	THOMAS, JAMIE L	011	Personal Property	540.38
00018910	SMITH, DAPORSHA L	010	Personal Property	280.61	00015401 00018487	THOMAS, JEFFERY G THOMAS, JEMMERIO S	010	Personal Property Personal Property	44.48 265.07
00009964	SMITH, DAVID LAVON & LAMONICA	010	Personal Property	367.31	00013786	THOMAS, JOSEPH LAMONT III	010	Personal Property	171.46
00017067	SMITH, DILLON	010	Personal Property	89.68	00017050 00018667	THOMAS, JUSTIN K THOMAS, KEUNNA C	121 010	Personal Property Personal Property	148.16 334.41
00019747	SMITH, DON R SMITH, JAMES & JENNIFER	010	Personal Property Personal Property	18.35 321.19	00018687	THOMAS, KIMBERLY JEAN	011	Personal Property	60.53
00017845	SMITH, JAMES ALLEN	010	Personal Property	7.90	00016401	THOMAS, LAKRYSTAL	010	Personal Property	68.23
00017586 00018863	SMITH, JAMES K	121 010	Personal Property	286.74	00011209 00010559	THOMAS, LASHUNDA THOMAS, LAWRENCE JR.	010	Personal Property Personal Property	138.26 403.28
00018803	SMITH, JAMMIE L SMITH, JASON	010	Personal Property Personal Property	406.04 53.71	00015691	THOMAS, LAWRENCE L	010	Personal Property	26.59
00014790	SMITH, JEFFREY TYRONE	120	Personal Property	136.30	00011832 00007526	THOMAS, LISA THOMAS, MARK	120 010	Personal Property Personal Property	26.35 1,144.23
00019892 00018024	SMITH, JIMMY C SMITH, JOSH T & LODIE	011	Personal Property Personal Property	364.56 293.01	00002414	THOMAS, ROY LEE	010	Personal Property	275.99
00015181	SMITH, KENDRICK V	010	Personal Property	149.02	00004624 00011196	THOMAS, SANDRA & JAMES E THOMAS, STEPHANIE T	010	Personal Property Personal Property	315.11 43.25
00004774	SMITH, LEE & JOYCE SMITH, LEE N	010 120	Personal Property Personal Property	120.74 508.61	00011410	THOMAS, YULONDA	010	Personal Property	78.31
00019055	SMITH, PATRICK K	011	Personal Property	112.33	00018957 00010180	THOMPSON, BRITTNEY K THOMPSON, DAFFINEY	010	Personal Property Personal Property	87.84 132.80
00012444	SMITH, RYAN SMITH, SASH & TYRELL	121 010	Personal Property Personal Property	578.45 429.41		JORDAN		, ,	
00015259	SMITH, SHAMEHKA	010	Personal Property	47.27	00015230 00019150	THOMPSON, DONNA C THOMPSON, GERALD JR	010	Personal Property Personal Property	21.06 338.10
00018254 00018656	SMITH, SHAVANNE SMITH, SOPHIA	010	Personal Property Personal Property	191.14 721.80	00010778	THOMPSON, GERALD L.	010	Personal Property	620.64
00010030	SMITH, SOPHIA	010	Personal Property	41.11	00000671	THOMPSON, GROVER THOMPSON, JAMES L.	010	Personal Property Personal Property	21.55 116.42
00018384	SMITH, STACEY L	010	Personal Property	36.49	00017531	THOMPSON, MARCUS	010	Personal Property	28.50
00020027	SMITH, STEPHANIE KAYE SMITH, TAMIKO Y & PATRICK	010	Personal Property Personal Property	169.00 392.21	00006245 00008852	THOMPSON, MICHAEL D. THOMPSON, SHIRLEY (FREE)	010	Personal Property Personal Property	50.33 71.24
00016133	SMITH, TARA T	010	Personal Property	164.40	0000032	THORNTON, KEVIN L & TONYA	121	Personal Property	390.04
00017204 00020132	SMITH, THOMAS ANTHONY SMITH, TOBIE R	011	Personal Property Personal Property	529.74 29.72	00011567 00001407	THORPE, DAVID D THRELKELD, CLINTON	121	Personal Property	100.85 123.02
00017515	SMITH, TYSHINA	010	Personal Property	66.62	00001407	THRELKELD, CLINTON THROWER, ALETHA	010	Personal Property Personal Property	123.02
00014759 00019605	SMITH, VALERIE Y SMITH, VERA	010	Personal Property Personal Property	173.31 39.88	00017922	THROWER, LUTHER JR.	010	Personal Property	226.80
00012243	SMITH, WILLIE JEAN	120	Personal Property	1,278.89	00020104 00009156	TIDWELL, KEYONTE TOLEFREE, EDWARD J.	010	Personal Property Personal Property	26.96 276.93
00020101 00018804	SORIA, JOSE GUADALUPE SPENCER, KYLE O	121 010	Personal Property Personal Property	52.70 84.46	00018779	TORRES, ABIGAIL C	010	Personal Property	402.05
00017898	SPENCER, TYLER	010	Personal Property	70.57	00013783 00019548	TORRES, BONFILIO TORRES, CRISTIAN	010	Personal Property Personal Property	87.22 330.67
90004640	SPINNING WHEEL ST FOOD MART	010	Business Personal	256.88	00014237	TORRES, ERIBERTO & MARIA	010	Personal Property	470.92
90011646 00017619	STALLING, CORA	010	Business Personal Personal Property	736.86	00014035 00010820	TORRES, FRANCISCO P TORRES, HECTOR & MARTHA	010 010	Personal Property Personal Property	495.21 1,184.64
00016305	STALLINGS, BRYANT	010	Personal Property	276.30	00010820	TORRES, RAMON	010	Personal Property	960.07
00010004	STALLINGS, JOHNNIE STALLINGS, PATRICK	010	Personal Property Personal Property	140.11 215.98	00015038	TORRES, ROBERTO	010	Personal Property	582.53 869.38
00019987	STANLEY, BRANDON	121	Personal Property	714.51	00015284	TORRES, SANDRA & FRAN- CISCO TURRU	010	Personal Property	869.38
00018967 00017261	STANLEY, CLAYTON STAP, JUDY SCOTT	120 010	Personal Property Personal Property	14.05 64.17	00019158 00013498	TRAMMELL, SHARI TROTTER, CARMEN	010	Personal Property Personal Property	563.66 219.12
00009508	STEPHENS, JACKIE	010	Personal Property	182.84	00006304	TROTTER, DAVID	121	Personal Property	139.48
00018004 00003512	STEPHNEY, JESSIE C STEPHNEY, SHARON	010 010	Personal Property Personal Property	89.68 254.78	00005216 00013307	TROTTER, KENNETH E TULLOS, HOLLY	010 011	Personal Property Personal Property	57.40 48.50
00003512	STEPPES, MARILYN	010	Personal Property Personal Property	63.50	00013307	TULLOS, HOLLY TULLOS, KRISTY	011	Personal Property	48.50 159.92
00010360	STEPPES, MARTHA	010	Personal Property	413.12	00020127	TURNER, BRIANNA	010	Personal Property	20.20
00018277 00011553	STEPPES, SHAKIRA STEPPS, LINDA FAYE	010	Personal Property Personal Property	258.16 16.20	00006849 00016948	TURNER, CHERYL TUTOR, RICHARD	121 011	Personal Property Personal Property	38.70 49.34
00007365	STEVENS, MAX S & SHANNON	010	Personal Property	220.43	00019455	ULVESTAD, CASSIDY L	121	Personal Property	175.32
00015992 00009959	STEWART, MELVIN STEWART, SHIRLENE	010	Personal Property Personal Property	250.79 398.97	00019630 00015925	URIBE, CRUZ VANCE, DEBBIE A	120 010	Personal Property Personal Property	607.99 27.27
00020161	STOVALL, SHAKERIA T	010	Personal Property	70.62	00019595	VARGAS, SIGIFREDO	010	Personal Property	22.90
00002736 00016069	STRANGE, TRACY STRICKLAND, TRANCE	011	Personal Property	39.19 53.03	00019139 00014292	VEGA, CECELIA VELAZQUEZ, VALENTIN, JOSE	010	Personal Property	389.51 592.67
00016069	STRICKLAND, TRANCE STRINGFELLOW, JEREMY	010	Personal Property Personal Property	629.11	00014292	VELIZ, RAY DIMOND	010	Personal Property Personal Property	592.67
00013101	STRONG, BEATRIX J	010	Personal Property	323.65	00018253	VIA, RONNIE OR LEAH	011	Personal Property	239.43
00012113 00012517	STRONG, CARLETHA STRONG, EDITH MAE	010	Personal Property Personal Property	177.61 53.34	00019298	VICENTE, SERGIO MARTINEZ VICKERS, BLAKE M	010	Personal Property Personal Property	22.24 44.58
00012646	STRONG, SHONTAY	010	Personal Property	580.06	00019834	VILLARREAL, OMAR	010	Personal Property	45.10
00015360	STRONG, TASIA	010	Personal Property	201.90	00019217	VINES, CODY	121	Personal Property	956.66

Parcel	Owner	Sch. Dist.	Description	Amoun
00019885	W.A KENDALL AND COMPANY,	010	Business Personal	18,225.0
00017953	WAGNON, JUSTIN OR SARAH	011	Personal Property	424.4
00018558	WALDRUP, JAMES D	010	Personal Property	181.4
00004143	WALKER, GEORGE A.	010	Personal Property	22.0
00006244	WALLACE, BRENDA	010	Personal Property	25.
00011355	WALLACE, JASON A WALLS, SHUNTORIA M	011	Personal Property Personal Property	378.5 63.8
90011885	WALLS, SHONTORIA W	010	Business Personal	479.
	VEHICLE			
00011208	WALTON, ANGELA	010	Personal Property	51.8
00011668	WALTON, CURTIS D	010	Personal Property	164.4
00002875 00018554	WALTON, HENRY JR & BESSIE WALTON, JANASHA T	010	Personal Property Personal Property	136.° 48.6
00015526	WARD, BRANDON JAMES	010	Personal Property	584.0
00012524	WARD, TONY & FELICIA	010	Personal Property	212.
00012119	WARE, BARBARA	121	Personal Property	185.9
00015718	WARE, LATUNDRA	121	Personal Property	74.:
00016286	WARE, YAMIKA	010	Personal Property	61.
90012009	WAREHOUSE B	010	Business Personal	150.
00016214	WARREN, SAMMI JO WATKINS, CHRIS & KANDY	010 121	Personal Property Personal Property	38.0 812.1
00017929	WATSON, CATHY	010	Personal Property	88.
00014798	WATSON, DAVID & SHERRY	010	Personal Property	29.
00018568	WATSON, GAIGE J	010	Personal Property	509.9
00018041	WATSON, LARRY	010	Personal Property	271.
00019972	WATSON, OTHA	120	Personal Property	112.6
00013642	WATSON, TIM L	010	Personal Property	168.0
00017253	WATSON, TREMAINE	010	Personal Property	74.9
00019546	WEAVER, CONNER	010	Personal Property	26.
00015124	WEAVER, KERRY WAYNE WEBB, DONALD RAY	011	Personal Property Personal Property	1,162.9 42.0
00012422	WEBB, DONALD RAY	010	Personal Property Personal Property	436.
00010032	WEBB, PARIS	010	Personal Property	386.0
00016778	WEBB, TABITHA	010	Personal Property	177.4
00013162	WEBB, TERRENCE & AIRIECE	010	Personal Property	123.
00013121	WELLS, TORY	010	Personal Property	104.
00005062	WEST, EMMA	121	Personal Property	337.
00015479	WEST, NICHOLE ANNETTE	140	Personal Property	94.0
00019225	WEST, NIKITA K	010	Personal Property	26.9
00007174	WHEELER, CYNTHIA WHEELER, DEASHIA	010	Personal Property Personal Property	26.0 39.3
00010919	WHEELER, RONNIE &	010	Personal Property	56.0
	TAMARA	011	T orderial r reporty	00.
00017820	WHITE, APRIL	121	Personal Property	783.
00019784	WHITE, ARNOLD	010	Personal Property	38.
00008986	WHITE, ARTHUR	011	Personal Property Personal Property	367.9
00018843	WHITE, CHARLYNN M WHITE, D COLBY	121 011	Personal Property	141. ⁻ 757.
00013377	WHITE, DAVID C.	011	Personal Property	38.9
00017014	WHITE, JERNESHIA & CALEB	010	Personal Property	307.
00016624	WHITE, JUSTIN	121	Personal Property	170.0
00015641	WHITE, LAKESHIA C	011	Personal Property	97.
00010246	WHITE, MICHAEL L.	121	Personal Property	57.
00016541	WHITE, SHIRLEY	121	Personal Property	45.
00011794 00017468	WHITE, WILLIAM & CHRISTY WHITLOCK, BOBBY	121 011	Personal Property	1,499.
00017468	WIGGINS, JASON D	121	Personal Property Personal Property	357.5 73.
00012240	WIGGINS, SHANE AND	010	Personal Property	778.8
	LINDSEY		. ,	
00007583	WILEY, MARY JO	010	Personal Property	200.0
00008603 00013889	WILKERSON, JASON & KIM	010	Personal Property	508.
00013009	WILLIAMS, BRIAN (BRUISER) WILLIAMS, CAROLYN	010 120	Personal Property Personal Property	344.3
00014933	WILLIAMS, CHAD	011	Personal Property	368.2
00004490	WILLIAMS, CHARLIE L.	010	Personal Property	274.
00009329	WILLIAMS, CYNTHIA	010	Personal Property	63.
00015200	WILLIAMS, JOSH & KATIE	011	Personal Property	409.
00019727	WILLIAMS, KEITH ANDRE	010	Personal Property	341.
00019353	WILLIAMS, KRISTY	121	Personal Property	327.
00017810	WILLIAMS, NAKEIDRA	120	Personal Property	271.
00006517	WILLIAMS, NEIL E	121	Personal Property	665.0
00008326 00013378	WILLIAMS, PATRICIA WILLIAMS, RACHEL	010	Personal Property Personal Property	119.3 378.0
00013376	WILLIAMS, SEDRIE	010	Personal Property	60.4
00017342	WILSON, JASON & MELISSA	121	Personal Property	466.
00015084	WITHERS, JENNIFER A	010	Personal Property	54.3
00015739	WOLFE, BRANDY	010	Personal Property	437.
00016067	WOOD, BENJAMIN	121	Personal Property	257.9
00016789	WOOD, JACOB & CYNTHIA	121	Personal Property	267.
00014638 00016326	WOOD, JONATHON W WOODARD, LAQUENTIN J	011	Personal Property	603.0
00016326	WOODARD, LAQUENTIN J	010	Personal Property Personal Property	1,049.8
00015526	WOODARD, MATT & HATLE WOODARD, RUSSELL OR	121	Personal Property	323.8
	DEBBIE		' '	
00019189	WOODARD, TYRONE	011	Personal Property	212.
00019881	WORD, DESIREE	121	Personal Property	47.3
00010317 00018902	WRIGHT, JOYCE WRIGHT, UWANDA D	010	Personal Property Personal Property	216.0 416.2
00010902	WYMAN, MICHAEL	010	Personal Property	182.4
00010230	XHARICATA, CRISTOBAL	010	Personal Property	27.3
00019356	XHARICATA, JOSE R	010	Personal Property	344.
00013424	XHARICATA, VICTOR, TAPIA	010	Personal Property	40.
00017403	YARBROUGH, VANESSA	011	Personal Property	458.0
00017835	YEPES, CARLOS I	011	Personal Property	181.
00018849	YEPES, SERGIO GIOVANNI	011	Personal Property	708.
00012361	YEPEZ, CARLOS	010	Personal Property	795.
00013519	YEPEZ, RAUL	010	Personal Property	30.
00014676 00015731	YORK, AMANDA YORK, EBONY M	010	Personal Property Personal Property	182.8 128.
00015731	YORK, KARMALISA	010	Personal Property	406.0
00010338	YORK, SHAQUONDA	010	Personal Property	143.3
00019792	YOUNG, KATEBRA	010	Personal Property	162.
	VOLING CANITINIA	010	Personal Property	39.
00017802	YOUNG, SANTINA			
	ZACAULA, FACUNDO ZENDEJAS, ERMA	010	Personal Property Personal Property	23.5 74.0

STATE OF ARKANSAS

COUNTY OF BRADLEY
I, Herschel Tillman, Collector of Revenue within and for Bradley County in the State of Arkansas, do hereby certify that the Personal Tax Books of Bradley County reflect the foregoing list of Personal Property to be delinquent for nonpayment of taxes for the year 2022.

Witness my hand this 22nd day of November, 2023. Collector for Bradley County, Arkansas /s/Herschel Tillman

Publication cost of \$2,003.09 is paid by the Bradley County Tax Collectors Office.

Publisher's Note: The actual cost of publication is not paid for by the County but is paid for by the delinquent tax payers in the form of an additional charge added by the collector when the delinquent taxes are paid. Arkansas Code (26-36-203) in part: (c)(1) The newspaper publishing this list shall receive as publication cost the sum of one dollar and twenty-five cents (\$1.25) per name, per insertion, which sum, together with fifty cents (.50) per name for the county collector preparing and furnishing the list, shall be charged to the delinquent taxpayer and shall be paid by the county collector from any moneys in the county collector's possession derived from payment of personal property taxes.